# CITY OF GONZALES, TEXAS CITY COUNCIL MEETING GONZALES MUNICIPAL BUILDING 820 ST. JOSEPH STREET

### VIA TELEPHONE CONFERENCE

## LIMITED IN PERSON ATTENDANCE AVAILABLE AGENDA –NOVEMBER 12, 2020 6:00 P.M.

**AMENDED** 

NOTICE is hereby given that, pursuant to Section 551.045 of the Texas Government Code and the March 16, 2020 order by the Governor of the State of Texas, the City Council will hold its regular meeting on Thursday, November 12, 2020 at 6:00 p.m., via teleconference in accordance with Governor Abbott's order.

This meeting notice, agenda and agenda packet are posted online at <a href="www.gonzales.texas.gov">www.gonzales.texas.gov</a>.

In accordance with Governor Abbott's Executive Order 29 issued on July 2, 2020 every person attending the meeting shall wear a face covering over the nose and mouth unless the person is under 10 years of age or has a medical condition or disability that prevents wearing a face covering.

On March 16, 2020, Governor Abbott suspended several provisions of the Texas Open Meetings Act for the duration of his statewide declaration of disaster, including the new requirement (added by H.B. 2840 last legislative session) that the public has a right to speak on agenda items. This DOES NOT apply to statutorily-mandated public hearings, such as zoning and similar hearings. The Governor has since clarified his intent and stated that citizens should be allowed to offer comments by other means.

In person attendance by the public will be limited to 14 which is 50% capacity of the room less Council Members and required staff and should by separated by at least six (6) feet from other groups attending the meeting together. A temporary suspension of certain provisions of the Open Meetings Act to allow telephone or videoconference public meetings has been granted by Governor Greg Abbott. These actions are being taken to mitigate the spread of COVID-19 by avoiding meetings that bring people into a group setting and in accordance with Section 418.016 of the Texas Government Code.

Citizens wishing to offer comments on the posted agenda items may email their comments at least two hours prior to the start of the meeting and the comments will be read into the record during the time allocated for citizen comments. Emails may be sent to <a href="mailto:citysecretary@gonzales.texas.gov">citysecretary@gonzales.texas.gov</a> and must include the name of the citizen

The public toll-free dial in number to participate in the telephone conference is hosted through FreeConferenceCall.com.

Toll-free call in number: **1-844-854-2222** When asked for an access code enter **348787**#

It is not necessary to announce yourself when you join the teleconference.

A recording of the telephone conference will be made, and will be available to the public in accordance with the Open Meetings Act upon written request.

### CALL TO ORDER, INVOCATION, AND PLEDGES OF ALLEGIANCE

### CITY EVENTS AND ANNOUNCEMENTS

- Announcements of upcoming City Events
- Announcements and recognitions by the City Manager
- Announcements and recognitions by the Mayor
- Recognition of actions by City employees
- Recognition of actions by community volunteers

### **HEARING OF RESIDENTS**

This time is set aside for any person who wishes to address the City Council. Each person should fill out the speaker's register prior to the meeting. Presentations should be limited to no more than 3 minutes. Individuals not able to attend due to space limitations may email the City Secretary at least two (2) hours prior to the meeting.

### **PRESENTATION**

1.1 Receive an Annual Update from Victoria College

### **CONSENT AGENDA ITEMS**

The Consent Agenda is considered self-explanatory and will be enacted by the Council with one motion. There will be no separate discussion of these items unless they are removed from the Consent Agenda upon the request of the Mayor or a Councilmember.

- 2.1 **Minutes** Approval of the minutes for the following meetings:
  - a. October 8, 2020 Regular Meeting
  - b. October 16, 2020 Special Meeting
- 2.2 Discuss, Consider & Possible Action on **Resolution #2020- 109** Approving the Purchase of a 2020 Genie GTH-844 Extended Reach Forklift.
- 2.3 Discuss, Consider & Possible Action on **Resolution #2020-110** Approving the 2020 Final Tax Roll for the City of Gonzales.
- 2.4 Discuss, Consider & Possible Action on **Resolution #2020-111** Authorizing the Payment of Longevity Pay for Fiscal Year 2020-2021.
- 2.5 Discuss, Consider and Possible Action on **Resolution #2020-112** Authorizing the City Manager to execute an agreement with Gonzales County Restoration Association for the Pioneer Village Living History Center.
- 2.6 Discuss, Consider and Possible Action on **Resolution #2020-113** Authorizing the City Manager to execute an agreement with Preservation Gonzales regarding restricted use funds for the Gonzales County Jail Museum.

- 2.7 Discuss, Consider and Possible Action on **Resolution #2020-114** Authorizing the City Manager to execute an agreement with Gonzales Chapter Daughters of the Republic of Texas for the J.B. Wells House Museum.
- 2.8 Discuss, Consider & Possible Action on **Resolution** #2020-115 Approving Work Order #67 in the amount of \$100,000 with for Engineering, Surveying and Project Management of the 2021 Water and Wastewater Improvement Projects and Authorizing the City Manager to Execute a Contract.
- 2.9 Discuss, Consider & Possible Action Approving **Resolution #2020-116** Authorizing the City Manager to Execute a Professional Services Agreement with Tank Industry Consultants for Professional Services Associated with the Rehabilitation of Tank No. 1 in an Amount Not to Exceed \$135,000.
- 2.10 Discuss, Consider & Possible Action on **Resolution #2020-117** Authorizing the Use of Downtown Square including the Parking Lot, and Designated Street Closures for the additional day of Friday, December 4<sup>th</sup>, for the Annual Winterfest Celebration.
- 2.11 Discuss, Consider & Possible Action on **Resolution #2020-118** Declaring Certain City Property Surplus and Authorizing the Sale, Donation or Destruction of Said Property in the manner most advantageous to the City of Gonzales.

### **PUBLIC HEARING**

3.1 Conduct a public hearing and consider a recommendation to the City Council regarding **Ordinance** #2020-23 approving a request to rezone a tract of land from R-1 Residential to R-2 Residential.

Note: Individuals will be able to speak during the public hearing via teleconference. Please email citysecretary@gonzales.texas.gov to participate.

**PROPERTY OWNER:** Verle and Mary Williams

**LEGAL DESCRIPTION:** Lot 2, Henry C. Schmidt, III Subdivision

**PARCEL:** 28627

### RESOLUTIONS, ORDINANCES AND COUNCIL ACTION

- 4.1 Discuss, Consider & Possible Action on **Resolution #2020-119** Approving the 2021 Insurance Provider for Health, Dental, Vision and Life.
- 4.2 Discuss, Consider & Possible Action on **Resolution #2020-120** Authorizing Gonzales Main Street, Inc. to add dedicated benches to Texas Hero Square and benches throughout the downtown.
- 4.3 Discuss, Consider & Possible Action on **Resolution #2020-121** Approving the Recommendation of the Gonzales Convention & Visitor Bureau to Approve Funding for the Design, Fabrication, and Installation of Eight Interpretive Panels, Under the Advisement of Preservation Gonzales, Inc., on the Historic Downtown Square, Not to Exceed the Amount of \$8,610.00.

- 4.4 Discuss, Consider & Possible Action on **Resolution #2020-122** Approving to Contract out Sweep Across Texas to Sweep all City Streets and Consider Frequency Options of Street Sweeping.
- 4.5 Discuss, Consider & Possible Action on **Resolution #2020-123** Approving an Airport Courtesy Car Use Policy and Authorizing the Use of a City Owned Vehicle as a Courtesy Car.
- 4.6 Discuss, Consider & Possible Action Approving **Resolution #2020-124** Authorizing Appointments to the Main Street Advisory Board.
- 4.7 Discuss, Consider & Possible Action on **Resolution #2020-125** Approving Annex K Public Works and Engineering and Annex P Hazard Mitigation for the Gonzales Independent School District Hazard Mitigation Plan.
- 4.8 Discuss, Consider & Possible Action Approving **Ordinance** #2020-24 Closing and Abandoning to the abutting property owner, Marilyn Schmidt Portions of an unopened city street (Center Street) generally located east of Moore Street Approximately 150 feet North of St. Lawrence and Authorizing the City Manager to Execute the Real Property Contract.
- 4.9 Discuss, Consider & Possible Action Approving **Resolution #2020-126** Authorizing an Expenditure by the Gonzales Economic Development Corporation in an Amount Not to Exceed \$45,000.00 for Roof Repairs and Improvement to the Lynn Theater.
- 4.10 Discuss, Consider & Possible Action Approving **Resolution #2020-127** Authorizing an Appointment to the Gonzales Housing Authority.
- 4.11 Discuss, Consider & Possible Action on **Ordinance #2020-25** on Amendments to the City of Gonzales Code of Ordinances Article 9.500 Code of Ethics and Conduct for City Officials and Employees.
- 4.12 Discuss, Consider & Possible Action on Resolution #2020-127 Authorizing the City Manager to Negotiate Outside Counsel for Edison Electric Institute (EEI) Agreement.

### STAFF/BOARD REPORTS

- 5.1 Financial Report for the month of September 2020 and the quarter ending September 2020.
- 5.2 City Manager, Tim Patek will update the City Council on the following:
  - Update on District 1 Clean Up
  - Rate Study Update
  - Country Village/Harrell Addition Update
  - Update on Christmas Party

### **CLOSED SESSION**

6.1(a) Pursuant to Section 551.071 of the Texas Government Code, the City of Gonzales will consult in closed session with its attorney to receive legal advice regarding pending or contemplated litigation, a settlement offer, or matter in which the duty of the attorney to

the governmental body under the Texas Disciplinary Rules of Professional Conduct of the State Bar of Texas clearly conflicts with this chapter", to include the following matters:

- 1. In Re Estate of J. B. Wells litigation
- 2. Patricia Bennett and Gloria Knight v. City of Gonzales, Texas Cause No. 27,500
- (b) Pursuant to Section 551.086 of the Texas Government Code, to deliberate, vote or take final action on a competitive matter related to certain public power utilities
  - 1. Consider matters related to contracts for electric service

### **RETURN TO OPEN SESSION**

7.1 Discuss and Consider any Action Resulting from Closed Session as Necessary

### CITY COUNCIL REQUESTS AND ANNOUNCEMENTS

- Requests by Mayor and Councilmembers for items on a future City Council agenda
- Announcements by Mayor and Councilmembers
- City and community events attended and to be attended
- Continuing education events attended and to be attended

### **ADJOURN**

<u>EXECUTIVE SESSION</u>: The City Council reserves the right to discuss any of the above items in Executive Closed Session if they meet the qualifications in Sections 551.071, 551.072, 551.073, 551.074, 551.076, 551.087, of Chapter 551 of the Government Code of the State of Texas.

CERTIFIED as posted by 4:455:00 p.m. on November 9, 2020. I further certify that the following News Media were properly notified of the above stated meeting: Gonzales Inquirer.

Kristi Gilbert, Administrative Services Director/City Secretary

### **CITY OF GONZALES, TEXAS** CITY COUNCIL MEETING **MINUTES -OCTOBER 8, 2020**

The Regular Meeting of the City Council was held on October 8, 2020 at 6:00 p.m. via teleconference pursuant to Section 551.045 of the Texas Government Code and in accordance with the March 16, 2020 order by the Governor of the State of Texas.

The meeting notice, agenda and agenda packet were posted online at www.gonzales.texas.gov.

In accordance with Governor Abbott's Executive Order 29 issued on July 2, 2020 every person attending the meeting shall wear a face covering over the nose and mouth unless the person is under 10 years of age or has a medical condition or disability that prevents wearing a face covering.

On March 16, 2020, Governor Abbott suspended several provisions of the Texas Open Meetings Act for the duration of his statewide declaration of disaster, including the new requirement (added by H.B. 2840 last legislative session) that the public has a right to speak on agenda items. This DOES NOT apply to statutorily mandated public hearings, such as zoning and similar hearings. The Governor has since clarified his intent and stated that citizens should be allowed to offer comments by other means.

In person attendance by the public will be limited to 14 which is 50% capacity of the room less Council Members and required staff and should by separated by at least six (6) feet from other groups attending the meeting together. A temporary suspension of certain provisions of the Open Meetings Act to allow telephone or videoconference public meetings has been granted by Governor Greg Abbott. These actions are being taken to mitigate the spread of COVID-19 by avoiding meetings that bring people into a group setting and in accordance with Section 418.016 of the Texas Government Code.

Citizens wishing to offer comments on the posted agenda items may email their comments at least two hours prior to the start of the meeting and the comments will be read into the record the time allocated for citizen comments. Emails may be sent to citysecretary@gonzales.texas.gov and must include the name of the citizen.

### CALL TO ORDER, INVOCATION AND PLEDGE

Mayor Kacir called the meeting to order at 6:00 p.m. and a quorum was certified.

<b>Attendee Name</b>	Title	Status
Connie L. Kacir	Mayor	Present in person
Gary Schroeder	Council Member, District 1	Present in person
Tommy Schurig	Council Member, District 2	Present in person
Bobby O'Neal	Council Member, District 3	Present in person
Dan Blakemore	Mayor Pro Tem/Council Member, District 4	Present in person

### STAFF PARTICIPATING:

City Manager Tim Patek, City Attorney Dan Santee, Administrative Services Director/City Secretary Kristi Gilbert, Finance Director Laura Zella, Main Street Manager Liz Reiley JB Wells Park Arena Manager Anne Dollery and Police Chief Tim Crow.

### CITY EVENTS AND ANNOUNCEMENTS

- Announcements of upcoming City Events
- Announcements and recognitions by the City Manager
- Announcements and recognitions by the Mayor
- Recognition of actions by City employees
- Recognition of actions by community volunteers

### **HEARING OF RESIDENTS**

The following individuals were present in person and spoke:

Reverend Roches, thanked the Council for recognizing the African American community and stated the Edwards Association will be sponsoring a celebration for Juneteenth including everyone in the community.

David Tucy, addressed the Council stating he was in favor of the City Council establishing Juneteenth as a city holiday.

Glenda Gordon, shared with the Council the listing of items to be included on the interpretive panels and shared a sample panel. Ms. Gordon also made mention the DeWitt Colony will celebrate is bicentennial anniversary in March 2025.

Hannah Klug, addressed the City Council regarding the Domestic Violence Awareness Month and provided an update on annual activities. Ms. Klug spoke regarding the RISE program with the County Attorney's office and the virtual candlelight vigil.

### **PRESENTATION**

1.1 Domestic Violence Awareness Month Proclamation
Mayor Kacir presented Hannah Klug with a proclamation designated October 2020 as Domestic Violence Awareness Month.

### **CONSENT AGENDA ITEMS**

The Consent Agenda is considered self-explanatory and will be enacted by the Council with one motion. There will be no separate discussion of these items unless they are removed from the Consent Agenda upon the request of the Mayor or a Councilmember.

- 2.1 **Minutes** Approval of the minutes for the following meetings:
  - a. September 3, 2020 Special Meeting
  - b. September 10, 2020 Regular Meeting
  - c. September 21, 2020 Special Meeting
  - d. October 1, 2020 Special Meeting
- 2.2 Approval of any council absences for the fourth quarter of fiscal year 2019-20.
- 2.3 Discuss, Consider & Possible Action on **Resolution #2020-96** Authorizing the Use of Downtown Square including the Parking Lot, and Designated Street Closures for 2020 Winterfest & Annual Lighted Christmas Parade on December 5, 2020.

October 8, 2020 Council Minutes

2.4 Discuss, Consider & Possible Action on **Resolution #2020-97** Approving the Purchase of a 2021 Ford F750 Diesel Regular Cab & Chassis Along with Knapheide Brush Bed

### **ACTION: Items 2.1 and 2.4**

**APPROVED** 

Council Member Schurig moved to approve the consent agenda as presented. Council Member O'Neal seconded the motion. Mayor Kacir called for a roll call vote. For: Unanimous. The motion passed 5 to 0.

### RESOLUTIONS, ORDINANCES AND COUNCIL ACTION

Onduct a Public Hearing to Discuss, Consider & Possible Action on **Resolution #2020-98** Authorizing the City Manager to Submit, and Accept if Awarded, an Application and Associated Documents to the Texas General Land Office (GLO) for \$3,000,000 in CDBG-MIT grant funds for Infrastructure Improvements Related to Damage Caused by Hurricane Harvey, In Order to Mitigate the Impact of Future Flooding Events.

Mayor Kacir opened the public hearing to comment. No one signed in to speak. Mayor Kacir closed the hearing to public comment.

ACTION: Items 3.1 APPROVED

Council Member O'Neal moved to approve **Resolution #2020-98** Authorizing the City Manager to Submit, and Accept if Awarded, an Application and Associated Documents to the Texas General Land Office (GLO) for \$3,778,467 in CDBG-MIT grant funds for Infrastructure Improvements Related to Damage Caused by Hurricane Harvey, In Order to Mitigate the Impact of Future Flooding Events. Council Member Schurig seconded the motion. Mayor Kacir called for a roll call vote. For: Unanimous. The motion passed 5 to 0.

3.2 Discuss, Consider & Possible Action on **Resolution #2020-99** Accepting the Proposals and Awarding the Contract for the Cleaning and Repainting of the 850,000 Gallon Steel Ground Storage Tank, "Water Tank #1" and authorizing the City Manager to execute the Agreement.

Lynn Short, representing Tank Industries Consultants the engineering firm for the company. Mr. Short stated the estimate was \$721,000 and nine good bids had been received, one bidder withdrew their proposal.

ACTION: Items 3.2 APPROVED

Council Member O'Neal moved to approve **Resolution #2020-99** Accepting the Proposals and Awarding the Contract for the Cleaning and Repainting of the 850,000 Gallon Steel Ground Storage Tank, "Water Tank #1" and authorizing the City Manager to execute the Agreement. Mayor Pro Tem Blakemore seconded the motion. Mayor Kacir called for a roll call vote. For: Unanimous. The motion passed 5 to 0.

3.3 Discuss, Consider & Possible Action on **Resolution #2020-100** Approving a Performance agreement between the Gonzales Economic Development Corporation and the Gonzales Main Street.

ACTION: Items 3.3 APPROVED

Council Member Schurig moved to approve **Resolution #2020-100** Approving a Performance agreement between the Gonzales Economic Development Corporation and the Gonzales Main Street. Council Member Schroeder seconded the motion. Mayor Kacir called for a roll call vote. For: Unanimous. The motion passed 5 to 0.

3.4 Discuss, Consider & Possible Action on **Resolution #2020-101** Approving the City of Gonzales 2021 Holiday Schedule.

ACTION: Items 3.4 APPROVED

Council Member Schurig moved to approve **Resolution #2020-101** Approving the City of Gonzales 2021 Holiday Schedule. Council Member O'Neal seconded the motion. Mayor Kacir called for a roll call vote. For: Unanimous. The motion passed 5 to 0.

3.5 Discuss, Consider & Possible Action Approving **Resolution #2020-102** Authorizing the City Manager to Solicit Requests for Proposals for the Purchase of Electric Meters, Related Software and the Installation of the System

ACTION: Items 3.5 APPROVED

Council Member O'Neal moved to approve **Resolution #2020-102** Authorizing the City Manager to Solicit Requests for Proposals for the Purchase of Electric Meters, Related Software and the Installation of the System. Council Member Schurig seconded the motion. Mayor Kacir called for a roll call vote. For: Unanimous. The motion passed 5 to 0.

3.6 Discuss, Consider and Possible Action on **Resolution #2020-103** Authorizing the City Manager to Execute a contract with the Chamber of Commerce for the hosting and operations of the Gonzales Visitor Information Center.

ACTION: Items 3.6 APPROVED

Council Member Schurig moved to approve **Resolution #2020-103** Authorizing the City Manager to Execute a contract with the Chamber of Commerce for the hosting and operations of the Gonzales Visitor Information Center. Mayor Pro Tem Blakemore seconded the motion. Mayor Kacir called for a roll call vote. For: Unanimous. The motion passed 5 to 0.

3.7 Discuss, Consider and Possible Action on **Ordinance** #2020-22 Amending Article 9.03 of the City of Gonzales Code of Ordinances to Reduce the Number of Members on the Main Street Advisory Board as Requested by the Main Street Advisory Board.

ACTION: Items 3.7 APPROVED

Council Member O'Neal moved to approve **Ordinance** #2020-22 Amending Article 9.03 of the City of Gonzales Code of Ordinances to Reduce the Number of Members on the Main Street Advisory Board as Requested by the Main Street Advisory Board. Mayor Pro Tem Blakemore seconded the motion. Mayor Kacir called for a roll call vote. For: Unanimous. The motion passed 5 to 0.

3.8 Discuss, Consider & Possible Action Approving **Resolution #2020-104** Authorizing the Appointments and Reappointments to the Airport Advisory Board, Gonzales Convention & Visitors Bureau, Gonzales Economic Development Corporation, Gonzales Golf Course Advisory Board, JB Wells Park Advisory Board, Gonzales Library Board, Main Street Advisory Board, Museum Advisory Board, Planning & Zoning Commission, and Zoning Board of Adjustment & Sign Control Board

Mayor Pro Tem Blakemore moved to appoint the following members to the **Airport Advisory Board** for a two-year term beginning October 1, 2020 and ending September 30, 2022:

- 1. James "Steve" Dixon
- 2. John Coale
- 3. John Langhoff

Council Member Schurig seconded the motion. Mayor Kacir called for a roll call vote. For: Unanimous. The motion passed 5 to 0.

Mayor Pro Tem Blakemore moved to appoint the following members to the **Gonzales Convention & Visitors Bureau** for a two-year term beginning October 1, 2020 and ending September 30, 2022:

- 1. Suzanne Sexton
- 2. Tiffany Hutchinson
- 3. Jean Burns
- 4. Tami Erickson
- 5. Judy Wehde

Council Member Schurig seconded the motion. Mayor Kacir called for a roll call vote. For: Unanimous. The motion passed 5 to 0.

Council Member Schurig moved to appoint the following members to the **Gonzales Economic Development Corporation** for a two-year term beginning October 1, 2020 and ending September 30, 2022:

- 1. Larry Wehde
- 2. Meena Patel
- 3. Andy Rodriguez

And appointing the following member to the **Gonzales Economic Development Corporation** for a one-year term beginning October 1, 2020 and ending September 30, 2021:

1. Ken Morrow

Council Member O'Neal seconded the motion. Mayor Kacir called for a roll call vote. For: Unanimous. The motion passed 5 to 0.

Council Member O'Neal moved to appoint the following members to the **Gonzales Golf Course Advisory Board** for a two-year term beginning October 1, 2020 and ending September 30, 2022:

- 1. Debbie Tieken
- 2. Doug Kotzebue

- 3. Ryan Lee
- 4. Bill Kessler

Mayor Pro Tem Blakemore seconded the motion. Mayor Kacir called for a roll call vote. For: Unanimous. The motion passed 5 to 0.

Council Member O'Neal moved to appoint the following members to the **JB Wells Park Advisory Board** for a two-year term beginning October 1, 2020 and ending September 30, 2022:

- 1. Billy Bob Low
- 2. Don Pooley
- 3. Janelle Trammell
- 4. Heather Shelton

Council Member Schroeder seconded the motion. Mayor Kacir called for a roll call vote. For: Unanimous. The motion passed 5 to 0.

Council Member Schurig moved to appoint the following members to the **Gonzales Library Board** for a two-year term beginning October 1, 2020 and ending September 30, 2022:

- 1. Dorothy Eberle
- 2. Ida McGarity
- 3. John Tinsley
- 4. Swann Reid

Mayor Pro Tem Blakemore seconded the motion. Mayor Kacir called for a roll call vote. For: Unanimous. The motion passed 5 to 0.

Mayor Pro Tem Blakmore moved to appoint the following members to the **Main Street Advisory Board** for a two-year term beginning October 1, 2020 and ending September 30, 2022:

- 1. Connie Dolezal
- 2. Meena Patel
- 3. Gregory Webb
- 4. Tiffany Padilla

And appointing the following members to the **Main Street Advisory Board** to fill an unexpired term effective October 1, 2020 and ending September 30, 2021:

- 1. D'Anna Robinson
- 2. Becky Eldridge

Council Member Schurig seconded the motion. Mayor Kacir called for a roll call vote. For: Unanimous. The motion passed 5 to 0.

Council Member O'Neal moved to appoint the following members are appointed to the **Museum Advisory Board** for a two-year term beginning October 1, 2020 and ending September 30, 2022:

- 1. Judy Wehde
- 2. Vacancy
- 3. Vacancy

Council Member Schroeder seconded the motion. Mayor Kacir called for a roll call vote. For: Unanimous. The motion passed 5 to 0.

Council Member O'Neal moved to appoint the following members to the **Planning & Zoning Commission** for a two-year term beginning October 1, 2020 and ending September 30, 2022: 5-0

- 1. Paul Frenzel
- 2. Paul Neuse
- 3. Tom Tiller

Mayor Pro Tem Blakemore seconded the motion. Mayor Kacir called for a roll call vote. For: Unanimous. The motion passed 5 to 0.

Mayor Kacir moved to appoint the following members to the **Zoning Board of Adjustment & Sign Control Board** for a two-year term beginning September 11, 2020 and ending September 30, 2022: 5-0

- 1. Richard Crozier
- 2. Johnnie Edwards
- 3. Pat Mosher Alternate

And appointing the following members are appointed to the **Zoning Board of Adjustment & Sign Control Board** for a one-year term beginning October 1, 2020 and ending September 30, 2021:

- 1. John Williams
- 2. Christie Fullilove Alternate

Mayor Pro Tem Blakemore seconded the motion. Mayor Kacir called for a roll call vote. For: Unanimous. The motion passed 5 to 0.

3.9 Discuss, Consider & Possible Action on **Resolution #2020-105** Approving Work Order #65 in the amount of \$123,100 with Doucet & Associates for Engineering, Surveying and Project Management of Ridgemont, Oakland, Church and Seydler Streets Improvement Projects (2021 Street Improvement Projects)

ACTION: Items 3.9 APPROVED

Mayor Pro Tem Blakemore moved to approve **Resolution #2020-105** Approving Work Order #65 in the amount of \$123,100 with Doucet & Associates for Engineering, Surveying and Project Management of Ridgemont, Oakland, Church and Seydler Streets Improvement Projects (2021 Street Improvement Projects) Council Member O'Neal seconded the motion. Mayor Kacir called for a roll call vote. For: Unanimous. The motion passed 5 to 0.

3.10 Discuss, Consider & Possible Action Approving **Resolution #2020-106** Authorizing the City Manager to Execute Addendum Three to the Agreement with Guadalupe Valley Electric Cooperative for Power Cost Adjustment (PCA) Consulting Services and Electric Line Loss Services

ACTION: Items 3.10 APPROVED

Council Member Schurig moved to approve **Resolution #2020-106** Authorizing the City Manager to Execute Addendum Three to the Agreement with Guadalupe Valley Electric Cooperative for Power Cost Adjustment (PCA) Consulting Services and Electric Line Loss Services. Council Member Schroeder seconded the motion. Mayor Kacir called for a roll call vote. For: Schurig, Schroeder, Blakemore and Kacir. Abstained due to conflict of interest: Council Member O'Neal The motion passed 4-0-1.

3.11 Discuss, Consider & Possible Action on **Resolution #2020-107** a Resolution Authorizing the City Manager to Solicit Requests for Proposals for the JB Wells Park Concession Stand.

ACTION: Items 3.11 APPROVED

Council Member Schurig moved to approve **Resolution #2020-107** a Resolution Authorizing the City Manager to Solicit Requests for Proposals for the JB Wells Park Concession Stand. Council Member Schroeder seconded the motion. Mayor Kacir called for a roll call vote. For: Unanimous. The motion passed 5 to 0.

1.12 Discuss, Consider & Possible Action on the position of Municipal Court Judge.

### **ACTION: Items 3.12**

### ADVERTISE FOR RFQ

Mayor Kacir moved to direct staff to advertise via RFQ. Mayor Pro Tem seconded the motion. For: Unanimous. The motion passed 5 to 0.

3.13 Discuss, Consider & Provide Direction on Amendments to the Code of Ethics.

### **ACTION: Items 3.13**

### **DISCUSSION**

City Attorney Dan Santee reviewed proposed changes to the Code of Ethics including adding rules and procedures and allowing for due process for all parties involved. Mr. Santee asked the Council to review the proposed items and provide input on changes.

### STAFF/BOARD REPORTS

- 4.1 Financial Report for the month of September 2020.
- 4.2 City Manager, Tim Patek will update the City Council on the following:
  - Update on revenue shortfalls due to COVID-19 with anticipated date final numbers will be reported to the City Council
  - List of all grants being sought by grant writer and/or staff
  - Overview of 2020-2021 CIP with anticipated project start dates
  - Report on any new operational changes under consideration for organization efficiencies or decreases in expenditures including staffing and/or increase in deliverables
  - Benny Boyd property update
  - District 2 Clean-Up update.

### **CONVENE INTO CLOSED SESSION:**

The Council convened into executive session at 7:54 p.m.

October 8, 2020 Council Minutes

Page 8 of 10

PURSUANT TO TEXAS GOVERNMENT CODE, ANNOTATED, CHAPTER 551, SUBCHAPTER D:

- 5.1(a) Pursuant to Section 551.071 of the Texas Government Code, the City of Gonzales will consult in closed session with its attorney to receive legal advice regarding pending or contemplated litigation, a settlement offer, or matter in which the duty of the attorney to the governmental body under the Texas Disciplinary Rules of Professional Conduct of the State Bar of Texas clearly conflicts with this chapter", to include the following matters:
  - 1. In Re Estate of J. B. Wells litigation
  - 2. Patricia Bennett and Gloria Knight v. City of Gonzales, Texas Cause No. 27,500
  - 3. Issues with Electric Utility Billing Audit
  - (b) Pursuant to Section 551.074 of the Texas Government Code, the City of Gonzales will meet in closed session to deliberate the appointment, employment, evaluation, reassignment, duties, discipline, or dismissal of a public officer or employee.
    - 1. Appointments to the Gonzales Economic Development Corporation, the Planning and Zoning Commission and the Zoning Board of Adjustments

### RETURN TO OPEN SESSION

Reconvene into open meeting at 8:09 p.m.

7.1 Discuss and Consider any Action Resulting from Closed Session as Necessary No action.

### CITY COUNCIL REQUESTS AND ANNOUNCEMENTS

- Requests by Mayor and Councilmembers for items on a future City Council agenda
- Announcements by Mayor and Councilmembers
- City and community events attended and to be attended
- Continuing education events attended and to be attended

### **ADJOURN**

On a motion by Council Member O'Neal and a second by Mayor Pro Tem Blakemore, the meeting was adjourned at 8:09 p.m.

Approved this 8 <sup>th</sup> day of October 2020.			
	Connie Kacir, Mayor		
	_		

Kristi Gilbert, City Secretary

### CITY OF GONZALES, TEXAS CITY COUNCIL MEETING MINUTES –OCTOBER 16, 2020

The Special Meeting of the City Council was held on October 16, 2020 at 1:00 p.m. via teleconference pursuant to Section 551.045 of the Texas Government Code and in accordance with the March 16, 2020 order by the Governor of the State of Texas.

The meeting notice, agenda and agenda packet were posted online at www.gonzales.texas.gov.

In accordance with Governor Abbott's Executive Order 29 issued on July 2, 2020 every person attending the meeting shall wear a face covering over the nose and mouth unless the person is under 10 years of age or has a medical condition or disability that prevents wearing a face covering.

On March 16, 2020, Governor Abbott suspended several provisions of the Texas Open Meetings Act for the duration of his statewide declaration of disaster, including the new requirement (added by H.B. 2840 last legislative session) that the public has a right to speak on agenda items. This DOES NOT apply to statutorily mandated public hearings, such as zoning and similar hearings. The Governor has since clarified his intent and stated that citizens should be allowed to offer comments by other means.

In person attendance by the public will be limited to 14 which is 50% capacity of the room less Council Members and required staff and should by separated by at least six (6) feet from other groups attending the meeting together. A temporary suspension of certain provisions of the Open Meetings Act to allow telephone or videoconference public meetings has been granted by Governor Greg Abbott. These actions are being taken to mitigate the spread of COVID-19 by avoiding meetings that bring people into a group setting and in accordance with Section 418.016 of the Texas Government Code.

Citizens wishing to offer comments on the posted agenda items may email their comments at least two hours prior to the start of the meeting and the comments will be read into the record during the time allocated for citizen comments. Emails may be sent to citysecretary@gonzales.texas.gov and must include the name of the citizen.

### CALL TO ORDER. INVOCATION AND PLEDGE

Mayor Kacir called the meeting to order at 12:04 p.m. and a quorum was certified.

Attendee Name	Title	Status
Connie L. Kacir	Mayor	Present in person
Gary Schroeder	Council Member, District 1	Present in person
Tommy Schurig	Council Member, District 2	Present in person
Bobby O'Neal	Council Member, District 3	Present in person
Dan Blakemore	Mayor Pro Tem/Council Member, District 4	Present in person

### **STAFF PARTICIPATING:**

City Manager Tim Patek, Administrative Services Director/City Secretary Kristi Gilbert, JB Wells Park Manager Anne Dollery, Main Street Manager Liz Reiley and Gary Schurig.

### CALL TO ORDER, INVOCATION, AND PLEDGES OF ALLEGIANCE

Mayor Kacir presented a proclamation to Anne Covert declaring October 19, 2020 Ann Covert Day in the City of Gonzales.

### **HEARING OF RESIDENTS**

No residents were signed in to speak.

### **ACTION ITEMS**

1.1 Discuss, Consider & Possible Action on **Resolution #2020-108** Authorizing the Use of the Downtown Square by the Ministerial Alliance of Gonzales for a Trunk or Treat Event and Authorizing the Closure of Certain Streets.

Mayor Kacir reviewed the proposed event meeting CDC guidelines including individually wrapped bags, each candy station limited to 10 people or less, and volunteers from the churches.

ACTION: Item 1.1 APPROVED

Council Member Schurig moved to approve **Resolution #2020-108** Authorizing the Use of the Downtown Square by the Ministerial Alliance of Gonzales for a Trunk or Treat Event and Authorizing the Closure of Certain Streets. Council Member O'Neal seconded the motion. Mayor Kacir called for a roll call vote. For: Unanimous. The motion passed 5 to 0.

### **CONVENE INTO CLOSED SESSION:**

The Council did not convene into closed session.

- 4.1 Pursuant to Section 551.071 of the Texas Government Code, the City of Gonzales entered into closed session with its attorney to receive legal advice regarding pending or contemplated litigation, a settlement offer, or matter in which the duty of the attorney to the governmental body under the Texas Disciplinary Rules of Professional Conduct of the State Bar of Texas clearly conflicts with this chapter", to include the following matters:
  - 1. In Re Estate of J. B. Wells litigation
  - 2. Patricia Bennett and Gloria Knight v. City of Gonzales, Texas Cause No. 27,500

### **RETURN TO OPEN SESSION**

Not applicable, the Council did not convene into closed session.

5.1 Discuss and Consider any Action Resulting from Closed Session as Necessary No Action

### **ADJOURN**

On a motion by Council Member O'Neal and a second by Mayor Pro Tem Blakemore, the meeting was adjourned at 12:20 p.m.

Approved this 12 <sup>th</sup> day of November 2020.		
	Connie Kacir, Mayor	
Kristi Gilbert, City Secretary		

# COUNCIL AGENDA ITEM BRIEFING DATA



### AGENDA ITEM

Discuss, Consider & Possible Action on Resolution #2020-109 Approving the Purchase of a 2020 Genie GTH-844 Extended Reach Forklift

DATE: November 12, 2020

## **TYPE AGENDA ITEM:**

Resolution

### **BACKGROUND:**

The City of Gonzales, Electric Department would like your approval for the purchase of a 2020 Genie GTH-844 extended reach forklift. This machine has 8,000 pounds lift capacity, 44' extended reach fully extended, 60" lifting forks, 4-wheel drive with solid no flat tire and relief holes, and a 12-month full machine, unlimited hours warranty. This machine will primarily be used to unload freight received at our Public Works yard. It will also be used by other departments around the City on other jobs where it is suitable. Our current forklift primarily stays at JB Wells Arena, and has to be retrieved back to Public Works to off load freight, which is time consuming and delays production. This new machine will improve production and benefit crews in daily operations.

### **POLICY CONSIDERATIONS**

As set forth in the City's Fiscal and Budgetary Policy Statements; All City purchases and contracts over \$50,000 shall conform to a Competitive bidding process as set forth in Chapter 252 of the local Government Code of Texas. The pricing was obtained through a Buy Board Purchasing Program which assists local governments in reducing costs through this government-to government service available nationwide.

## **FISCAL IMPACT:**

This Agenda Item will expend \$99,973.26 and the Finance Department has verified the availability of these funds in Account# 210-7-710.608 in the 2020-2021 Electric Fund. The Buy Board Contract #: 597-19.

## **ATTACHMENTS**

Contract Pricing H&V Equipment Services, Inc.

## **STAFF RECOMMENDATION:**

Staff respectfully request approval of the Purchase of this New 2020 Genie Forklift.

### **RESOLUTION NO. 2020-109**

A RESOLUTION OF THE CITY COUNCIL OF THE CITY OF GONZALES, TEXAS AUTHORIZING THE PURCHASE OF A 2020 GENIE GTH-844 EXTENDED REACH FORKLIFT FOR THE ELECTRIC DEPARTMENT; AND ESTABLISHING AN EFFECTIVE DATE.

**WHEREAS**, the Gonzales Electric Department is in need of a forklift to improve production and assist crews with daily operations; and,

**WHEREAS**, as set forth in the City's Fiscal and Budgetary Policy, all City purchases and contracts over \$50,000 shall conform to a competitive bidding process as set forth in Chapter 252 of the Local Government Code of Texas; and,

WHEREAS, the pricing for the forklift was obtaining through Buy Board Purchasing Program which assists local governments in reducing costs through a government-to-government procurement services; and,

WHEREAS, the budgeted amount in the 2020-2021 Fiscal Year is \$102,000.00; and,

**WHEREAS**, the total cost of the 2020 Genie GTH-844 extended reach forklift is \$99,973.26; and,

**WHEREAS,** the City Council hereby finds that the purchase of a 2020 Genie GTH-844 extended reach forklift is in the best interest of the health, safety and welfare of the citizens of the City of Gonzales.

## NOW, THEREFORE, BE IT RESOLVED BY THE CITY COUNCIL OF THE CITY OF GONZALES, TEXAS:

- Section 1. The recitals contained in the preamble hereof are hereby found to be true, and such recitals are hereby made a part of this Resolution for all purposes and are adopted as a part of the judgment and findings of the City Council.
- Section 2. The City Council of the City of Gonzales, Texas hereby authorizes the purchase of a 2020 Genie GTH-844 extended reach forklift for the Electric Department in an amount not to exceed \$99,973.26.
- Section 3. All resolutions or parts thereof, which are in conflict or inconsistent with any provision of this Resolution are hereby repealed to the extent of such conflict, and the provisions of this Resolution shall be and remain controlling as to the matters resolved herein.
- Section 4. This Resolution shall be construed and enforced in accordance with the laws of the State of Texas and the United States of America.

Section 5. If any provision of this Resolution or the application thereof to any person or circumstance shall be held to be invalid, the remainder of this Resolution and the application of such provision to other persons and circumstances shall nevertheless be valid, and the City Council hereby declares that this Resolution would have been enacted without such invalid provision.

Section 6. It is officially found, determined, and declared that the meeting at which this Resolution is adopted was open to the public and public notice of the time, place, and subject matter of the public business to be considered at such meeting, including this Resolution, was given, all as required by Chapter 551, Texas Government Code, as amended.

Section 7. This Resolution shall be in force and effect from and after its final passage, and it is so resolved.

PASSED AND APPROVED this 12th day of November 2020.

	Connie Kacir, Mayor	
ATTEST:		
Kristi Gilbert, City Secretary		

## H & V EQUIPMENT SERVICES

P.O. Box 909 Progreso, TX 78579 Ph (956) 565-3788 Fax (956) 565-2252 3307 SE Loop 410 San Antonio, TX 78222 Ph (210) 648-5885 Fax (210) 648-7611 4402 Highway 77 Corpus Christi, TX 78410 Ph (361) 241-1000 Fax (361) 241-3033

City of Gonzales 1916 St. Joseph Street Gonzales, Texas 78629 Per Mr. Todd Remschel Request

BB # 597-19

10/6/2020

Dear Ms. Kristi Gilbert,

H & V Equipment Services is pleased to offer one (1) new Genie GTH-844 extended reach forklift for The City of Gonzales consideration.

Plus 2% Buy Board fee. \$1,960.26
Total Buy Board price. \$99,973.26

Availability: allow 4 to 6 weeks shipping ARO

H & V Equipment Services has been serving South Texas construction, light agriculture and industrial Equipment fields for over 30 years. We have three locations to provide sales, parts, service and product support backed by our quality manufactures and our valued staff.

We appreciate your consideration as well as the opportunity earn your trust and business. Please let us know if there is anything, we can do to assist you and your organization with your equipment needs now and in the future.

Respectfully, 4402 Hwy 77 Corpus Christi, TX 78410 (361)241-1000

2702 S.E. Loop 410 San Antonio, TX 78222 (210)648-5885 / 5627 E. Hwy 281 Progresso, TX 78579 (956)565-3788

Bruce Harvey President

# COUNCIL AGENDA ITEM BRIEFING DATA



### **AGENDA ITEM**

Discuss, Consider & Possible Action on Resolution #2020-110 Approving the 2020 Final Tax Roll for the City of Gonzales

DATE: November 12, 2020

## **TYPE AGENDA ITEM:**

Resolution

### **BACKGROUND:**

According Section 26.09(e) of the Texas Property Tax Code; the City of Gonzales must approve the 2020 Final Tax Roll for the City of Gonzales from the Gonzales County Tax Assessor-Collector.

## **POLICY CONSIDERATIONS:**

As per the Texas Property Tax Code the governing body for the unit must approve the unit's tax roll.

## **FISCAL IMPACT:**

The levy fund totals are as follows:

Tax Rate	Total Taxes Owed
0.16100000	804,949.31
0.19010000	950,439.69
	1,085.70
	57.25
	0.16100000

Total 1,756,531.95

## **ATTACHMENTS:**

Final Roll Report for 2020

## **STAFF RECOMMENDATION:**

Respectfully request approval of the final Roll Report for Tax Year 2020 as provided by the Tax Assessor-Collector.

### **RESOLUTION NO. 2020-110**

A RESOLUTION OF THE CITY COUNCIL OF THE CITY OF GONZALES, TEXAS, APPROVING THE 2020 FINAL TAX ROLL FOR THE CITY OF GONZALES; AND ESTABLISHING AN EFFECTIVE DATE.

WHEREAS, according to Section 26.09(e) of the Texas Property Tax Code the assessor shall submit to the governing body of the unit for approval, the amount of tax determined in the appraisal roll; and

**WHEREAS**, the appraisal roll with amounts of tax entered as approved by the governing body constitutes the unit's tax roll; and

**WHEREAS**, the taxes have been levied in accordance with the adopted 2020-21 budget as required by state law; and

**WHEREAS**, the City Council hereby finds that the final roll report for tax year 2020 as provided by the Tax Assessor-Collector shall be approved in accordance with Section 26.09 (e) of the Texas Property Tax Code.

## NOW, THEREFORE, BE IT RESOLVED BY THE CITY COUNCIL OF THE CITY OF GONZALES, TEXAS:

- Section 1. The recitals contained in the preamble hereof are hereby found to be true, and such recitals are hereby made a part of this Resolution for all purposes and are adopted as a part of the judgment and findings of the City Council.
- Section 2. The City Council of the City of Gonzales, Texas hereby approves the final roll report for tax year 2020 in accordance with the Section 26.09(e) of the Texas Property Tax Code.
- Section 3. All resolutions or parts thereof, which are in conflict or inconsistent with any provision of this Resolution are hereby repealed to the extent of such conflict, and the provisions of this Resolution shall be and remain controlling as to the matters resolved herein.
- Section 4. This Resolution shall be construed and enforced in accordance with the laws of the State of Texas and the United States of America.
- Section 5. If any provision of this Resolution or the application thereof to any person or circumstance shall be held to be invalid, the remainder of this Resolution and the application of such provision to other persons and circumstances shall nevertheless be valid, and the City Council hereby declares that this Resolution would have been enacted without such invalid provision.
- Section 6. It is officially found, determined, and declared that the meeting at which this Resolution is adopted was open to the public and public notice of the time, place, and subject

matter of the public business to be considered at such meeting, including this Resolution, was given, all as required by Chapter 551, Texas Government Code, as amended.

Section 7. This Resolution shall be in force and effect from and after its final passage, and it is so resolved.

PASSED AND APPROVED this 12th day of November, 2020.

	Connie Kacir, Mayor	
ATTEST:		
Kristi Gilbert, City Secretary		

## **Final Roll Report**

Date: 10/01/2020 Tax Year: 2020 Roll Group: Roll Group 1

Taxing Unit Totals - MAIN Tax Cycle									
		Total	Exem	ptions				Credit A	djustments
	Number of	Assessed	NI	Total	Total Taxable			Number of	<b>Total Credit</b>
Taxing Unit	Properties	Value	of Properties	Amount	Value	Tax Rate	<b>Total Taxes Owed</b>	Properties	Total Freeze
CGO	4,228	530,477,225	1,377	1,794,910	528,682,315	0.35110000	1,755,389.00	542	(100,815.30)
									126081.3000

Levy Fund Totals					
Taxing Unit	Levy Fund	Tax Rate	Total Taxes Owed		
CGO	Interest & Sinking	0.16100000	804,949.31		
	Maintenance & Operations	0.19010000	950,439.69		
	Personal Late Rendition Penalty		1,085.70		
	Personal Late Rendition Penalty Admin Fee		57.25		
		Total:	1,756,531.95		

Special Assessment Totals				
Special Assessment	Number of Properties	Total Amount Owed		
Personal Late Rendition Penalty	150	1,085.70		
Personal Late Rendition Penalty Admin Fee	150	57.25		
Total	300	1,142.95		

Tax Cycle & Special Assessment Grand Totals		
Tax Cycle	Total Amount Owed	
Special Assessments	1,142.95	
MAIN	1,755,389.00	
Total	1,756,531.95	

# COUNCIL AGENDA ITEM BRIEFING DATA



### AGENDA ITEM

Discuss, Consider & Possible Action on Resolution #2020-111 Authorizing the Payment of Longevity Pay for Fiscal Year 2020-2021

DATE: November 12, 2020

## **TYPE AGENDA ITEM:**

Resolution

### **BACKGROUND:**

As per the City of Gonzales Personnel Policy Section 5.07 the City of Gonzales may provide Longevity Pay to regular full-time employees. The financial situation of the City will be reviewed each year in October to determine if a recommendation to pay longevity pay will be made by the City Manager. If the City Manager determines that financial resources are not available, no action will be taken regarding longevity pay. If the City Manager determines financial resources are available, he will make his request to City Council at the regular November Council meeting. Subject to annual approval by the City Council, Full-time employees will receive payment on an annual basis at the rate of \$5.00 per month for each year of service, up to a maximum of 25 years. If approved and appropriated by Council, Longevity Pay will be paid annually to all active qualified employees.

During the budget process the Council appropriated within each department Longevity Pay for all full-time employees.

The total amount of Longevity Pay for full time employees this year is \$44,655.00 across all funds. Individual pay ranges between \$65.00 and the maximum of \$1,500.00. The average is approximately \$470.05. Currently, the city has 6 employees with 15+ years of service (maximum \$1500.00).

## **POLICY CONSIDERATIONS:**

This is an annual Council decision and upholds the City's policy for transparency.

## **FISCAL IMPACT:**

The total amount of longevity for full time employees this year is \$44,655.00 across all funds.

## **ATTACHMENTS:**

N/A

## **STAFF RECOMMENDATION:**

Staff respectfully recommends approval of this resolution.

### **RESOLUTION NO. 2020-111**

A RESOLUTION OF THE CITY COUNCIL OF THE CITY OF GONZALES, TEXAS, AUTHORIZING THE PAYMENT OF LONGEVITY PAY FOR FISCAL YEAR 2020-2021; AND ESTABLISHING AN EFFECTIVE DATE.

WHEREAS, Longevity Pay is a compensation that an employee receives according to seniority; and

**WHEREAS**, the City Manager, as per Section 5.07 of the City of Gonzales Personnel Policy, has reviewed the financial situation of the City of Gonzales and a request to pay Longevity Pay is being presented to City Council for approval; and

**WHEREAS**, as discussed during the budget process, City Council has appropriated within each departmental fund Longevity Pay for each full-time employee; and

**WHEREAS**, the total amount of longevity for full-time employees this year is \$44,655.00 across all funds, with an average payout across all employees being approximately \$470.05; and

**WHEREAS**, the City Council hereby authorizes the payment of Longevity Pay at a rate of \$5.00 per month for each year of service, up to a maximum of 25 years shall be paid to each full-time employee.

## NOW, THEREFORE, BE IT RESOLVED BY THE CITY COUNCIL OF THE CITY OF GONZALES, TEXAS:

- Section 1. The recitals contained in the preamble hereof are hereby found to be true, and such recitals are hereby made a part of this Resolution for all purposes and are adopted as a part of the judgment and findings of the City Council.
- Section 2. The City Council of the City of Gonzales, Texas hereby authorizes the payment of Longevity Pay for Fiscal Year 2020-2021.
- Section 3. All resolutions or parts thereof, which are in conflict or inconsistent with any provision of this Resolution are hereby repealed to the extent of such conflict, and the provisions of this Resolution shall be and remain controlling as to the matters resolved herein.
- Section 4. This Resolution shall be construed and enforced in accordance with the laws of the State of Texas and the United States of America.
- Section 5. If any provision of this Resolution or the application thereof to any person or circumstance shall be held to be invalid, the remainder of this Resolution and the application of such provision to other persons and circumstances shall nevertheless be valid, and the City Council hereby declares that this Resolution would have been enacted without such invalid provision.

Section 6. It is officially found, determined, and declared that the meeting at which this Resolution is adopted was open to the public and public notice of the time, place, and subject matter of the public business to be considered at such meeting, including this Resolution, was given, all as required by Chapter 551, Texas Government Code, as amended.

Section 7. This Resolution shall be in force and effect from and after its final passage, and it is so resolved.

PASSED AND APPROVED this 12th day of November, 2020.

	Connie Kacir, Mayor	
ATTEST:		
Kristi Gilbert City Secretary		

# COUNCIL AGENDA ITEM BRIEFING DATA



## **AGENDA ITEM**

Discuss, Consider and Possible Action on Resolution #2020-112 Authorizing the City Manager to execute an agreement with Gonzales County Restoration Association for the Pioneer Village Living History Center.

DATE: November 12, 2020

## **TYPE AGENDA ITEM:**

Resolution

### **BACKGROUND:**

The City is required as per statute to use the local hotel occupancy taxes for promoting tourism and the convention and hotel industry in the City of Gonzales. The City currently has an agreement with Gonzales County Restoration Association DBA Pioneer Village Living History Center for annual budgeted funding, provided by hotel occupancy taxes, to be used to address the needs of Pioneer Village in an effort to maintain its functionality for the purpose of promoting heritage tourism to Gonzales. The agreement is being presented for City Council consideration for the current fiscal year in the amount of \$10,000.00. The disbursement of the funds will be quarterly, beginning December 1, 2020.

### **POLICY CONSIDERATIONS:**

The agreement with Gonzales County Restoration Association for the Pioneer Village Living History Center will result in an increase in both sales tax revenue and hotel occupancy tax revenue and is an approvable expense as per Chapter 351 of the Texas Tax Code.

## **FISCAL IMPACT:**

The City Council authorized the expenditure of \$10,000 for this contract in the Fiscal Year 2020-2021 budget. If approved, the expense for the Pioneer Village Living History Center, will be funded from the following budgeted line item: 7-811.413 in the Restrict Use Fund. The disbursement of the funds will be quarterly, beginning December 1, 2020.

## **ATTACHMENTS:**

Proposed agreement with Gonzales County Restoration Association DBA Pioneer Village

## **STAFF RECOMMENDATION:**

Staff respectfully recommends the City Council take the action they deem necessary.

### **RESOLUTION NO. 2020-112**

A RESOLUTION OF THE CITY COUNCIL OF THE CITY OF GONZALES, TEXAS, AUTHORIZING THE CITY MANAGER TO EXECUTE A CONTRACT WITH THE GONZALES COUNTY RESTORATION ASSOCIATION FOR THE HOSTING AND OPERATIONS OF THE PIONEER VILLAGE LIVING HISTORY CENTER; AND ESTABLISHING AN EFFECTIVE DATE.

**WHEREAS,** pursuant to state statutes and its home rule charter, the City has adopted a municipal hotel occupancy tax on occupants of hotels within the City; and,

**WHEREAS**, the City is required to use such local hotel occupancy taxes for promoting tourism and the convention and hotel industry in the manner set forth in Chapter 351 of the Texas Tax Code; and,

**WHEREAS,** the City Council, on behalf of the City, by contract, may delegate to the Gonzales County Restoration Association for the Pioneer Village Living History Center, the management or supervision of programs and activities funded with revenue from the hotel occupancy tax (HOT Funds); and,

WHEREAS, the Pioneer Village Living History Center must maintain HOT Funds in a separate account established for that purpose and may not commingle that revenue with any other money; and,

**WHEREAS**, the City may not delegate the management or supervision of its convention and visitor programs and activities funded with HOT Funds other than by contract as provided by law; and,

**WHEREAS**, the City Council hereby finds that expending the funds contemplated in the manner required by the Texas Tax Code is in the best interest of the City and its citizens, and serves a public purpose.

## NOW, THEREFORE, BE IT RESOLVED BY THE CITY COUNCIL OF THE CITY OF GONZALES, TEXAS:

Section 1. The recitals contained in the preamble hereof are hereby found to be true, and such recitals are hereby made a part of this Resolution for all purposes and are adopted as a part of the judgment and findings of the City Council.

Section 2. The City Council of the City of Gonzales hereby authorizes the City Manager to Execute a contract with the Gonzales County Restoration Association for the hosting and operations of the Pioneer Village Living History Center in the amount of \$10,000.00 for advertising and other costs to be expended in conformance with Texas Tax Code Section 351.001.

- Section 3. The City Council reserves the right to request all necessary receipts, invoices and other records the City Manager deems necessary to confirm that Hotel Occupancy Tax expended pursuant to this Resolution were expended for expenses authorized by this Resolution.
- Section 4. The Gonzales County Restoration Association shall refund the City of Gonzales any Hotel Occupancy Tax funds determined by the State Comptroller, the Secretary of State or other state agency to be an unauthorized expenditure under Texas Tax Code Section 351.001.
- Section 5. All resolutions or parts thereof, which are in conflict or inconsistent with any provision of this Resolution are hereby repealed to the extent of such conflict, and the provisions of this Resolution shall be and remain controlling as to the matters resolved herein.
- Section 6. This Resolution shall be construed and enforced in accordance with the laws of the State of Texas and the United States of America.
- Section 7. If any provision of this Resolution or the application thereof to any person or circumstance shall be held to be invalid, the remainder of this Resolution and the application of such provision to other persons and circumstances shall nevertheless be valid, and the City Council hereby declares that this Resolution would have been enacted without such invalid provision.
- Section 8. It is officially found, determined, and declared that the meeting at which this Resolution is adopted was open to the public and public notice of the time, place, and subject matter of the public business to be considered at such meeting, including this Resolution, was given, all as required by Chapter 551, Texas Government Code, as amended.
- Section 9. This Resolution shall be in force and effect from and after its final passage, and it is so resolved.

PASSED AND APPROVED this 12th day of November 2020.

	Mayor, Connie L. Kacir	
ATTEST:		
Kristi Gilbert, City Secretary		

#### AGREEMENT

This Agreement is entered into on the \_\_\_\_\_ day of \_\_\_\_\_, 2020 between the City of Gonzales (hereinafter referred to as the "City" or the "City of Gonzales") and the Gonzales County Restoration Association DBA Gonzales Pioneer Village. (hereinafter referred to as "Pioneer Village").

WHEREAS, pursuant to state statutes and its home rule charter, the City has adopted hotel occupancy tax on occupants of hotels within the City; and

WHEREAS, the City is required to use such local hotel occupancy taxes for promoting tourism and the convention and hotel industry in the manner set forth in Chapter 351 of the Texas Tax Code; and

WHEREAS, the City Council finds that Pioneer Village is eligible for funding according to Chapter 351.101(a)(5) of the Texas Tax Code that states (a) Revenue from the municipal hotel occupancy tax may be used only to promote tourism and the convention and hotel industry, and that use is limited to the following: (5) historical restoration and preservation projects or activities or advertising and conducting solicitations and promotional programs to encourage tourists and convention delegates to visit preserved historic sites or museums; and

WHEREAS, the City Council hereby finds that expending the funds contemplated in the manner required by the Texas Tax Code is in the best interest of the City and its citizens, and serves a public purpose; and

WHEREAS, the Gonzales County Restoration Association maintains the Gonzales Pioneer Village; and

NOW, THEREFORE, in consideration of these premises and the mutual covenants and agreements herein set forth, the parties agree as follows:

- 1. The City shall provide funding to Pioneer Village in the amount of \$10,000.00 for the budget that runs from October 1, 2020 to September 30, 2021. The Pioneer Village shall use these funds to make improvements to the facilities and property at the Pioneer Village site. City funds will be disbursed quarterly pending receipt of satisfactory quarterly information and is also subject to available funding. Invoices and cancelled checks/credit card receipts must be submitted by Pioneer Village, allowing 10 business days for staff to review, confirm or seek further information. Once documentation is approved, staff will forward to the City Finance Department for immediate release of funds.
- 2. The Pioneer Village shall provide quarterly financial and program information regarding financial position, use of funds, services offered and number of people served at the end of each quarter. Quarters will end December 31st, March 31st, June 30<sup>th</sup>\and September 30<sup>th</sup> of each year. Financial reports along with invoices and/or proof of payment shall accompany the financial statements.

- 3. The Pioneer Village shall be responsible for the acts and omissions of its own officers, directors, employees, agents, assigns and contractors and will indemnify, hold harmless and defend the City of Gonzales regarding any claims, costs, or actions arising from the acts of the Pioneer Village.
- 4. This Agreement shall be governed by and construed under the laws of the State of Texas and venue for any cause of action shall be Gonzales County.
- 5. Pioneer Village shall refund the City of Gonzales any Hotel Occupancy Tax funds determined by the State Comptroller, the Secretary of State or other state agency to be an unauthorized expenditure under Texas Tax Code Section 351.001.
- 6. Should any term, covenant, or provision of this Agreement be deemed invalid, unlawful, or otherwise improper by any Cami of competent jurisdiction, then such term, covenant, or provision shall be reformed and modified to the minimum extent necessary to achieve confom1ity with applicable law. Said reformation shall be deemed effective as of the original date of this Agreement. Other provisions are not affected.
- 7. This Agreement shall be in effect for a period of one year, period beginning October 1, 2020 and ending September 30, 2021.
- 8. This Agreement shall be binding upon and inure to the benefit of the parties hereto and their respective legal representatives, successors and assigns. Neither the City nor Pioneer Village shall assign any duty of this Agreement, excepting those already identified herein, without written consent of the other.
- 9. Should any provisions of this Agreement for any reasons be held to be invalid, illegal, or unenforceable in any respect, such invalidity, illegality, or unenforceability shall not affect any other provision hereof.
- 10. Nothing contained in this Agreement shall be deemed or construed by the parties hereto or by any third party to create the relationship of principal and agent or of partnership or joint venture or of any association whatsoever between the parties, it being expressly understood and agreed that no provision contained in this Agreement nor any act or acts of the parties hereto shall be deemed to create any relationship between the paliies other than the relationship of independent parties contracting with each other solely for the purpose of effecting the provisions of this Agreement.
- 11. The City reserves the right to request all necessary receipts, invoices and other records the City Manager deems necessary to confirm that Hotel Occupancy Tax expended pursuant to this Agreement were expended for expenses authorized by this law.

Executed thisday of	,	20	)2	"(	
---------------------	---	----	----	----	--

## CITY OF GONZALES

By:	
City Manager, Tim Patek	
Attest:	
Kristi Gilbert, Director of Administrative	Services
GONZALES COUNTY RESTORATION	ON ASSOC. DBA PIONEER VILLAGE
By:	<u></u>
Name:	
Title:	<u>—</u>
Attest:	

# COUNCIL AGENDA ITEM BRIEFING DATA



### **AGENDA ITEM**

Discuss, Consider and Possible Action on Resolution #2020-113 Authorizing the City Manager to execute an agreement with Preservation Gonzales regarding restricted use funds for the Gonzales County Jail Museum.

DATE: November 12, 2020

## **TYPE AGENDA ITEM:**

Resolution

### **BACKGROUND:**

The City is required as per statute to use the local hotel occupancy taxes for promoting tourism and the convention and hotel industry in the City of Gonzales. The City currently has an agreement with Preservation Gonzales for annual budgeted funding, provided by hotel occupancy taxes, to be used to address the needs of the Gonzales County Jail Museum in an effort to maintain its functionality for the purpose of promoting heritage tourism to Gonzales. The agreement is being presented for City Council consideration for the current fiscal year in the amount of \$10,000.00. The disbursement of the funds will be quarterly, beginning December 1, 2020.

### **POLICY CONSIDERATIONS:**

The agreement with Preservation Gonzales for the Gonzales County Jail Museum will result in an increase in both sales tax revenue and hotel occupancy tax revenue and is an approvable expense as per Chapter 351 of the Texas Tax Code.

## **FISCAL IMPACT:**

The City Council authorized the expenditure of \$10,000.00 for this contract in the Fiscal Year 2020-2021 budget. If approved, the expense for the Gonzales County Jail Museum, will be funded from the following budgeted line item: 7-811.524 in the Restricted Use Fund. The disbursement of the funds will be quarterly, beginning December 1, 2020.

### **ATTACHMENTS:**

Proposed agreement with Preservation Gonzales (Gonzales County Jail Museum)

## **STAFF RECOMMENDATION:**

Staff respectfully recommends the City Council take the action they deem necessary.

#### **RESOLUTION NO. 2020-113**

A RESOLUTION OF THE CITY COUNCIL OF THE CITY OF GONZALES, TEXAS, AUTHORIZING THE CITY MANAGER TO EXECUTE A CONTRACT WITH PRESERVATION GONZALES FOR THE HOSTING AND OPERATIONS OF THE GONZALES COUNTY JAIL MUSEUM; AND ESTABLISHING AN EFFECTIVE DATE.

**WHEREAS**, pursuant to state statutes and its home rule charter, the City has adopted a municipal hotel occupancy tax on occupants of hotels within the City; and,

**WHEREAS**, the City is required to use such local hotel occupancy taxes for promoting tourism and the convention and hotel industry in the manner set forth in Chapter 351 of the Texas Tax Code; and,

WHEREAS, the City Council, on behalf of the City, by contract, may delegate to Preservation Gonzales for the Gonzales County Jail Museum, the management or supervision of programs and activities funded with revenue from the hotel occupancy tax (HOT Funds); and,

**WHEREAS**, the Chamber must maintain HOT Funds in a separate account established for that purpose and may not commingle that revenue with any other money; and,

**WHEREAS**, the City may not delegate the management or supervision of its convention and visitor programs and activities funded with HOT Funds other than by contract as provided by law; and,

**WHEREAS**, the City Council hereby finds that expending the funds contemplated in the manner required by the Texas Tax Code is in the best interest of the City and its citizens, and serves a public purpose.

# NOW, THEREFORE, BE IT RESOLVED BY THE CITY COUNCIL OF THE CITY OF GONZALES, TEXAS:

- Section 1. The recitals contained in the preamble hereof are hereby found to be true, and such recitals are hereby made a part of this Resolution for all purposes and are adopted as a part of the judgment and findings of the City Council.
- Section 2. The City Council of the City of Gonzales hereby authorizes the City Manager to Execute a contract with Preservation Gonzales for the hosting and operations of the Gonzales County Jail Museum in the amount of \$10,000.00 for advertising and other costs to be expended in conformance with Texas Tax Code Section 351.001.
- Section 3. The City Council reserves the right to request all necessary receipts, invoices and other records the City Manager deems necessary to confirm that Hotel Occupancy Tax expended pursuant to this Resolution were expended for expenses authorized by this Resolution.
- Section 4. Preservation Gonzales shall refund the City of Gonzales any Hotel Occupancy Tax funds determined by the State Comptroller, the Secretary of State or other state agency to be an unauthorized expenditure under Texas Tax Code Section 351.001.

Section 5. All resolutions or parts thereof, which are in conflict or inconsistent with any provision of this Resolution are hereby repealed to the extent of such conflict, and the provisions of this Resolution shall be and remain controlling as to the matters resolved herein.

Section 6. This Resolution shall be construed and enforced in accordance with the laws of the State of Texas and the United States of America.

Section 7. If any provision of this Resolution or the application thereof to any person or circumstance shall be held to be invalid, the remainder of this Resolution and the application of such provision to other persons and circumstances shall nevertheless be valid, and the City Council hereby declares that this Resolution would have been enacted without such invalid provision.

Section 8. It is officially found, determined, and declared that the meeting at which this Resolution is adopted was open to the public and public notice of the time, place, and subject matter of the public business to be considered at such meeting, including this Resolution, was given, all as required by Chapter 551, Texas Government Code, as amended.

Section 9. This Resolution shall be in force and effect from and after its final passage, and it is so resolved.

PASSED AND APPROVED this 12th day of November 2020.

	Mayor, Connie L. Kacir	
ATTEST:		
Kristi Gilbert, City Secretary		

#### **AGREEMENT**

This Agreement is entered into on the \_\_\_\_\_ day of \_\_\_\_\_ 2020 between the City of Gonzales (hereinafter referred to as the "City" or. the "City Gonzales") and Preservation Gonzales, Inc. (Gonzales County Jail Museum) (herein referred to as "Preservation Gonzales").

WHEREAS, pursuant to state statutes and its home rule charter, the City has adopted hotel occupancy tax on occupants of hotels within the City; and

WHEREAS, the City is required to use such local hotel occupancy taxes for promoting tourism and the convention and hotel industry in the manner set forth in Chapter 351 of the Texas Tax Code; and

WHEREAS, the City Council finds that Preservation Gonzales is eligible for funding according to Chapter 351.101(a)(5) of the Texas Tax Code that states (a) Revenue from the municipal hotel occupancy tax may be used only to promote tourism and the convention and hotel industry, and that use is limited to the following: (5) historical restoration and preservation projects or activities or advertising and conducting solicitations and promotional programs to encourage tourists and convention delegates to visit preserved historic sites or museums; and

WHEREAS, the City Council hereby finds that expending the funds contemplated-in the manner required by the Texas Tax Code is in the best interest of the City and its citizens, and serves a public purpose; and

WHEREAS, Preservation Gonzales, Inc. maintains the Gonzales County Jail Museum; and

NOW, THEREFORE, in consideration of these premises and the mutual covenants and agreements herein set forth, the parties agree as follows:

- 1. The City shall provide funding to Preservation Gonzales in the amount of \$10,000.00 for the budget that runs from October 1, 2020 to September 30, 2021. Preservation Gonzales shall use these funds to make improvements to the facilities and property at the Gonzales County Jail Museum site. City funds will be disbursed quarterly pending receipt of satisfactory quarterly information and is also subject to available funding. Invoices and cancelled checks/credit card receipts must be submitted by Preservation Gonzales, allowing 10 business days for staff to review, confirm or seek further information. Once documentation is approved, staff will forward to the City Finance Department for immediate release of funds.
- 2. Preservation Gonzales shall provide quarterly financial and program information regarding financial position, use of funds, services offered and number of people served at the end of each quarter. Quarters will end December 31st, March 31st, June 30<sup>th</sup> and September 30<sup>th</sup> of each year. Financial reports along with invoices and/or proof of payment shall accompany the financial statements.

- 3. Preservation Gonzales shall be responsible for the acts and omissions of its own officers, directors, employees, agents, assigns and contractors and will indemnify, hold harmless and defend the City of Gonzales regarding any claims, costs, or actions arising from the acts of the Preservation Gonzales.
- 4. This Agreement shall be governed by and construed under the laws of the State of Texas and venue for any cause of action shall be Gonzales County.
- 5. Preservation Gonzales shall refund the City of Gonzales any Hotel Occupancy Tax funds determined by the State Comptroller, the Secretary of State or other state agency to be an unauthorized expenditure under Texas Tax Code Section 351.001.
- 6. Should any term, covenant, or provision of this Agreement be deemed invalid, unlawful, or otherwise improper by any Court of competent jurisdiction, then such term, covenant, or provision shall be reformed and modified to the minimum extent necessary to achieve conformity with applicable law. Said reformation shall be deemed effective as of the original date of this Agreement. Other provisions are not affected.
- 7. This Agreement shall be in effect for a period of one year, period beginning **October 1, 2020** and ending **September 30, 2021**.
- 8. This Agreement shall be binding upon and inure to the benefit of the parties hereto and their respective legal representatives, successors and assigns. Neither the City nor Preservation Gonzales shall assign any duty of this Agreement, excepting those already identified herein, without written consent of the other.
- 9. Should any provisions of this Agreement for any reasons be held to be invalid, illegal, or unenforceable in any respect, such invalidity, illegality, or unenforceability shall not affect any other provision hereof.
- 10. Nothing contained in this Agreement shall be deemed or construed by the paliies hereto or by any third party to create the relationship of principal and agent or of partnership or of joint venture or of any association whatsoever between the parties, it being expressly understood and agreed that no provision contained in this Agreement nor any act or acts of the parties hereto shall be deemed to create any relationship between the parties other than the relationship of independent parties contracting with each other solely for the purpose of effecting the provisions of this Agreement.
- 11. The City reserves the right to request all necessary receipts, invoices and other records the City Manager deems necessary to confirm that Hotel Occupancy Tax expended pursuant to this Agreement were expended for expenses authorized by this law.

Executed	this	day of	, 2020
----------	------	--------	--------

# CITY OF GONZALES

By:			
City Manager, Tim Patek			
Attest:			
Kristi Gilbert, Director of Administrative Services			
		ION GONZALES COUNTY JAIL	•
	Name	Title	Date
	Attest:		

# COUNCIL AGENDA ITEM BRIEFING DATA



## **AGENDA ITEM**

Discuss, Consider and Possible Action on Resolution #2020-114 Authorizing the City Manager to execute an agreement with Gonzales Chapter Daughters of the Republic of Texas for the J.B. Wells House Museum

DATE: November 12, 2020

# **TYPE AGENDA ITEM:**

Resolution

## **BACKGROUND:**

The City is required as per statute to use the local hotel occupancy taxes for promoting tourism and the convention and hotel industry in the City of Gonzales. The City currently has an agreement with the Gonzales Chapter DRT for annual budgeted funding, provided by hotel occupancy taxes, to be used to address the needs of the J.B. Wells House Museum in an effort to maintain its functionality for the purpose of promoting heritage tourism to Gonzales. The agreement is being presented for City Council consideration for the current fiscal year in the amount of \$5,000.00. The disbursement of the funds will be quarterly, beginning December 1, 2020.

# **POLICY CONSIDERATIONS:**

The agreement with the Gonzales Chapter DRT for the operation of the J.B. Wells House Museum will result in an increase in both sales tax revenue and hotel occupancy tax revenue and is an approvable expense as per Chapter 351 of the Texas Tax Code.

# **FISCAL IMPACT:**

The City Council authorized the expenditure of \$5,000.00 for this contract in the Fiscal Year 2020-2021 budget. If approved, the expense for the J.B. Wells House Museum will be funded from the following budgeted line item: 7-811.524 in the Restricted Use Fund. The disbursement of the funds will be quarterly, beginning December 1, 2020.

## **ATTACHMENTS:**

Proposed agreement with the Gonzales Chapter DRT (J.B. Wells House Museum)

# **STAFF RECOMMENDATION:**

Staff respectfully recommends the City Council take the action they deem necessary.

#### **RESOLUTION NO. 2020-114**

A RESOLUTION OF THE CITY COUNCIL OF THE CITY OF GONZALES, TEXAS, AUTHORIZING THE CITY MANAGER TO EXECUTE A CONTRACT WITH THE GONZALES CHAPTER DRT FOR THE HOSTING AND OPERATIONS OF THE J.B. WELLS HOUSE MUSEUM; AND ESTABLISHING AN EFFECTIVE DATE.

**WHEREAS**, pursuant to state statutes and its home rule charter, the City has adopted a municipal hotel occupancy tax on occupants of hotels within the City; and,

**WHEREAS**, the City is required to use such local hotel occupancy taxes for promoting tourism and the convention and hotel industry in the manner set forth in Chapter 351 of the Texas Tax Code; and,

**WHEREAS**, the City Council, on behalf of the City, by contract, may delegate to the Gonzales Chapter DRT, the management or supervision of programs and activities funded with revenue from the hotel occupancy tax (HOT Funds); and,

WHEREAS, the Gonzales Chapter DRT must maintain HOT Funds in a separate account established for that purpose and may not commingle that revenue with any other money; and,

**WHEREAS**, the City may not delegate the management or supervision of its convention and visitor programs and activities funded with HOT Funds other than by contract as provided by law; and,

WHEREAS, the City Council hereby finds that expending the funds contemplated in the manner required by the Texas Tax Code is in the best interest of the City and its citizens, and serves a public purpose.

# NOW, THEREFORE, BE IT RESOLVED BY THE CITY COUNCIL OF THE CITY OF GONZALES, TEXAS:

- Section 1. The recitals contained in the preamble hereof are hereby found to be true, and such recitals are hereby made a part of this Resolution for all purposes and are adopted as a part of the judgment and findings of the City Council.
- Section 2. The City Council of the City of Gonzales hereby authorizes the City Manager to Execute a contract with the Gonzales Chapter DRT for the operations of the J.B. Wells House Museum in the amount of \$5,000.00 for advertising and other costs to be expended in conformance with Texas Tax Code Section 351.001.
- Section 3. The City Council reserves the right to request all necessary receipts, invoices and other records the City Manager deems necessary to confirm that Hotel Occupancy Tax expended pursuant to this Resolution were expended for expenses authorized by this Resolution.
- Section 4. The Gonzales Chapter DRT shall refund the City of Gonzales any Hotel Occupancy Tax funds determined by the State Comptroller, the Secretary of State or other state agency to be an unauthorized expenditure under Texas Tax Code Section 351.001.

Section 5. All resolutions or parts thereof, which are in conflict or inconsistent with any provision of this Resolution are hereby repealed to the extent of such conflict, and the provisions of this Resolution shall be and remain controlling as to the matters resolved herein.

Section 6. This Resolution shall be construed and enforced in accordance with the laws of the State of Texas and the United States of America.

Section 7. If any provision of this Resolution or the application thereof to any person or circumstance shall be held to be invalid, the remainder of this Resolution and the application of such provision to other persons and circumstances shall nevertheless be valid, and the City Council hereby declares that this Resolution would have been enacted without such invalid provision.

Section 8. It is officially found, determined, and declared that the meeting at which this Resolution is adopted was open to the public and public notice of the time, place, and subject matter of the public business to be considered at such meeting, including this Resolution, was given, all as required by Chapter 551, Texas Government Code, as amended.

Section 9. This Resolution shall be in force and effect from and after its final passage, and it is so resolved.

PASSED AND APPROVED this 12th day of November 2020.

	Mayor, Connie L. Kacir	
ATTEST:		
Kristi Gilbert, City Secretary		

#### **AGREEMENT**

This Agreement is entered into on the \_\_\_\_\_ day of \_\_\_\_\_ 2020 between the City of Gonzales (hereinafter referred to as the "City" or "The City of Gonzales") and the Gonzales Chapter Daughters of the Republic of Texas (JB Wells House Museum) (hereinafter referred to as "DRT").

- . WHEREAS, pursuant to state statutes and its home rule charter, the City has adopted hotel occupancy taxes on occupants of hotels within the City; and
  - WHEREAS, the City is required to use such local hotel occupancy taxes for promoting tourism and the convention and hotel industry in the manner set forth in Chapter 351 of the Texas Tax

WHEREAS, the City Council finds that DRT is eligible for funding according to Chapter 351.101(a)(5) of the Texas Tax Code that states (a) Revenue from the municipal hotel occupancy tax may be used only to promote tourism and the convention and hotel industry, and that use is limited to the following: (5) historical restoration and preservation projects or activities or advertising and conducting solicitations and promotional programs to encourage tourists and convention delegates to visit preserved historic sites or museums; and

WHEREAS, the City Council hereby finds that expending the funds contemplated in the manner required by the Texas Tax Code is in the best interest of the City and its citizens, and serves a public purpose; and

WHEREAS, the DRT maintains the JB Wells House Museum; and

Code; and

NOW, THEREFORE, in consideration of these premises and the mutual covenants and agreements herein set forth, the parties agree as follows:

- 1. The City shall provide funding to DRT in the amount of \$5,000.00 for the budget that runs from October 1, 2020 to September 30, 2021. The DRT shall use these funds to make improvements to the facilities and property at the JB Wells House Museum site. City funds will be disbursed quarterly pending receipt of satisfactory quarterly information and is also subject to available funding. Invoices and cancelled checks/credit card receipts must be submitted by the DRT, allowing 10 business days for staff to review, confirm or seek further information. Once documentation is approved, staff will forward to the City Finance Department for immediate release of funds.
- 2. The DRT shall provide quarterly financial and program information regarding financial position, use of funds, services offered and number of people served at the end of each quarter. Quarters will end December 31<sup>st</sup>, March 31<sup>st</sup>, June 30<sup>th</sup> and September 30<sup>th</sup> of each year. **Financial reports along with invoices and/or proof of payment shall accompany the financial statements.**

- 3. The DRT shall be responsible for the acts and omissions of its own officers, directors, employees, agents, assigns and contractors and will indemnify, hold harmless and defend the City of Gonzales regarding any claims, costs, or actions arising from the acts of the DRT.
- 4. This Agreement shall be governed by and construed under the laws of the State of Texas and venue for any cause of action shall be Gonzales County.
- 5. The DRT shall refund the City of Gonzales any Hotel Occupancy Tax funds determined by the State Comptroller, the Secretary of State or other state agency to be an unauthorized expenditure under Texas Tax Code Section 351.001.
- 6. Should any term, covenant, or provision of this Agreeme1it be deemed invalid, unlawful, or otherwise improper by any Court of competent jurisdiction, then such term, covenant, or provision shall be reformed and modified to the minimum extent. necessary to achieve conformity with applicable law. Said reformation shall be deemed effective as of the original date of this Agreement. Other provisions are not affected.
- 7. This Agreement shall be in effect for a period of one year, period beginning October 1, 2020 and ending September 30, 2021.
- 8. This Agreement shall be binding upon and inure to the benefit of the parties hereto and their respective legal representatives, successors and assigns. Neither the City nor the DRT shall assign any duty of this Agreement, excepting those already identified herein, without written consent of the other.
- 9. Should any provisions of this Agreement for any reasons be held to be invalid, illegal, or unenforceable in any respect, such invalidity, illegality, or unenforceability shall not affect any other provision hereof.
- I 0. Nothing contained in this Agreement shall be deemed or construed by the parties hereto or by any third party to create the relationship of principal and agent or of partnership or of joint venture or of any association whatsoever between the parties, it being expressly understood and agreed that no provision contained in this Agreement nor any act or acts of the parties hereto shall be deemed to create any relationship between the parties other than the relationship of independent parties contracting with each other solely for the purpose of effecting the provisions of this Agreement.

11.	The City reserves the right to request all necessary receipts, invoices and other records th
	City Manager deems necessary to confirm that Hotel Occupancy Tax expended pursuant t
	this Agreement were expended for expenses authorized by this law.

Executed	this	day of	,	2020
----------	------	--------	---	------

CITY OF GONZALES
By:City Manager, Tim Patek
City Manager, Tim Patek
Attest:
Kristi Gilbert, Director of
Administrative Services
GONZALES CHAPTER
DAUGHTERS OF THE
REPUBLIC OF TEXAS
(ID WELLS HOUSE
(J.B. WELLS HOUSE
MUSEUM)
By:
Name Title
Attest:

GONZALES CHAPTER DAUGHTERS OF THE REPUBLIC OF TEXAS (JB WELLS HOUSE MUSEUM)

# COUNCIL AGENDA **ITEM BRIEFING DATA**



DATE: November 12, 2020

Resolution

# **TYPE AGENDA ITEM:**

# BACKGROUND:

As part of the 2020-2021 Capital Improvement Program, certain water and wastewater lines have been identified to be replaced. Doucet & Associates, Inc. will act as engineer of record and provide engineering, surveying, construction materials testing (CMT), and project management services for the project. This includes coordinating and providing direction to engineering and surveying staff to prepare construction documents for bidding and construction of the needed improvements and hiring a geotechnical consultant to provide testing of concrete, subgrade, base and paving materials. Doucet & Associates, Inc. will provide project management services including preparation of bid documents, bidding the project, and administering the contract(s) and working with the contractor(s) throughout the construction process.

# **POLICY CONSIDERATIONS:**

# FISCAL IMPACT:

This Agenda Item will expend up to \$100,000.00 for engineering, surveying, CMT and project management services. This fee is included in the CIP budget estimates for the proposed water and wastewater improvement projects for 2021.

# ATTACHMENTS:

Doucet Task Order

# **STAFF RECOMMENDATION:**

Staff respectfully recommends allowing the City Manager to enter into an agreement with Doucet & Associate, Inc. for engineering and project management services for the 2021 Water and Wastewater Improvement Projects.

## **AGENDA ITEM**

Discuss, Consider & Possible Action on Resolution #2020-115 Approving Work Order #67 in the amount of \$100,000 with for Engineering, Surveying and Management of the 2021 Water and Improvement Wastewater **Projects** and Authorizing the City Manager to Execute a Contract.

#### **RESOLUTION NO. 2020-115**

A RESOLUTION OF THE CITY COUNCIL OF THE CITY OF GONZALES, TEXAS, APPROVING WORK ORDER #67 IN THE AMOUNT OF \$100,000 WITH DOUCET & ASSOCIATES FOR ENGINEERING, SURVEYING AND PROJECT MANAGEMENT OF 2021 WATER AND WASTEWATER IMPROVEMENT PROJECTS; AND ESTABLISHING AN EFFECTIVE DATE.

**WHEREAS,** as part of the 2020-2021 Capital Improvement Program that City Council approved, certain water and wastewater facilities have been selected to be reconstructed and repaired; and,

**WHEREAS,** as set forth in the City's Fiscal and Budgetary Policy, recommendations on purchases and contracts over \$50,000 shall be submitted to the Council by the City Manager for Council approval; and,

**WHEREAS**, the pricing for the engineering, surveying, construction materials testing and project management services for the 2020-2021 Water and Wastewater Improvement Projects is \$100,000; and,

**WHEREAS**, the fee is included in the 2020-2021 Capital Improvement Plan budget estimates for the proposed water and wastewater improvement projects; and,

**WHEREAS,** the City Council hereby finds that approval of the work order in the amount of \$100,000 with Doucet & Associates for Engineering, Surveying and Project Management of 2021 Water and Wastewater Improvement Projects is in the best interest of the health, safety and welfare of the citizens of the City of Gonzales.

# NOW, THEREFORE, BE IT RESOLVED BY THE CITY COUNCIL OF THE CITY OF GONZALES, TEXAS:

Section 1. The recitals contained in the preamble hereof are hereby found to be true, and such recitals are hereby made a part of this Resolution for all purposes and are adopted as a part of the judgment and findings of the City Council.

Section 2. The City Council of the City of Gonzales, Texas hereby authorizes approval of Work Order #67 in the amount of \$100,000 with Doucet & Associates for Engineering, Surveying and Project Management of 2021 Water and Wastewater Improvement Projects attached hereto as Exhibit A.

Section 3. All resolutions or parts thereof, which are in conflict or inconsistent with any provision of this Resolution are hereby repealed to the extent of such conflict, and the provisions of this Resolution shall be and remain controlling as to the matters resolved herein.

Section 4. This Resolution shall be construed and enforced in accordance with the laws of the State of Texas and the United States of America.

Section 5. If any provision of this Resolution or the application thereof to any person or circumstance shall be held to be invalid, the remainder of this Resolution and the application of such provision to other persons and circumstances shall nevertheless be valid, and the City Council hereby declares that this Resolution would have been enacted without such invalid provision.

Section 6. It is officially found, determined, and declared that the meeting at which this Resolution is adopted was open to the public and public notice of the time, place, and subject matter of the public business to be considered at such meeting, including this Resolution, was given, all as required by Chapter 551, Texas Government Code, as amended.

Section 7. This Resolution shall be in force and effect from and after its final passage, and it is so resolved.

PASSED AND APPROVED this 12th day of November, 2020.

	Connie Kacir, Mayor	
ATTEST:		
Kristi Gilbert, City Secretary		

#### Attachment **A**

#### Work Order 67

**SERVICES:** Perform Surveying and Engineering services to prepare Plans and Specifications for improvements to the following water and wastewater lines:

- 1. Topographic Survey D&A will perform an on the ground topographic survey of St. Joseph Street, St. Peter Street, Hamilton Street, Benton Street and Klein Street to the extents as described below. The Survey will locate curb & gutter, driveways, sidewalks, and utilities within the limits of the proposed project
- A. D&A will use topographic survey obtained previously, will update and prepare plans
  for the replacement of an 8-inch waterline with a 12-inch waterline from Church Street to
  Robertson Street within the right of way of Sarah DeWitt Drive (US HWY 90-A).
   B. D&A will use topographic survey prepared above of Saint Joseph Street from Cone
  Street north to Carrol Street, and will design and prepare plans for the replacement of an
  existing 8-inch waterline in Saint Joseph Street.
  - C. D&A will use topographic survey prepared above of the 400 block of Saint Peter Street from Saint Louis Street north to Saint Lawrence Street and will design and prepare plans for the replacement of an existing 6-inch wastewater line in Saint Peter Street.
  - D. D&A will use the topographic survey prepared above of 900 block of Hamilton Street between Jones Street north to Espinosa Street, and will design and prepare plans for the replacement of an existing 8-inch wastewater line in Hamilton Street.
  - E. D&A will use the topographic survey prepared above of Benton Street from Capes Street to 150 feet north of Bates Street, and will design and prepare plans for the replacement of an existing 8-inch wastewater line in Benton Street.
  - F. D&A will use the topographic survey prepared above of Klein Street from Saint Andrew Street north of School Street and will design and prepare plans for the replacement of an existing 8-inch wastewater line in Klein Street.
- 3. Bidding Phase Services D&A will prepare bid documents, advertisement for bids, and will administer the bidding process including opening and evaluating bids.
- 4. Construction Phase Services D&A will administer the contract and provide construction observation services.
- 5. Construction Materials Testing. D&A will contract with TSI Labs of Victoria to provide construction materials testing for the projects.
- 6. Reimbursable Expenses

**SCHEDULE:** D&A will work with client to establish an appropriate schedule for this work.

**PAYMENT:** D&A will perform the above described services for the fees listed below.

1.	Topographic Survey		Lump Sum	\$ 20,000.00
2.	Prepare Construction Documents	s - Sarah DeWit	tt Lump Sum	\$ 6,500.00
	_	- St. Joseph	Lump Sum	\$20,000.00
		- St. Peter	Lump Sum	\$ 5,500.00
		- Hamilton	Lump Sum	\$ 5,000.00
		- Benton	Lump Sum	\$ 5,000.00
		- Klein	Lump Sum	\$ 6,000.00
	Construction Document Total			\$ 48,000.00
3.	Bidding Phase Services		Lump Sum	\$ 5,500.00
4.	Construction Phase Services		Lump Sum	\$ 14,000.00
<b>5.</b>	Construction Materials Testing		at Cost	\$ 12,000.00
6.	Reimbursable Expenses		at Cost	\$ 500.00
				<b>\$ 100,000.00</b>

# COUNCIL AGENDA ITEM BRIEFING DATA



## **AGENDA ITEM**

Discuss, Consider & Possible Action Approving Resolution #2020-116 Authorizing the City Manager to Execute a Professional Services Agreement with Tank Industry Consultants for Professional Services Associated with the Rehabilitation of Tank No. 1.

DATE: November 12, 2020

# **TYPE AGENDA ITEM:**

Resolution

## **BACKGROUND:**

On October 8, 2020 the City Council awarded the bid for cleaning and repainting of Tank #1, an 850,000 gallon steel ground storage tank. The project will require professional services for inspection and monitoring of the project. Tank Industry Consultants has provided a proposal for the services in an <u>estimated</u> amount of \$130,306. Since this is an estimate, staff is requesting approval in an amount not to exceed \$135,000.

# **POLICY CONSIDERATIONS:**

This is consistent with what has been done in the past.

# **FISCAL IMPACT:**

The bid for the Tank #1 rehabilitation was awarded in the amount of \$467,300. Funding for the inspection and monitoring of the project in the amount of \$135,000 was approved in the Capital Improvement Plan for the Fiscal Year 2020-2021 and will come from the 2019 Certificate of Obligation issuance.

# **ATTACHMENTS:**

Agreement

Tank Industry Consultants Proposal

# **STAFF RECOMMENDATION:**

Staff respectfully recommends City Council approve the agreement Tank Industry Consultants.

#### **RESOLUTION NO. 2020-116**

A RESOLUTION OF THE CITY COUNCIL OF THE CITY OF GONZALES, TEXAS AUTHORIZING THE CITY MANAGER TO EXECUTE A PROFESSIONAL SERVICES AGREEMENT WITH TANK INDUSTRY CONSULTANTS FOR PROFESSIONAL SERVICES ASSOCIATED WITH THE REHABILITATION OF TANK NO. 1; AND ESTABLISHING AN EFFECTIVE DATE.

**WHEREAS**, the Capital Improvement Plan for Fiscal Year Budget 2020-2021 which will be funded by the 2019 Certificate of Obligation issuance included the cleaning and repainting to the 850,000 Gallon Steel Ground Storage Tank, "Water Tank #1" to be competitively bid as per Chapter 252 of the Local Government Code; and,

**WHEREAS**, at their October 8, 2020 meeting, the City Council awarded the contract to Tankez Coatings in the amount of \$467,300; and,

**WHEREAS**, it is necessary to retain the services of a consultant for professional services for inspection and monitoring of the project; and,

**WHEREAS**, the City Council finds that entering into an agreement for professional services with Tank Industry Consultants is in the best interest of the City and its citizens and will further promote the public health, safety, and general welfare of the City.

# NOW THEREFORE BE IT RESOLVED BY THE CITY COUNCIL OF THE CITY OF GONZALES, TEXAS:

- Section 1. The recitals contained in the preamble hereof are hereby found to be true, and such recitals are hereby made a part of this Resolution for all purposes and are adopted as a part of the judgment and findings of the City Council.
- Section 2. The City Council of the City of Gonzales hereby authorizes the City Manager to execute a professional services agreement with Tank Industry Consultants attached as Exhibit "A", in an amount not to exceed \$135,000.
- Section 3. All resolutions or parts thereof, which are in conflict or inconsistent with any provision of this Resolution are hereby repealed to the extent of such conflict, and the provisions of this Resolution shall be and remain controlling as to the matters resolved herein.
- Section 4. This Resolution shall be construed and enforced in accordance with the laws of the State of Texas and the United States of America.
- Section 5. If any provision of this Resolution or the application thereof to any person or circumstance shall be held to be invalid, the remainder of this Resolution and the application of such provision to other persons and circumstances shall nevertheless be valid, and the City Council hereby declares that this Resolution would have been enacted without such invalid provision.

Section 6. It is officially found, determined, and declared that the meeting at which this Resolution is adopted was open to the public and public notice of the time, place, and subject matter of the public business to be considered at such meeting, including this Resolution, was given, all as required by Chapter 551, Texas Government Code, as amended.

Section 7. This Resolution shall be in force and effect from and after its final passage, and it is so resolved.

# PASSED AND APPROVED this 12<sup>th</sup> day of November 2020 Mayor, Connie L. Kacir ATTEST: Kristi Gilbert, City Secretary

## <u>CITY OF GONZALES</u> STANDARD PROFESSIONAL SERVICES AGREEMENT

THE STATE OF TEXAS §

§

GONZALES COUNTY §

This Professional Services Agreement ("Agreement") is made and entered by and between the City of Gonzales, Texas, (the "City") a home rule municipality organized and existing under the laws of the State of Texas, and Tank Industry Consultants ("Professional").

**Section 1. <u>Duration</u>.** This Agreement shall become effective upon execution by the City and shall remain in effect until satisfactory completion of the Scope of Work unless terminated as provided for in this Agreement.

#### Section 2. Scope of Work.

- (A) Professional shall perform the Services as more particularly described in the Scope of Work attached hereto as Exhibit "A". The work as described in the Scope of Work constitutes the "Project". Unless otherwise provided in the Scope of Work, the anticipated submittal of all Project deliverables is immediately upon completion of the Project.
- (B) The Quality of Services provided under this Agreement shall be performed with the professional skill and care ordinarily provided by competent Professionals practicing in the same or similar locality and under the same or similar circumstances and professional license, and as expeditiously as is prudent considering the ordinary professional skill and care of a competent Professional holding the same professional license.
- (C) The Professional shall perform its Services for the Project in compliance with all statutory, regulatory and contractual requirements now or hereafter in effect as may be applicable to the rights and obligations set forth in the Agreement.
- (D) The Professional may rely upon the accuracy of reports and surveys provided to it by the City except when defects should have been apparent to a reasonably competent professional or when it has actual notice of any defects in the reports and surveys.

#### Section 3. Compensation.

- (A) The Professional shall be paid in the manner set forth in Exhibit "B" and as provided herein.
- (B) *Billing Period:* The Professional may submit monthly, or less frequently, an invoice for payment based on the estimated completion of the described tasks and approved work schedule. Subject to Chapter 2251, Texas Government Code (the "Prompt Payment Act"), payment is due within thirty (30) days of the City's receipt of the Professional's invoice. Interest on overdue

payments shall be calculated in accordance with the Prompt Payment Act.

(C) Reimbursable Expenses: Any and all reimbursable expenses related to the Project shall be included in the scope of services (Exhibit A) and accounted for in the total contract amount in Exhibit "B". If these items are not specifically accounted for in Exhibit A they shall be considered subsidiary to the total contract amount.

#### Section 4. Changes to the Project Work; Additional Work.

- (A) Changes to Work: Professional shall make such revisions to any work that has been completed as are necessary to correct any errors or omissions as may appear in such work. If the City finds it necessary to make changes to previously satisfactorily completed work or parts thereof, the Professional shall make such revisions if requested and as directed by the City and such services will be considered as additional work and paid for as specified under following paragraph.
- (B) Additional Work: The City retains the right to make changes to the Scope of Work at any time by a written order. Work that is clearly not within the general description of the Scope of Work and does not otherwise constitute special services under this Agreement must be approved in writing by the City by supplemental agreement before the additional work is undertaken by the Professional. If the Professional is of the opinion that any work is beyond that contemplated in this Agreement and the Scope of Work governing the project and therefore constitutes additional work, the Professional shall promptly notify the City of that opinion, in writing. If the City agrees that such work does constitute additional work, then the City and the Professional shall execute a supplemental agreement for the additional work and the City shall compensate the Professional for the additional work on the basis of the rates contained in the Scope of Work. If the changes deduct from the extent of the Scope of Work, the contract sum shall be adjusted accordingly. All such changes shall be executed under the conditions of the original Agreement. Any work undertaken by Professional not previously approved as additional work shall be at risk of the Professional.

#### Section 5. Time of Completion.

The prompt completion of the services under the Scope of Work is critical to the City. Unnecessary delays in providing services under a Scope of Work shall be grounds for dismissal of the Professional and termination of this Agreement without any or further liability to the City other than a prorated payment for necessary, timely, and conforming work done by Professional prior to the time of termination. The Scope of Work shall provide, in either calendar days or by providing a final date, a time of completion prior to which the Professional shall have completed all tasks and services described in the Scope of Work.

#### Section 6. <u>Insurance</u>.

Before commencing work under this Agreement, Professional shall obtain and maintain the liability insurance provided for in attached Exhibit C throughout the term of this Agreement and

thereafter as required herein.

In addition to the insurance provided for in Exhibit C, Professional shall maintain the following limits and types of insurance:

Professional Liability Insurance: professional errors and omissions liability insurance with limits of liability not less than \$1,000,000 per occurrence covering all work performed by the Professional, its employees, sub-contractors, or independent contractors. If this coverage can only be obtained on a "claims made" basis, the certificate of insurance must clearly state coverage is on a "claims made" basis and coverage must remain in effect for at least two years after final payment with the Professional continuing to furnish the City certificates of insurance.

Workers Compensation Insurance: The Professional shall carry and maintain during the term of this Agreement, workers compensation and employer's liability insurance meeting the requirements of the State of Texas on all the Professional's employees carrying out the work involved in this contract.

General Liability Insurance: The Professional shall carry and maintain during the term of this Agreement, general liability insurance on a per occurrence basis with limits of liability not less than \$1,000,000 for each occurrence and for fire damage. For Bodily Injury and Property Damage, coverage shall be no less than \$1,000,000. As a minimum, coverage for Premises, Operations, Products and Completed Operations shall be \$1,000,000. This coverage shall protect the public or any person from injury or property damages sustained by reason of the Professional or its employees carrying out the work involved in this Agreement. The general aggregate shall be no less than \$1,000,000.

Automobile Liability Insurance: Professional shall carry and maintain during the term of this Agreement, automobile liability insurance with either a combined limit of at least \$1,000,000 per occurrence for bodily injury and property damage or split limits of at least \$1,000,000 for bodily injury per person per occurrence and \$1,000,000 for property damage per occurrence. Coverage shall include all owned, hired, and non-owned motor vehicles used in the performance of this contract by the Professional or its employees.

Cyber Security Liability Insurance: Professional shall carry and maintain during the term of this Agreement, cyber security liability insurance on a per occurrence basis with limits of liability of not less than \$1,000,000 for each occurrence, covering any such unauthorized disclosure of Protected Information caused by a defect or failure of the Software or any electronic communication system maintained or controlled by Professional.

Subcontractor: In the case of any work sublet, the Professional shall require subcontractor and independent contractors working under the direction of either the Professional or a subcontractor to carry and maintain the same workers compensation and liability insurance required of the Professional.

Qualifying Insurance: The insurance required by this Agreement shall be written by non-assessable insurance company licensed to do business in the State of Texas and currently rated "B+" or better by the A.M. Best Companies. All policies shall be written on a "per occurrence basis" and not a "claims made" form. The City shall be named as an "additional insured" except for the Professional Liability policy. Evidence of such insurance shall be attached as Exhibit "C".

#### Section 7. Miscellaneous Provisions.

- (A) Subletting. The Professional shall not sublet or transfer any portion of the work under this Agreement or any Scope of Work issued pursuant to this Agreement unless specifically approved in writing by the City, which approval shall not be unreasonably withheld. Subcontractors shall comply with all provisions of this Agreement and the applicable Scope of Work. The approval or acquiescence of the City in the subletting of any work shall not relieve the Professional of any responsibility for work done by such subcontractor.
- (B) Ownership of Documents. Upon completion or termination of this Agreement, all documents prepared by the Professional or furnished to the Professional by the City shall be delivered to and become the property of the City. All drawings, charts, calculations, plans, specifications and other data, including electronic files and raw data, prepared under or pursuant to this Agreement shall be made available, upon request, to the City without restriction or limitation on the further use of such materials PROVIDED, HOWEVER, THAT SUCH MATERIALS ARE NOT INTENDED OR REPRESENTED TO BE SUITABLE FOR REUSE BY THE CITY OR OTHERS. ANY REUSE WITHOUT PRIOR VERIFICATION OR ADAPTATION BY THE PROFESSIONAL FOR THE SPECIFIC PURPOSE INTENDED WILL BE AT THE CITY'S SOLE RISK AND WITHOUT LIABILITY TO THE PROFESSIONAL. Where applicable, Professional shall retain all pre-existing proprietary rights in the materials provided to the City but shall grant to the City a non-exclusive, perpetual, royalty-free license to use such proprietary information solely for the purposes for which the information was provided. The Professional may, at Professional's expense, have copies made of the documents or any other data furnished to the City under or pursuant to this Agreement. The Professional may utilize all of its work product and deliverables for archival, marketing and promotional purposes.
- (C) *Professional's Seal*. To the extent that the Professional has a professional seal it shall be placed on all documents and data furnished by the Professional to the City and shall remain as placed in all iterations and uses of the documents and data. All work and services provided under this Agreement will be performed in a good and workmanlike fashion and shall conform to the accepted standards and practices of the Professional's industry. The plans, specifications and data provided by Professional shall be adequate and sufficient to enable those performing the actual work to perform the work as and within the time contemplated by the City and Professional. The City acknowledges that Professional has no control over the methods or means of work nor the costs of labor, materials or equipment. Unless otherwise agreed in writing, any estimates of costs by the Professional are for informational purposes only and are not guarantees.
- (D) Compliance with Laws. The Professional shall comply with all federal, state and local laws,

statutes, ordinances, rules and regulations, and the orders and decrees of any courts, administrative, or regulatory bodies in any matter affecting the performance of this Agreement, including, without limitation, worker's compensation laws, minimum and maximum salary and wage statutes and regulations, and licensing laws and regulations. When required, the Professional shall furnish the City with satisfactory proof of compliance.

- (E) *Independent Contractor*. Professional acknowledges that Professional is an independent contractor of the City and is not an employee, agent, official or representative of the City. Professional shall not represent, either expressly or through implication, that Professional is an employee, agent, official or representative of the City. Income taxes, self-employment taxes, social security taxes and the like are the sole responsibility of the Professional.
- (F) *Non-Collusion*. Professional represents and warrants that Professional has not given, made, promised or paid, nor offered to give, make, promise or pay any gift, bonus, commission, money or other consideration to any person as an inducement to or in order to obtain the work to be provided to the City under this Agreement. Professional further agrees that Professional shall not accept any gift, bonus, commission, money, or other consideration from any person (other than from the City pursuant to this Agreement) for any of the services performed by Professional under or related to this Agreement. If any such gift, bonus, commission, money, or other consideration is received by or offered to Professional, Professional shall immediately report that fact to the City and, at the sole option of the City, the City may elect to accept the consideration for itself or to take the value of such consideration as a credit against the compensation otherwise owing to Professional under or pursuant to this Agreement.
- (G) Force Majeure. If the performance of any covenant or obligation to be performed hereunder by any party is delayed as a result of circumstances which are beyond the reasonable control of such party (which circumstances may include, without limitation, pending litigation, acts of God, war, acts of civil disobedience, fire or other casualty, shortage of materials, adverse weather conditions [such as, by way of illustration and not of limitation, severe rain storms or below freezing temperatures, or tornados] labor action, strikes or similar acts, moratoriums or regulations or actions by governmental authorities), the time for such performance shall be extended by the amount of time of such delay, but no longer than the amount of time reasonably occasioned by the delay. The party claiming delay of performance as a result of any of the foregoing force majeure events shall deliver written notice of the commencement of any such delay resulting from such force majeure event not later than seven (7) days after the claiming party becomes aware of the same, and if the claiming party fails to so notify the other party of the occurrence of a force majeure event causing such delay and the other party shall not otherwise be aware of such force majeure event, the claiming party shall not be entitled to avail itself of the provisions for the extension of performance contained in this subsection.
- (H) In the case of any conflicts between the terms of this Agreement and wording contained within the Scope of Services, this Agreement shall govern. The Scope of Services is intended to detail the technical scope of services, fee schedule, and contract time only and shall not dictate Agreement terms.

#### **Section 8. Termination.**

- (A) This Agreement may be terminated:
  - (1) By the mutual agreement and consent of both Professional and City;
- (2) By either party, upon the failure of the other party to fulfill its obligations as set forth in either this Agreement or a Scope of Work issued under this Agreement;
- (3) By the City, immediately upon notice in writing to the Professional, as consequence of the failure of Professional to perform the services contemplated by this Agreement in a timely or satisfactory manner;
- (4) By the City, at will and without cause upon not less than thirty (30) days written notice to the Professional.
- (B) If the City terminates this Agreement pursuant to Section 5 or subsection 8(A)(2) or (3), above, the Professional shall not be entitled to any fees or reimbursable expenses other than the fees and reimbursable expenses then due and payable as of the time of termination and only then for those services that have been timely and adequately performed by the Professional considering the actual costs incurred by the Professional in performing work to date of termination, the value of the work that is nonetheless usable to the City, the cost to the City of employing another Professional to complete the work required and the time required to do so, and other factors that affect the value to the City of the work performed at time of termination. In the event of termination that is not the fault of the Professional, the Professional shall be compensated for all basic, special, and additional services actually performed prior to termination, together with any reimbursable expenses then due.

Section 9. Indemnification. Professional shall indemnify, defend and hold harmless the City of Gonzales, Texas and its officials, employees and agents (collectively referred to as "Indemnitees") and each of them from and against all loss, costs, penalties, fines, damages, claims, expenses (including reasonable attorney's fees) or liabilities (collectively referred to as "Liabilities") by reason of any injury to or death of any person or damage to or destruction or loss of any property arising out of, resulting from, or in connection with (i) the performance or non-performance of Services contemplated by this Agreement but only to the extent caused by the negligent acts, errors or omissions, intentional torts, intellectual property infringement, or a failure to pay a sub-contractor or supplier committed by Professional or Professional's agent, consultant under contract, or another entity over which Professional exercises control (whether active or passive) of Professional or its employees, agents or sub-contractors (collectively referred to as "Professional") (ii) the failure of Professional to comply with any of the paragraphs herein or the failure of Professional to conform to statutes, ordinances, or other regulations or requirements of any governmental authority, federal, state or local, in connection with the performance of this Agreement. Professional expressly agrees to indemnify and hold harmless the Indemnitees, or any one of them, from and against all liabilities which may be asserted by an employee or former employee of Professional, or any of its sub-contractors, as provided above, for which Professional's liability to such employee or

former employee would otherwise be limited to payments under State Workers' Compensation or similar laws. Nothing herein shall require Professional to indemnify, defend, or hold harmless any Indemnitee for the Indemnitee's own negligence or willful misconduct. Any and all indemnity provided for in this Agreement shall survive the expiration of this Agreement and the discharge of all other obligations owed by the parties to each other hereunder and shall apply prospectively not only during the term of this Agreement but thereafter so long as any liability could be asserted in regard to any acts or omissions of Professional in performing Services under this Agreement.

For Professional Liability Claims, Professional shall be liable for reasonable defense costs incurred by Indemnitees but only after final adjudication and to the extent and percent that Professional or Professional's agents are found negligent or otherwise at fault. As used in this Agreement, final adjudication includes any negotiated settlement and release of claims, without limitation as to when a negotiated settlement and release of claims occurs.

Section 10. Notices. Any notice required or desired to be given from one party to the other party to this Agreement shall be in writing and shall be given and shall be deemed to have been served and received (whether actually received or not) if (i) delivered in person to the address set forth below; (ii) deposited in an official depository under the regular care and custody of the United States Postal Service located within the confines of the United States of America and sent by certified mail, return receipt requested, and addressed to such party at the address hereinafter specified; or (iii) delivered to such party by courier receipted delivery. Either party may designate another address within the confines of the continental United States of America for notice, but until written notice of such change is actually received by the other party, the last address of such party designated for notice shall remain such party's address for notice.

**Section 11.** No Assignment. Neither party shall have the right to assign that party's interest in this Agreement without the prior written consent of the other party.

**Section 12.** Severability. If any term or provision of this Agreement is held to be illegal, invalid or unenforceable, the legality, validity or enforceability of the remaining terms or provisions of this Agreement shall not be affected thereby, and in lieu of each such illegal, invalid or unenforceable term or provision, there shall be added automatically to this Agreement a legal, valid or enforceable term or provision as similar as possible to the term or provision declared illegal, invalid or unenforceable.

**Section 13.** Waiver. Either City or the Professional shall have the right to waive any requirement contained in this Agreement that is intended for the waiving party's benefit, but, except as otherwise provided herein, such waiver shall be effective only if in writing executed by the party for whose benefit such requirement is intended. No waiver of any breach or violation of any term of this Agreement shall be deemed or construed to constitute a waiver of any other breach or violation, whether concurrent or subsequent, and whether of the same or of a different type of breach or violation.

- **Section 14.** Governing Law; Venue. This Agreement and all of the transactions contemplated herein shall be governed by and construed in accordance with the laws of the State of Texas. The provisions and obligations of this Agreement are performable in Gonzales County, Texas such that exclusive venue for any action arising out of this Agreement shall be in Gonzales County, Texas.
- **Section 15.** Paragraph Headings; Construction. The paragraph headings contained in this Agreement are for convenience only and shall in no way enlarge or limit the scope or meaning of the various and several paragraphs hereof. Both parties have participated in the negotiation and preparation of this Agreement and this Agreement shall not be construed either more or less strongly against or for either party.
- **Section 16.** <u>Binding Effect.</u> Except as limited herein, the terms and provisions of this Agreement shall be binding upon and inure to the benefit of the parties hereto and their respective heirs, devisees, personal and legal representatives, successors and assigns.
- **Section 17.** Gender. Within this Agreement, words of any gender shall be held and construed to include any other gender, and words in the singular number shall be held and construed to include the plural, unless the context otherwise requires.
- **Section 18.** Counterparts. This Agreement may be executed in multiple counterparts, each of which shall be deemed an original, and all of which shall constitute but one and the same instrument.
- **Section 19.** Exhibits. All exhibits to this Agreement are incorporated herein by reference for all purposes wherever reference is made to the same.
- **Section 20.** Entire Agreement. It is understood and agreed that this Agreement contains the entire agreement between the parties and supersedes any and all prior agreements, arrangements or understandings between the parties relating to the subject matter. No oral understandings, statements, promises or inducements contrary to the terms of this Agreement exist. This Agreement cannot be changed or terminated orally.
- **Section 21.** Relationship of Parties. Nothing contained in this Agreement shall be deemed or construed by the parties hereto or by any third party to create the relationship of principal and agent or of partnership or of joint venture or of any association whatsoever between the parties, it being expressly understood and agreed that no provision contained in this Agreement nor any act or acts of the parties hereto shall be deemed to create any relationship between the parties other than the relationship of independent parties contracting with each other solely for the purpose of effecting the provisions of this Agreement.
- **Section 22.** Right To Audit. City shall have the right to examine and audit the books and records of Professional with regards to the work described in Exhibit A, or any subsequent changes, at any reasonable time upon reasonable notice. Such books and records will be maintained in accordance with generally accepted principles of accounting and will be adequate to enable determination of: (1) the substantiation and accuracy of any payments required to be made under this Agreement; and (2)

compliance with the provisions of this Agreement.

- **Dispute Resolution.** In accordance with the provisions of Subchapter I, Chapter 271, TEX. LOCAL GOV'T CODE, the parties agree that, prior to instituting any lawsuit or other proceeding arising from a dispute under this agreement, the parties will first attempt to resolve the dispute by taking the following steps: (1) A written notice substantially describing the nature of the dispute shall be delivered by the dissatisfied party to the other party, which notice shall request a written response to be delivered to the dissatisfied party not less than 5 days after receipt of the notice of dispute. (2) If the response does not reasonably resolve the dispute, in the opinion of the dissatisfied party, the dissatisfied party shall give notice to that effect to the other party whereupon each party shall appoint a person having authority over the activities of the respective parties who shall promptly meet, in person, in an effort to resolve the dispute. (3) If those persons cannot or do not resolve the dispute, then the parties shall each appoint a person from the highest tier of managerial responsibility within each respective party, who shall then promptly meet, in person, in an effort to resolve the dispute.
- **24.** <u>Disclosure of Business Relationships/Affiliations; Conflict of Interest Questionnaire.</u> Professional represents that it is in compliance with the applicable filing and disclosure requirements of Chapter 176 of the Texas Local Government Code and Chapter 2252 of the Texas Government Code.
- **Certificate of Interested Parties (TEC Form 1295)**. For contracts needing City Council approval, or any subsequent changes thereto requiring City Council approval, the City may not accept or enter into a contract until it has received from the Consultant a completed, signed, and notarized TEC Form 1295 complete with a certificate number assigned by the Texas Ethics Commission ("TEC"), pursuant to Texas Government Code § 2252.908 and the rules promulgated thereunder by the TEC. The Consultant understands that failure to provide said form complete with a certificate number assigned by the TEC may prohibit the City from entering into this Agreement. Pursuant to the rules prescribed by the TEC, the TEC Form 1295 must be completed online through the TEC's website, assigned a certificate number, printed, signed and notarized, and provided to the City. The TEC Form 1295 must be provided to the City prior to the award of the contract. The City does not have the ability to verify the information included in a TEC Form 1295, and does not have an obligation or undertake responsibility for advising Consultant with respect to the proper completion of the TEC Form 1295.
- **Texas Government Code Mandatory Provision**. The City of Gonzales may not enter into a contract with a company for goods and services unless the contract contains a written verification from the company that it; (i) does not boycott Israel; and (ii) will not boycott Israel during the term of the contract. (Texas Government Code, Chapter 2271) by accepting this rider, the Consultant hereby verifies that it does not boycott Israel, and agrees that, during the term of this agreement, will not boycott Israel as that term is defined in the Texas Government Code, Section 808.001, as amended. Further, the Consultant hereby certifies that it is not a company identified under Texas Government Code, Section 2252.152 as a company engaged in business with Iran, Sudan, or Foreign Terrorist Organizations.

<b>EXECUTED,</b> by the City on this the	day of	, 20
CITY:	PROFESSIONAL:	
By:	By:	
Name:	Name:	
Title:	Title:	
ADDRESS FOR NOTICE:		
<u>CITY</u>	<u>PROFESSIONAL</u>	
City of Gonzales		
Attn: Tim Patek, City Manager	Attn:	
820 St. Joseph St.		
Gonzales, TX 78629		_
with a copy to:		
Denton Navarro Rocha Bernal & Zech, P.O Attn: Gonzales City Attorney 2517 North Main	C.	
San Antonio, Texas 78212-4685		

Exhibit "A"

Scope of Services

#### Exhibit "B"

#### Compensation

The fees for the construction phase services will be billed on a time and expenses basis from the rate structure in effect at the time the services are performed. The contractors' construction methodology and work force allotment will be the overall determining factor for inspection hours and costs for this project. Based on our experience with similar projects we <u>estimate</u> the following:

#### Resident Project Representation\*:

14 weeks @ 55 hrs./wk. @ approximately \$7,204/week \$100,856

Mobilization/Demobilization:\$3,000Contract Administration/Project Management:\$18,200Cost per Meeting Attended:\$2,500Subcontract Laboratory Analysis:\$2,500

Present AWWA Standards recommend that all water tank construction and painting projects have a bonded warranty following the project completion date. Approximately eleven months after the completion of the tank construction or rehabilitation project, TIC will perform a First Anniversary Evaluation. This evaluation focuses on the contractor's compliance with the project specifications and drawings, and the coating condition.

The fee for this evaluation will be \$3,250.

<sup>\*</sup>A minimal amount of time may be charged for the field technician's preparation of documentation in addition to on-site time.

# Exhibit "C"

## Evidence of Insurance



7740 West New York Street Indianapolis, Indiana 46214 317 / 271-3100 - Phone 317 / 271-3300 - FAX

Pittsburgh, Pennsylvania 412 / 262-1586

El Paso, Texas 915 / 790-0790

San Luis Obispo, California 805 / 538-4206



March 5, 2020

Ryan Wilkerson, Water/Wastewater Plant Director City of Gonzales 111 St. Michael St. Gonzales, Texas 78629

RE: Professional Services Associated with the Rehabilitation of Tank No. 1, an 850,000 Gallon Steel Ground Water Storage Tank TIC Project # S1694.002

Dear Mr. Wilkerson:

TIC's recent evaluation of Tank No. 1 included a recommendation for repainting of the tank within the next two years. To allow you to plan and budget for this rehabilitation, we are pleased to offer this proposal inspection services related to the rehabilitation of Tank No. 1. We now understand that you plan to rehabilitate Tank No. 1 in the fall of 2021.

# **EVALUATION**

Tank Industry Consultants completed the evaluation of the tank on November 30 and December 15, 2018.

# PREPARATION OF SPECIFICATIONS

Tank Industry Consultants is working on the technical detail specifications now.

# CONSTRUCTION PHASE SERVICES

Resident Project Representation: The resident observation of the contractor's workmanship is the <u>most</u> important part of this project. The best-written, most thorough specifications do not assure the project is completed correctly. TIC's technicians are experienced in tank repair, painting, and erection. They are not only familiar with proper coating application techniques, but also with the underlying reasons for tank painting standards. In addition, our entire staff of civil, structural, chemical, and mechanical engineers and support personnel, including our NACE Certified Field Services Manager, Field Supervisors, and Contract Administrator are available for supplemental technical support for any special problems that might occur.

**Daily Progress Reports:** TIC's technician will furnish the City of Gonzales and the contractor with a written report for each day's evaluation. The reports will address, at a minimum, the following items:

- Temperature of steel
- Weather conditions
  - o Temperature
  - o Wind velocity and direction
  - o Relative humidity
  - o Dew point
- Location and quality of work performed and compliance with the project documents
- Paint batch numbers
- Surface profile
- Wet and dry film thickness readings
- Calibration record of dry mil thickness gauge
- Measure of the paint cure
- Number of men and equipment on the job
- Recommendations made
- Estimated completion date
- Other pertinent data as required or requested

The following equipment (at a minimum) will be utilized by TIC to monitor the work:

- SSPC-Vis 1 Visual blasting standards
- NACE Visual Standard TM-01-70 (available)
- AWWA Standards D100-11 and D102-17
- Testex Press-O-Film Profile Measurement System
- Surface Contamination Detection Device [soluble salts] (if required)
- Wet Film Thickness Gauge (observe applicator's use)
- Dry Film Thickness Gauge
- Certified Thickness Calibration Standards
- Steel Temperature Gauges
- Sling Psychrometer and Psychometric Tables
- Wet Sponge Holiday Detector [low voltage] (if required by TIC personnel)
- Adhesive Force Measurement Device (if required)
- Tooke Gage (if required)

Atmospheric Conditions and Contaminants: Coatings are very sensitive to atmospheric conditions. Humidity, dew point, air, and steel temperatures must all be within acceptable ranges during application and curing for coating systems to achieve maximum life. Evidence of the application of the coating under adverse atmospheric conditions may be a premature failure two or three years later.

In some environments, there is also the problem of contaminants being deposited on the steel and between coats of paint. Even small traces of contaminants beneath a coating system have been found to cause premature coating failure.

**Coating System Integrity:** Numerous other situations may occur that can significantly reduce the life of the coating system. Causes for premature coating failure such as contaminants in the abrasive or on the steel, rust film forming on steel before priming, and improper surface profile cannot be found by an inexperienced technician. All of these situations require an experienced technician to identify not only the problems, but to make constructive suggestions to correct them. Our technicians will also observe a low-voltage holiday detection test on interior surfaces, including the roof. Proper evaluation cannot be

performed using binoculars and telephoto lenses. Our field technicians evaluate cleaned and painted surfaces "up close," not just the ones next to ladders and platforms.

**Proactive Participation:** TIC's technicians utilize their knowledge and experience to be proactive. Our technicians anticipate potential problems and offer recommendations/guidance to the contractor to help avoid these problems. This helps to reduce the project length, thus minimizing evaluation time and costs, and returns the tank to service in the least possible time.

The ability of a coating system to achieve its anticipated service life is directly proportional to the quality of the workmanship during application. Therefore, money spent on resident observation will be paid back in a longer lasting coating system.

**Environmental Impact:** TIC is very concerned about the environmental impact of the tank rehabilitation project we are involved in and is dedicated to complying with environmental regulations. If required, we will have TCLP tests be performed on the contractor on the blasting debris to determine if it is hazardous and requires special handling and disposal. Soil samples will be taken from carefully plotted locations on and around the tank site prior to the start of the cleaning and painting project. This testing will provide background samples that can be tested and compared with samples taken from the same locations at the project's conclusion. This before and after sampling and testing will help to gauge the impact the project had on the environment and neighboring property and will help protect The City of Gonzales from claims for pollution which existed before the project started. If requested, TIC will have a qualified laboratory perform the laboratory analysis. The actual cost of laboratory analysis will be determined by the number of samples that will be required.

**Contract Administration:** Once a tank rehabilitation project begins, TIC will be available to consult with and advise The City of Gonzales concerning any portion of the tank rehabilitation and repainting project. Included with this proposal as Exhibit A is a listing of Contract Administration services typically performed by TIC. Some of the contract administration could include:

- Consultation on adequacy and compliance with the project specifications
- Specification interpretation
- Attend the pre-construction and subsequent meetings—supplying typed meeting notes
- Review all contractors' submittals and shop drawings
- Review construction schedule
- Review and approval of materials
- Prepare and assist in the negotiations of change orders and supplemental agreements
- Review and approval of payment requests
- Dispute settlement
- Public relations

The fees for the construction phase services will be billed on a time and expenses basis from the rate structure in effect at the time the services are performed. The contractors' construction methodology and work force allotment will be the overall determining factor for inspection hours and costs for this project. Based on our experience with similar projects we *estimate* the following:

Resident Project Representation\*:

14 weeks @ 55 hrs./wk. @ approximately \$7,204/week \$100,856

Mobilization/Demobilization:\$3,000Contract Administration/Project Management:\$18,200Cost per Meeting Attended:\$2,500Subcontract Laboratory Analysis:\$2,500

## ANNIVERSARY EVALUATION

Present AWWA Standards recommend that all water tank construction and painting projects have a bonded warranty following the project completion date. Approximately eleven months after the completion of the tank construction or rehabilitation project, TIC will perform a First Anniversary Evaluation. This evaluation focuses on the contractor's compliance with the project specifications and drawings, and the coating condition.

The fee for this evaluation will be \$3,250.

To proceed with this project, please sign the two copies of the enclosed Standard Agreement and forward one original to us. After receipt of this agreement, TIC will contact you to schedule the field work portion of this project.

We look forward to working with you on this project. If you have any questions or comments, please contact me.

Sincerely,

**Tank Industry Consultants** 

Lourdes O'Brien

Lourdes Borrego-O'Brien

**Business Development Manager** 

<sup>\*</sup>A minimal amount of time may be charged for the field technician's preparation of documentation in addition to on-site time.

# COUNCIL AGENDA ITEM BRIEFING DATA



### AGENDA ITEM

Discuss, Consider & Possible Action on Resolution #2020-117 Authorizing the Use of Downtown Square including the Parking Lot, and Designated Street Closures for the additional day of Friday, December 4<sup>th</sup>, for the Annual Winterfest Celebration.

DATE: November 12, 2020

### **TYPE AGENDA ITEM:**

Resolution

### **BACKGROUND:**

Gonzales Main Street Advisory Board is preparing for their Council approved Annual Winterfest Celebration & Lighted Christmas Parade in December. To maximize economic vitality, Main Street would like to add Friday, December 4<sup>th</sup>, to the already approved event. Main Street will need the use of the downtown square at 5:00 PM on Friday, December 4<sup>th</sup> and will remove the barricades by 10:00 PM. Adding Friday to the event will allow for family friendly events that include a movie in the square and pictures with Santa.

### **POLICY CONSIDERATIONS:**

This annual event is included within the service agreement between the City of Gonzales and Gonzales Main Street Inc. There will be no added cost for this event. City Council hereby finds that said events increase the community spirit of the City of Gonzales and serve a public purpose.

### **FISCAL IMPACT:**

The cost to host this event \$2500.00 and is included within the Main Streets 2020-2021 Fiscal Year budget: The addition of Friday, December 4<sup>th</sup>, to the approved event, will draw people to the downtown Friday, increase overnight stays and infuse our local shops with sales.

### **STAFF RECOMMENDATION:**

Staff respectfully recommends the approval of this resolution.

### **RESOLUTION NO. 2020-117**

A RESOLUTION OF THE CITY COUNCIL OF THE CITY OF GONZALES, TEXAS AUTHORIZING GONZALES MAIN STREET USE OF THE DOWNTOWN SQUARE INCLUDING THE PARKING LOT AND DESIGNATED STREET CLOSURES FOR THE ADDITIONAL DAY OF FRIDAY, DECEMBER 4<sup>TH</sup>, FOR THE ANNUAL WINTERFEST CELEBRATION; AND ESTABLISHING AN EFFECTIVE DATE.

WHEREAS, Gonzales Main Street uses Downtown Square including the parking lot on St. Joseph, St. Paul and St. George Streets for the Gonzales Main Street's Outdoor Cinema Movie in the Square; and

**WHEREAS**, the event will be held 5:30 PM. until 10:00 PM. on December 4, 2020. We are hoping to an approximate attendance of 2,000 people; and

**WHEREAS**, the City Council hereby finds the addition of Friday, December 4<sup>th</sup>, to the established, approved event, will draw people to the town on Friday, increase overnight stays, and infuse our local shops & restaurants with sales; and

**WHEREAS**, the City Council hereby finds that said event increases the community spirit of the City of Gonzales and serve a public purpose.

# NOW THEREFORE, BE IT RESOLVED BY THE CITY COUNCIL OF THE CITY OF GONZALES, TEXAS:

- Section 1. The recitals contained in the preamble hereof are hereby found to be true, and such recitals are hereby made a part of this Resolution for all purposes and are adopted as a part of the judgment and findings of the City Council.
- Section 2. The City Council of the City of Gonzales, Texas hereby authorizes the Gonzales Main Street to use Downtown Square, and designated street closures for the Movie in the Square on December 4, 2020 as stated herein and set forth in the submitted Event form attached hereto as Exhibit A.
- Section 3. All resolutions or parts thereof, which are in conflict or inconsistent with any provision of this Resolution are hereby repealed to the extent of such conflict, and the provisions of this Resolution shall be and remain controlling as to the matters resolved herein.
- Section 4. This Resolution shall be construed and enforced in accordance with the laws of the State of Texas and the United States of America.
- Section 5. If any provision of this Resolution or the application thereof to any person or circumstance shall be held to be invalid, the remainder of this Resolution and the application of such provision to other persons and circumstances shall nevertheless be valid, and the City Council hereby declares that this Resolution would have been enacted without such invalid provision.

Section 6. It is officially found, determined, and declared that the meeting at which this Resolution is adopted was open to the public and public notice of the time, place, and subject matter of the public business to be considered at such meeting, including this Resolution, was given, all as required by Chapter 551, Texas Government Code, as amended.

Section 7. This Resolution shall be in force and effect from and after its final passage, and it is so resolved.

PASSED AND APPROVED this 12th of	day of November 2020.	
	Mayor, Connie L. Kacir	
ATTEST:		
Kristi Gilbert, City Secretary		

### GONZALES EVENT INFORMATION SHEET



## THIS INFORMATION IS TO BE PROVIDED TO THE CITY OF GONZALES AT LEAST 30 DAYS PRIOR TO ALL PUBLIC AND PRIVATE EVENTS HELD ON CITY PROPERTY

EVENT NAME			Winterfest	t			
HOST ORGANIZATION	ON		Gonzales N	Main Street			
CONTACT NAME			Liz Reiley				
CONTACT CELL PHO	NE		830-263-0	118			
EVENT DATE			12/4/2020	through 12	/4/2020		
EVENT START TIME_		5:00 PM	EVEN	TEND TIME_	9:00:00 PM		
<b>EVENT LOCATION</b>			Downtow	n Square			
HOLIDAY CELEBRAT	ED		YX_	N	HOLIDAY:Christmas		
CITY COUNCIL APPR	OVAL REQUIRED				MEETING DATE:		
	POLICE/FIRE/EMS	DEPART	MENT				
ATTENDANCE ESTIN	MATE						
MUSIC			Yx_	N	LIVE	DJ	
FOOD			Yx_				
ALCOHOL			Υ		RESPONSIBLE PARTY	_	
MOTORIZED VEHIC	LES		Yx_		PARADE SHOW	X	
PUBLIC OR PRIVATE	EVENT		Public				
SECURITY			Y x	N	# OFFICERS NEEDED		
					(Call 672-8686 for costs)		
	ELECTRIC DEPART	MENT			,,		
		VICIVI	v v				
ADDITIONAL LIGHT NUMBER OF OUTLE			YX_	N			
AMPS/WATTS NEED TENT			CETUD	DAY/TIME			
	Y Nx			-	****		
TENT SIZE:	N/A		TAKE D	OWN DAY/T	IME		
	STREETS DEPARTM	MENT					
STREETS AFFECTED			Yx_	N	St. Joseph, St. Paul, St. George & St. Lawrence	<u>a</u>	
BARRICADES NEEDE	ED (max 12)		Yx_	N			
CONES NEEDED (ma	ax 48)		Yx_	N			
STREETS TO BE CLO	SED		Yx_	N			
	SET UP TIME		12/5/2020	7:00AM			
	TAKE DOWN TIME		12/5/2020	10:00PM			
	COMMUNITY SERV	VICES DE	PARTMEN	п	(Contingent upon availability)		
NUMBER OF CHAIR	S @ \$0.50 each						(max 500)
NO. OF ROUND TAE	BLES @ \$2.00 each						(max 15)
NO. OF 8 FOOT TAB	LES @ \$2.00 each						(max 50)
NUMBER OF TRASH	CANS		As many a	s possible			(max 25)
	SET UP TIME						
	TAKE DOWN TIME						
FOR INFORMATIO	N CONTACT		CITY SECR	RETARY'S O	FFICE		
(830) 672-2815- C				ry@gonzale:			
(830) 672-2813- Fe							

The undersigned does indemnify and hold harmless the City of Gonzales from and against any and all loss, cost (including statutory liability under workers compensation laws) in connection with claims for damages as a result of injury or death to any person or damage to any property sustained by the individual(s) participating in or attending the permitted event, or any and all other persons, which arise from, or in any manner grow out of, any act or neglect on, about or during the event by the individual(s) or entity obtaining the permit to host the event, participants in the event, guests or attendees.

#### Ric Reiley

# COUNCIL AGENDA ITEM BRIEFING DATA



**AGENDA ITEM** 

Discuss, Consider & Possible Action on Resolution #2020-118 Declaring Certain City Property Surplus and Authorizing the Sale, Donation or Destruction of Said Property in the manner most advantageous to the City of Gonzales

DATE: November 12, 2020

### **TYPE AGENDA ITEM:**

Consent

## **BACKGROUND:**

In 2013 the Council approved a policy whereby the Council would declare property that staff determined to be of no further use to the City to be surplus. The policy also states that Council will recommend the disposal method of the property.

The attached property and supplies listed have been determined to no longer have a use for the City of Gonzales and staff respectfully requests it to be declared surplus.

### **POLICY CONSIDERATIONS:**

Approval of this resolution would be consistent with the policy approved in 2013.

## **FISCAL IMPACT:**

The dollar amount that the surplus property is sold for will increase the general fund revenues.

## **STAFF RECOMMENDATION:**

Staff respectfully recommends the approval of this resolution.

### **RESOLUTION NO. 2020-118**

A RESOLUTION OF THE CITY COUNCIL OF THE CITY OF GONZALES, TEXAS DECLARING CERTAIN CITY PROPERTY SURPLUS AND AUTHORIZING THE SALE AND DONATION OF SAID PROPERTY IN THE MANNER MOST ADVANTAGEOUS TO THE CITY OF GONZALES; AND ESTABLISHING AN EFFECTIVE DATE.

**WHEREAS**, in 2013 the Council approved a policy whereby the Council would declare property that staff determined to be of no further use to the City to be surplus; and,

**WHEREAS**, the policy states that Council will recommend the disposal method of the property; and

**WHEREAS**, the attached properties listed have been determined to no longer have a use for the City of Gonzales and staff respectfully requests it to be declared surplus; and

**WHEREAS**, the surplus vehicles identified in Exhibit "A" will be sold via governmental auction in a manner in which to be the most advantageous to the City of Gonzales.

# NOW THEREFORE, BE IT RESOLVED BY THE CITY COUNCIL OF THE CITY OF GONZALES, TEXAS:

- **Section 1.** That the recitals contain in the preamble hereto are hereby found to be true and such recitals are hereby made a part of this Ordinance for all purposes and are adopted as a part of the judgment and findings of the Council.
- **Section 2.** The City Council of the City of Gonzales, Texas hereby declares the attached Exhibit A as surplus property and authorizes the sale or donation of said property in accordance with the forgoing legislative findings.
- **Section 3.** The recitals contained in the preamble hereof are hereby found to be true, and such recitals are hereby made a part of this Resolution for all purposes and are adopted as a part of the judgment and findings of the City Council.
- **Section 4.** That it is officially found, determined and declared that the meeting at which this Ordinance is adopted was open to the public and public notice of the time, place, and subject matter of the public business to be considered at such meeting, including this ordinance, was given, all as required by Chapter 551, as amended, Texas Government Code.
- **Section 5.** This Resolution shall be effective upon its approval.
- **Section 6.** This Resolution shall not be construed to require or allow any act which is prohibited by an Ordinance.

# PASSED, APPROVED and ADOPTED by the City Council of the City of Gonzales, Texas, on this $12^{\rm th}$ day of November 2020.

	CITY OF GONZALES	
ATTEST:	Connie Kacir, Mayor	
Kristi Gilbert, City Secretary		

### **EXHIBIT "A"**

Department	Description	VIN/Serial	Qty
Public Works	6' Wood Fence Pickets		~275
Municipal Court	HP Printer	CNCCCB91QT	1
	1995 03-12 GMC 6500/6000 Series w/ Home		
Brush	Built Bed	1GDG6H1J2SJ513262	1
Brush	2012 Ford F650	3FRNF6FC7CV419390	1
Administration	Black Executive Rolling Chairs		10

# COUNCIL AGENDA ITEM BRIEFING DATA



DATE: November 12, 2020

### **AGENDA ITEM**

Conduct a public hearing and consider a recommendation to the City Council regarding **Ordinance** #2020-23 approving a request to rezone a tract of land from R-1 Residential to R-2 Residential.

### **PROPERTY OWNER:**

Verle and Mary Williams

### **LEGAL DESCRIPTION:**

Lot 2, Henry C. Schmidt, III Subdivision

### **PARCEL:**

28627

## **TYPE AGENDA ITEM:**

Ordinance

### **BACKGROUND:**

On September 14, 2020 the City of Gonzales received an application for a zoning change (Case 2020-02) for a 2.25 acre tract of land located between 1543 and 1619 Seydler Street. The property is currently zoned R-1 Residential 1 District and the applicant is seeking to change the zoning to R-2 Residential 2 District for the stated purpose of allowing apartments or townhomes. The subject property is described as follows:

**PROPERTY OWNER:** Verle and Mary Williams

**LEGAL DESCRIPTION:** Lot 2, Henry C. Schmidt, III Subdivision

**PARCEL:** 28627

A notice was published in the newspaper on September 24, 2020 and notices were mailed to property owners within 200' of the subject property on September 29, 2020. Eight property owners were notified of the zoning change. As of preparation of the staff report, one property owners filed a letter of objection to the change and no property owners filed a letter of no objection. One letter was returned unable to forward.

### Surrounding property:

North: R-1 Residential 1 District – Single family home

East: C-2 Heavy Commercial – High School field and metal buildings

South: R-1 Residential 1 District – Single family home, further south small warehouse

West: R-1 Residential 1 District – Vacant land

The 2013 City of Gonzales Comprehensive Plan contemplates the property to be single family residential and has a separate multi-family residential district called out within the plan.

### WRITTEN REPORT FROM THE PLANNING & ZONING COMMISSION:

The Planning and Zoning Commission met on October 15, 2020 and conducted a public hearing on the rezoning application. The Planning and Zoning Commission unanimously recommended denial of the application with one member absent.

## **ATTACHMENTS:**

Application
Public Hearing Notice to Property Owners and Exhibit
Objection/No Objection letters
Proposed Ordinance

## **STAFF RECOMMENDATION:**

The request is not in compliance with 2013 City of Gonzales Comprehensive Plan, as such, staff recommends the applicant submit an application to amend the Comprehensive Plan prior to approving the zoning change.

Planning					
☐Specific Use	☐ Specia	al Exceptions	<b>⊠</b> Rezo	ning	☐ Variance
☐ PDD Application	☐ PDD A	Amendment	Other		
Project Name:					
Address: Seydler	. ST (between	een 1543+	1619)	No. of lots:	One Acreage: 2.25
Legal Description: All	of Lot No;	2 of Henry	ry C. Schr	il+ II :	Subdivision
					Lot: 2
Current Zoning: R 1					
Current Zoning:	Parce	128627	Proposed	I Zoning (if applicab	le):
OWNER AND AUTHORIZAT					
Owner Name: Ve	erle Willia	am 5			<del></del>
Address: 1714	Gardier	5T			
City, State, Zip: 601	nzales	Tx 786	529	Fax:	
					yahoo. Gom
Agent Name:					
Address:					
City, State, Zip:				Eav.	
Phone:		Email:			
correct. I hereby designate	the aforementioned the designated agent	d agent to act on s shall be the princi	my behalf for subr	nittal, processing, r for responding to a	on this development application is true and representation, and/or presentation of this II requests for information and for resolving  Date: 9-14-2020
CORODUCE 1 SE	<b>55</b> 50°0.	_			
9/14	lm .	ree: \$ 300;	_	<b>.</b>	100
Received: 117	100	ee: 5	**************************************	Receipt	
Case No.:				Reviewed By:	

#### RECOMMENDATIONS

The Planning & Zoning Commission (P&Z) and the City Council look to staff to make a recommendation for the approval or disapproval of this application. We will make every effort to notify you of our recommendation at least one (1) week in advance of the scheduled meeting of the P&Z Commission. In the case of a rezoning, and when the public interest requires it, we may recommend a rezoning to a Planned Development District (PDD) or a classification other than the classification requested. We will notify you of our decision to propose a PDD as soon as possible after the application is filed to give you time to prepare a site plan.

#### **PUBLIC NOTIFICATION**

The public is entitled to examine this application and participate in the decision-making process. In most cases, we are required to notify all property owners within two hundred feet (200') of the boundaries of your property. To ensure the fullest possible consideration, we may also notify neighborhood groups, organizations or individuals that have a special interest in a particular issue. Except for matters that the staff have expressly agreed not to disclose (and provided the law allows us to hold the matter in confidence), then all information that we deem relevant to the review and processing of this application may become public knowledge.

#### PLEASE READ BEFORE SIGNING

The undersigned has read the above application and hereby certifies that the information contained therein is complete, true and correct; and does hereby request that said application be submitted to the Planning & Zoning Commission at the earliest available meeting.

I understand and acknowledge that it is my responsibility to furnish an accurate and precise legal description of the property, and only the property, that is subject of this application, and that failure to furnish such information prior to the application deadline date will delay the processing of this application. I also understand that the City must notify affected property owners of this application. In the event that I fail to submit in a timely manner any information that the City deems necessary to transmit this application to the Planning & Zoning Commission or City Council, then in lieu of dismissal I hereby request that this application be temporarily withdrawn from further consideration until such information is submitted. I have been informed of the tentative date and time that the Planning & Zoning Commission and City Council will hear this application, and I understand that hearings may be continued from time to time at the discretion of the Commission or Council to allow for full consideration or when the public interest requires a continuation.

SIGNED:	Voch William	DATE: 9-14-1010

THE STATE OF TEXAS	)
	)
COUNTY OF GONZALES	)

Know all men by these presents that the undersigned owner of the real property described on the reverse side hereof, has made, constituted and appointed, and by these presents does make, constitute and appoint, my true and lawful attorney, for me in my name, place and stead, to (1) file an application for a zone change, plat, street closure, alley closure, (appeal to the Board of Adjustment)\* concerning such property and (2) appear on my behalf at all necessary meetings of the appropriate board or commission or City Council, as the case may be; and the undersigned further agrees that this power of attorney may be voluntarily revoked only by written revocation filed with the City Secretary/Zoning Administrator for the City of Gonzales, Texas.

Witness my hand this day of

\_, 20*\_\_\_*\_\_

KRISTIN GILBERT
Notary Public, State of Texas
Comm. Expires 06-20-2021
Notary ID 12373148



#### **ZONING IMPACT ANALYSIS**

Please answer these questions in order to assist Staff with the processing of your Zoning request.

Does the proposed zoning map amendment implement the policies of the adopted Comprehensive Plan, including the land use classification of the property on the Future Land Use and Development Plan map, as

amended? I would change the zoning class to include 10-12 units of apartments or town houses for afordable rent on spacious property with building more than 200 ft from the school zone. This would be the first Multi family buildings in a block with over 20 acres of open land around it and plenty of water drainage away from the street.

Are the uses permitted by the proposed change in zoning district classification and the standards applicable to such uses appropriate in the immediate area of the land to be reclassified?

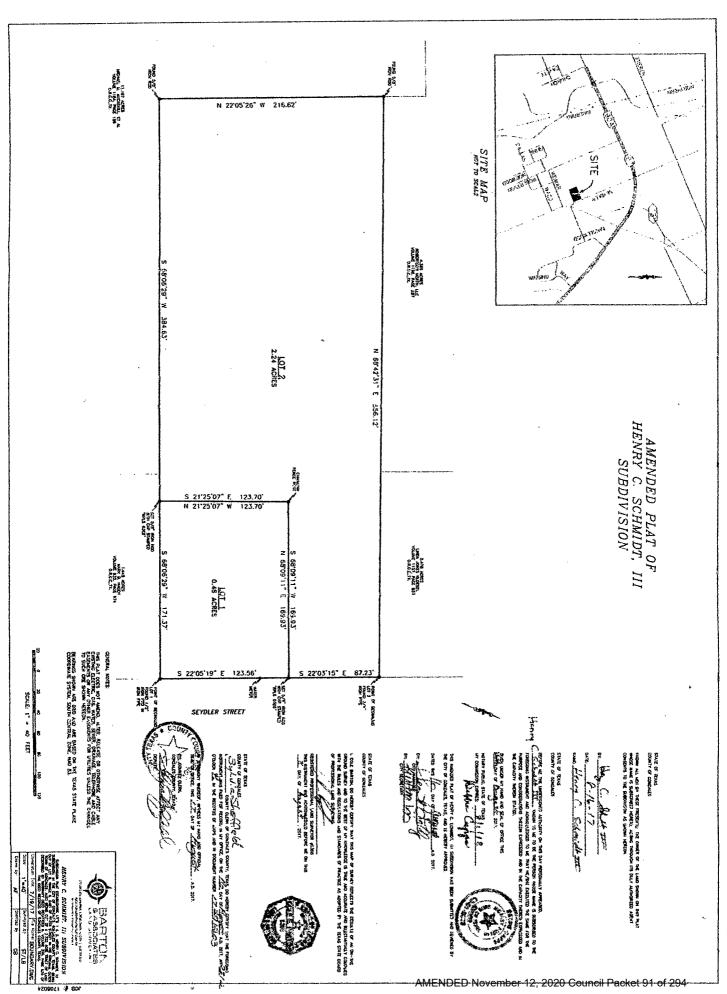
The La Pasada Apartments complex is about 500 ft north of this lot and there is an 8 unit town house complex south across the street intersection.

Is the proposed change in accord with any existing or proposed plans for providing public schools, streets, water supply, sanitary sewers, and other public services and utilities to the area?

I believe that there is adequate public services and utilities mear by. There is a 6 inch sewer line on the street side and an 8 inch sewer line on the street down hill from the property.

4 Are there other factors which will substantially affect the public health, safety, morals, or general welfare?

A properly constructed and well maintained property would add Value to the area.



ð,

NOTICE OF CONFIDENTIALITY RIGHTS: IF YOU ARE A NATURAL PERSON, YOU MAY REMOVE OR STRIKE ANY OR ALL OF THE FOLLOWING INFORMATION FROM ANY INSTRUMENT THAT TRANSFERS AN INTEREST IN REAL PROPERTY BEFORE IT IS FILED FOR RECORD IN THE PUBLIC RECORDS: YOUR SOCIAL SECURITY NUMBER OR YOUR DRIVER'S LICENSE NUMBER.

### **General Warranty Deed**

Date: September 3, 2020

I hereby certify that this is a true and corroct copy. BURCHARD ABSTRACT COMPANY

Grantor: Abiding Word Lutheran Church of Gonzales, Texas

Grantor's Mailing Address:

1310 St. Louis Street Gonzales, Texas 78629 Gonzales County, Texas

Grantee:

Verle Williams and wife, Mary Williams

Grantee's Address:

1714 Gardien Street Gonzales, Texas 78629 Gonzales County, Texas

Consideration: Ten and No/100 Dollars, and other good and valuable consideration, the sufficiency is hereby acknowledged by Grantor.

Property (including any improvements): Being all that certain lot or parcel of land, lying and being situated in Gonzales County, Texas, within the Corporate Limits of the City of Gonzales, being ALL OF LOT NO. 2, of HENRY C. SCHMIDT, III SUBDIVISION, according to the map or plat of said subdivision, as the same appears of record in Plat Cabinet Slide 131-A, of the Gonzales County Plat Records.

Reservations from Conveyance: NONE

**Exceptions to Conveyance and Warranty:** 

This conveyance is expressly made by Grantor and accepted by Grantee subject to the following matters, but only to the extent the same are validly existing and applicable to the Property, and the reference to any of such matters shall not serve to revive or ratify any such items by the Grantor or Grantee:

Rules and regulations of any governmental agency including Gonzales County, Texas Subdivision Regulations;

Gonzales County Water Control and Improvement District No. 1, as recorded in Volume 292, Page 263 and in Volume 293, Page 597 of the Gonzales County Deed Records;

Oil and Gas Lease dated October 27, 1981, executed by Alfred B. Spohler, Jr. and wife, Bille Jean Spohler, to Superior Minerals, recorded in Volume 509, Page 587, of the Deed Records of Gonzales County, Texas;

Lease being pooled with others to form the McCaskill Oil Unit, et al. by Unit Designation filed for record September 2, 1983 recorded in Volume 547, Page 458 of the Deed Records of Gonzales County, Texas;

Lease being pooled with others to form the Southern Clay Unit, et al. by Unit Designation filed for record April 25, 1984 recorded in Volume 556, Page 742 of the Deed Records of Gonzales County, Texas;

All leases, grants, exceptions or reservations of coal, lignite, oil, gas and other minerals, together with all rights, privileges, and immunities relating thereto, appearing in the Public Records of Gonzales County, Texas;

Any visible and apparent roadway or easement over or across the Property the existence of which does not appear of record;

Any portion of the Property which falls within the boundaries of any road or roadways; and

Taxes for the year 2020 are prorated to the date of closing and Grantee assumes and agrees to pay said taxes, and subsequent assessments for that and prior years due to change in land usage, ownership, or both, the payment of which Grantee assumes.

Grantor, for the Consideration and subject to the Reservations from Conveyance and the Exceptions to Conveyance and Warranty, grants, sells, and conveys to Grantee the Property, together with all and singular the rights and appurtenances thereto in any way belonging, to have and to hold it to Grantee and Grantee's heirs, successors, and assigns forever. Grantor binds Grantor and Grantor's heirs and successors to warrant and forever defend all and singular the Property to Grantee and Grantee's heirs, successors, and assigns against every person

whomsoever lawfully claiming or to claim the same or any part thereof, except as to the Reservations from Conveyance and the Exceptions to Conveyance and Warranty.

When the context requires, singular nouns and pronouns include the plural.

Thomas A. Pirkle, President

Shirley Frazier, Secretary

STATE OF TEXAS	)
COUNTY OF GONZALES	)
This instrument was acknot Pirkle, as President of Abiding Work Motary Public STATE OF TEXAS Notary I.D. 13250176-4 My Comm. Exp. June 2, 202	wledged before me on September 3, 2020 by Thomas A. od Lutheran Church of Gonzales, Texas.  Notary Public, State of Texas
STATE OF TEXAS	)
COUNTY OF GONZALES	)
	owledged before me on September 3, 2020 by Shirley ord Lutheran Church of Gonzales, Texas.

Notary Public, State of Texas

BRITTANY L. WALKER
Notary Public
STATE OF TEXAS
Notary I.D. 13250176-4
My Comm. Exp. June 2, 2024

PREPARED IN THE LAW OFFICE OF: Ortman Fullilove Law, PLLC Christie Ortman Fullilove 403 St. George Street Gonzales, TX 78629 (830) 672-9535

AFTER RECORDING RETURN TO: GRANTEE: Verle Williams, and wife Mary Williams 1714 Gardien Street Gonzales, Texas 78629

## PUBLIC HEARING NOTICE

## CITY OF GONZALES PLANNING & ZONING COMMISSION & CITY COUNCIL

The Planning & Zoning Commission & City Council of the City of Gonzales, by this instrument, notifies the public of a PUBLIC HEARING on a request that has been presented for Planning and Zoning recommendation and City Council action on the following project:

The below listed property is zoned R-1 Residential District and the property owner is seeking to change the zoning to R-2 Residential District.

**PROPERTY OWNER:** Verle and Mary Williams

**LEGAL DESCRIPTION:** Lot 2, Henry C. Schmidt, III Subdivision

**PARCEL:** 28627

The Planning & Zoning Commission will hold a **Public Hearing October 15**, **2020** at the **Gonzales City Hall**, **820 St. Joseph St. at 5:30 p.m.**, to allow for public comment on the application to rezone the listed property. After consideration and recommendation by Planning & Zoning Commission and the Public Hearing, the application for rezoning will be presented to **City Council for a Public Hearing and possible approval on November 12**, **2020** at 6:00 p.m. at the **Gonzales City Hall**, **820 St. Joseph St.** 

The City Council encourages citizens to participate in the public comment and public hearing process for all applications for zoning or rezoning before the Planning & Zoning Commission and City Council. Citizens unable to attend meetings may submit their views to Kristi Gilbert, City Secretary for the City of Gonzales, by mailing them to P.O. Drawer 547, Gonzales, TX 78629. For additional information, contact the City Secretary office at (830)-672-2815.

## PUBLIC HEARING NOTICE

## CITY OF GONZALES PLANNING & ZONING COMMISSION & CITY COUNCIL

The Planning & Zoning Commission & City Council of the City of Gonzales, by this instrument, notifies the public of a PUBLIC HEARING on a request that has been presented for Planning and Zoning recommendation and City Council action on the following project:

The below listed property is zoned R-1 Residential District and the property owner is seeking to change the zoning to R-2 Residential District.

**PROPERTY OWNER:** Verle and Mary Williams

**LEGAL DESCRIPTION:** Lot 2, Henry C. Schmidt, III Subdivision

**PARCEL:** 28627

The Planning & Zoning Commission will hold a **Public Hearing October 15**, **2020** at the **Gonzales City Hall**, **820 St. Joseph St. at 5:30 p.m.**, to allow for public comment on the application to rezone the listed property. After consideration and recommendation by Planning & Zoning Commission and the Public Hearing, the application for rezoning will be presented to **City Council for a Public Hearing and possible approval on November 12**, **2020** at 6:00 p.m. at the **Gonzales City Hall**, **820 St. Joseph St.** 

The City Council encourages citizens to participate in the public comment and public hearing process for all applications for zoning or rezoning before the Planning & Zoning Commission and City Council. Citizens unable to attend meetings may submit their views to Kristi Gilbert, City Secretary for the City of Gonzales, by mailing them to P.O. Drawer 547, Gonzales, TX 78629. For additional information, contact the City Secretary office at (830)-672-2815.

## CITY OF GONZALES



820 St. Joseph Street P.O. Drawer 547 Gonzales, Texas 78629 Phone (830) 672-2815 www.gonzales.texas.gov

September 29, 2020

[Address]

NOTICE IS HEREBY GIVEN THAT: Your property located at [Site] has been identified as a property owner within 200 feet of an area being considered for a rezoning.

The below listed property is zoned R-1 Residential District and the property owner is seeking to change the zoning to R-2 Residential District. The stated purpose of the request is to allow for apartments or townhouses. A location map of the property is included on the reverse of this letter.

**PROPERTY OWNER:** Verle and Mary Williams

**LEGAL DESCRIPTION:** Lot 2, Henry C. Schmidt, III Subdivision

**PARCEL:** 28627

The Planning & Zoning Commission will hold a **Public Hearing October 15, 2020 at the Gonzales City Hall, 820 St. Joseph St. at 5:30 p.m.**, to allow for public comment on the application to rezone the listed property. After consideration and recommendation by Planning & Zoning Commission and the Public Hearing, the application for rezoning will be presented to **City Council for a Public Hearing and possible approval on November 12, 2020 at 6:00 p.m. at the Gonzales City Hall, 820 St. Joseph St.** 

The City Council encourages citizens to participate in the public comment and public hearing process for all applications for zoning or rezoning before the Planning & Zoning Commission and City Council. Citizens unable to attend meetings may submit their views to Kristi Gilbert, City Secretary for the City of Gonzales, by mailing them to P.O. Drawer 547, Gonzales, TX 78629. For additional information, contact the City Secretary office at (830)-672-2815.

Any property owner having any objections or comments to this change may so state his/her objections or comments in writing and return this form to the City of Gonzales, P.O. Box 547, Gonzales, Texas 78629 or citysecretary@gonzales.texas.com by the <u>October 14, 2020</u>. A property owner may appear before the commission and verbally state any objections or comments at 820 St. Joseph, Gonzales, Texas 78629 at the date and time of the meeting stated below. For additional information, contact the City Secretary's office at (830)-672-2815.

#### PLEASE CHECK ONE OF THE FOLLOWING AND RETURN:

NO OBJECTION	OBJECTIONS	AND COMMENTS	
	Signature	 Date	

In God We Trust

9/29/2020, 4:44:29 PM Gonzales High School 12477, 12476 1:4,514 530 

Application to Rezone Parcel 28627 From R-1 Residential to R-2 Residential

© OpenStreetMap (and) contributors, CC-BY-SA

320 m 1,060 ft

Seydler Street Between 1543 Seydler and 1619 Seydler Street

Zoning Case 2020-02

Easy Peel® Labels Use Avery® Template 5160®

Charles David & Ester Louise Jones Life Estate PO Box 505 Gonzales, TX 78629

> David & Sherri Koepp 1543 Seydler St Gonzales, TX 78629

Mark Hagen 163 Lone Oak Seguin, TX 78155



Bend along line to expose Pop-Up Edge™

AVERY® 8160®

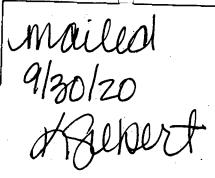
Robertson North LLC 5900 Balcones Suite 160 Austin, TX 78731

Gonzales ISD Trustee **PO Box 157** Gonzales, TX 78629

Tony John & Patricia Ann **Fitzsimmons** 1611 Seydler St Gonzales, TX 78629

Kardosz Investments LLC & Immortal 32 LLC 403 Saint George Street Gonzales, TX 78629

> Mark Hagen 163 Lone Oak Seguin, TX 78155



## CITY OF GONZALES



COME AND TAKE IT

820 St. Joseph Street P.O. Drawer 547 Gonzales, Texas 78629 Phone (830) 672-2815 www.gonzales.texas.gov

September 29, 2020

Tony John & Patricia Ann Fitzsimmons 1611 Seydler St Gonzales, TX 78629

NOTICE IS HEREBY GIVEN THAT: Your property located at 1611 Seydler has been identified as a property owner within 200 feet of an area being considered for a rezoning.

The below listed property is zoned R-1 Residential District and the property owner is seeking to change the zoning to R-2 Residential District. The stated purpose of the request is to allow for apartments or townhouses. A location map of the property is included on the reverse of this letter.

PROPERTY OWNER:

Verle and Mary Williams

**LEGAL DESCRIPTION:** 

Lot 2, Henry C. Schmidt, III Subdivision

PARCEL:

28627

The Planning & Zoning Commission will hold a Public Hearing October 15, 2020 at the Gonzales City Hall, 820 St. Joseph St. at 5:30 p.m., to allow for public comment on the application to rezone the listed property. After consideration and recommendation by Planning & Zoning Commission and the Public Hearing, the application for rezoning will be presented to City Council for a Public Hearing and possible approval on November 12, 2020 at 6:00 p.m. at the Gonzales City Hall, 820 St. Joseph St.

The City Council encourages citizens to participate in the public comment and public hearing process for all applications for zoning or rezoning before the Planning & Zoning Commission and City Council. Citizens unable to attend meetings may submit their views to Kristi Gilbert, City Secretary for the City of Gonzales, by mailing them to P.O. Drawer 547, Gonzales, TX 78629. For additional information, contact the City Secretary office at (830)-672-2815.

Any property owner having any objections or comments to this change may so state his/her objections or comments in writing and return this form to the City of Gonzales, P.O. Box 547, Gonzales, Texas 78629 or citysecretary@gonzales.texas.com by the <u>October 14, 2020</u>. A property owner may appear before the commission and verbally state any objections or comments at 820 St. Joseph, Gonzales, Texas 78629 at the date and time of the meeting stated below. For additional information, contact the City Secretary's office at (830)-672-2815.

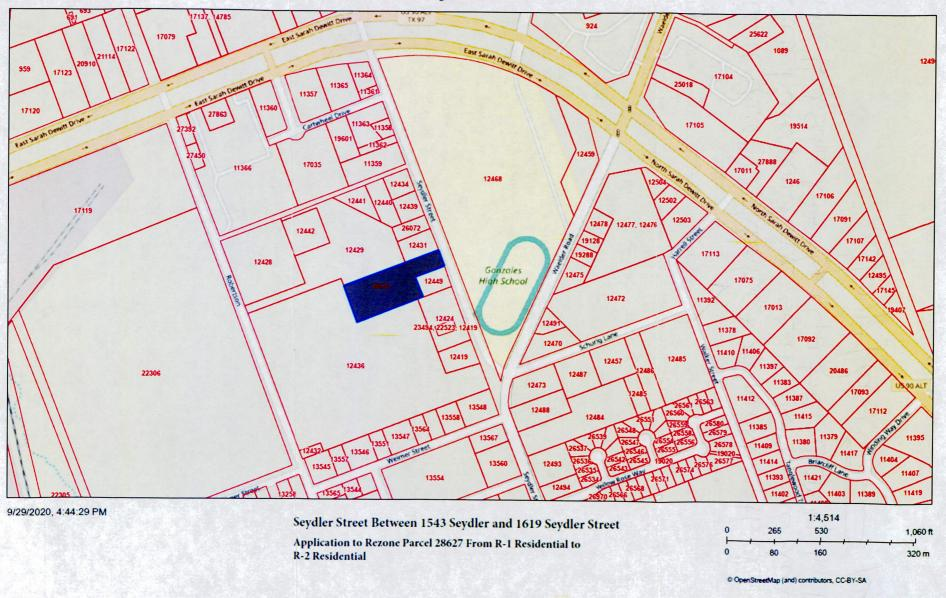
PLEASE CHECK ONE OF THE FOLLOWING AND RETURN:

Just a quet neighborhood at night with elderly feegle. We have coough noise thich traffice during the day with the High School of the apart ment complex by farman signature.

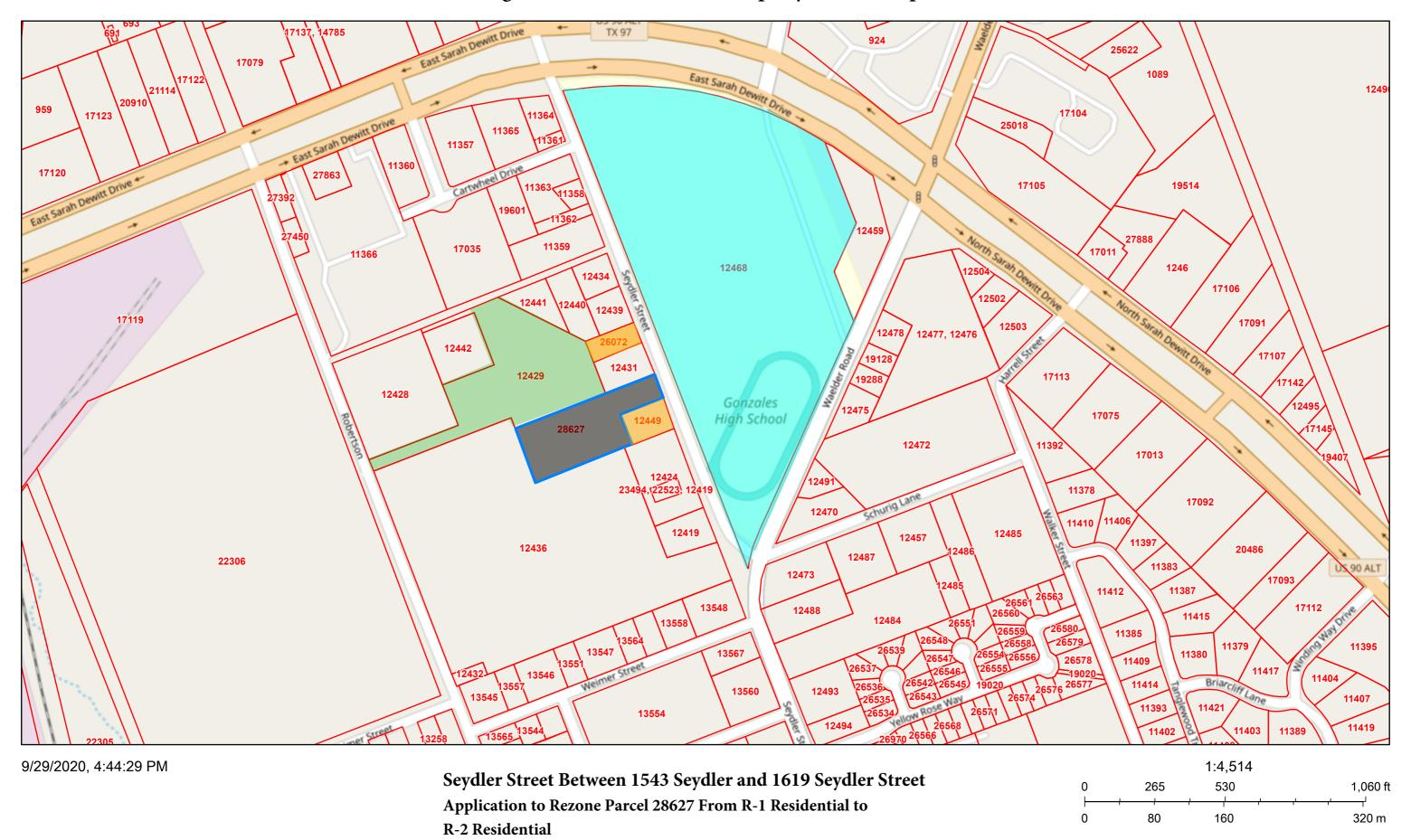
Signature Date 5-2020

In God We Trust

### Zoning Case 2020-02



## **Zoning Case 2020-02 Exibit of Property Owner Responses**



NOTICE RETURNED UNDELIVERABLE

NO OBJECTION TO REQUEST

AMENDED November 12, 2020 Council Packet 103 of 294
Web AppBuilder for ArcGIS
Map data © OpenStreetMap contributors, CC-BY-SA |

© OpenStreetMap (and) contributors, CC-BY-SA

#### **ORDINANCE NO. 2020-23**

AN ORDINANCE BY THE CITY COUNCIL OF THE CITY OF GONZALES, TEXAS AMENDING THE OFFICIAL ZONING MAP BY ZONING LOT 2 OF THE HENRY C. SCHMIDT III SUBDIVISION, GONZALES, TEXAS FROM R-1 RESIDENTIAL DISTRICT TO R-2 RESIDENTIAL DISTRICT; PROVIDING FOR SEVERABILITY; PROVIDING FOR PROPER NOTICE AND MEETING; REPEALING ALL ORDINANCES OR SECTIONS OF ORDINANCES IN CONFLICT; AND PROVIDING FOR AN EFFECTIVE DATE.

**WHEREAS**, the City Council of the City of Gonzales, Texas as previously created and appointed a Planning and Zoning Commission as authorized by the Texas Local Government Code; and,

**WHEREAS**, the Texas Local Government Code authorizes a municipality to adopt zoning districts after compliance with statutory notice provisions; and,

WHEREAS, an application to rezone from R-1 Residential District to R-2 Residential District was received on September 14, 2020. The Planning and Zoning Commission took action to recommend denial at a meeting on October 15, 2020. The item was considered and \_\_\_\_\_\_ by the City Council on November 12, 2020; and,

**WHEREAS**, on October 15, 2020, the Planning and Zoning Commission conducted a public hearing on the potential rezoning application and after considering the testimony and evidence, hereby makes a recommendation of denial of the rezoning application; and,

WHEREAS, on November 12, 2020 the City Council conducted a public hearing and after considering the testimony, evidence and recommendation by the Planning and Zoning Commission, determined it to be in the public interest to amend the City's Comprehensive Zoning Ordinance and Zoning Map, which in its best judgment promotes the health, safety, morals, and general welfare and protect the use and enjoyment of property throughout the City.

## NOW THEREFORE BE IT ORDAINED BY THE CITY COUNCIL OF THE CITY OF GONZALES, TEXAS:

- Section 1. The recitals contained in the preamble hereof are hereby found to be true, and such recitals are hereby made a part of this Ordinance for all purposes and are adopted as a part of the judgment and findings of the Council.
- Section 2. The property described as Lot 2 of the Henry C. Schmidt, III Subdivision, Gonzales, Texas as shown and more particularly described in the attached exhibit A, is hereby zoned from R-1 Residential District to R-2 Residential District.
- Section 3. The Official Zoning Map of the City of Gonzales, Texas shall be revised to reflect the above amendment.

Section 4. All ordinances and codes, or parts thereof, which are in conflict or inconsistent with any provision of this Ordinance are hereby repealed to the extent of such conflict, and the provisions of this Ordinance shall be and remain controlling as to the matters resolved herein.

Section 5. This Ordinance shall be construed and enforced in accordance with the laws of the State of Texas and the United States of America.

Section 6. If any provision of this Ordinance or the application thereof to any person or circumstance shall be held to be invalid, the remainder of this Ordinance and the application of such provision to other persons and circumstances shall nevertheless be valid, and the City hereby declares that this Ordinance would have been enacted without such invalid provision.

Section 7. It is officially found, determined, and declared that the meeting at which this Ordinance is adopted was open to the public and public notice of the time, place, and subject matter of the public business to be considered at such meeting, including this Ordinance, was given, all as required by Chapter 551, as amended, Texas Government Code.

Section 8. This Ordinance shall be effective upon the date of final adoption hereof and any publication required by law.

Section 9. This Ordinance shall be cumulative of all other ordinances of the City of Gonzales, and this Ordinance shall not operate to repeal or affect any other ordinances of the City of Gonzales except insofar as the provisions thereof might be inconsistent or in conflict with the provisions of this Ordinance, in which event such conflicting provisions, if any, are hereby repealed.

PASSED, ADOPTED, APPROVED, AND EFFECTIVE THE 12<sup>th</sup> DAY of NOVEMBER 2020.

	By:
	Connie Kacir, Mayor
ATTEST:	
Kristi Gilbert, City Secretary	

### **EXHIBIT A**

The below listed property is rezoned from R-1 Residential District to R-2 Residential District:

**PROPERTY OWNER:** Verle and Mary Williams

**LEGAL DESCRIPTION:** Lot 2, Henry C. Schmidt, III Subdivision

PARCEL: 28627

# COUNCIL AGENDA ITEM BRIEFING DATA



### **AGENDA ITEM**

Discuss, Consider & Possible Action on Resolution #2020-119 Approving the 2021 Insurance Provider for Health, Dental, Vision and Life

DATE: November 12, 2020

## **TYPE AGENDA ITEM:**

Resolution

### **BACKGROUND:**

Annually the City of Gonzales has Frost Insurance, an independent insurance agency review our current coverage for health, dental, vision and life insurance. Frost Insurance will look at our current provider (United Health Care) and the coverage they offer and compare it to many other providers that can offer similar coverage. Frost Insurance schedules the enrollers for the open enrollment that the City has each year, and they create the benefit books to have them printed for open enrollment. They also help employees with claim issues throughout the year and assist us in many other matters.

Frost provided the City of Gonzales their premium and claims summary report and found that the premiums paid for the last eight months was \$560,643 versus the actual claims that were paid in the amount of \$312,376. The City of Gonzales received their new rates from United Health Care that would start January of 2021 and there was an estimated 19.5% rate increase, but with concessions it ended up being a 9.5% rate increase. Currently the City pays 100% of the health insurance for each full-time employee but pays no part of dependent coverage. The City of Gonzales pays United Health Care \$548.59 per month, per full-time employee. If the City renews the existing plan with no changes with United Health Care, the premium for 2021 would be \$655.57, but with negotiated concessions it is \$600.71 which comes out to \$52.12 more a month per employee. The City of Gonzales currently has 103 full-time positions that are budgeted which would be a \$64,420.32 increase for 12 months if the City renewed the existing plan. Since the budget runs from October to September, a budget amendment would be needed for 9 months of premiums in the amount of \$48,315.24 throughout the various funds. The City of Gonzales received a declination letter from Aetna. The City of Gonzales received other plan options from United Healthcare and quotes from Blue Cross Blue Shield, Humana, and TML which are attached for Council's consideration.

City staff completed a comparison of surrounding entities and what their calendar year deductible and maximum out of pocket was to see where the City of Gonzales ranks amongst its peers. This comparison is attached for Council's consideration.

## **POLICY CONSIDERATIONS:**

This is consistent with what has been done in the past.

### **FISCAL IMPACT:**

Fiscal impact will depend on which plan the City Council chooses and a budget amendment will be completed at a later date.

## **ATTACHMENTS:**

2021 City of Gonzales Employee Benefit Review as Exhibit "A" Comparison of deductible and maximum out of pocket expense amongst peers as Exhibit "B"

### **STAFF RECOMMENDATION:**

Staff respectfully recommends that Council take action they deem necessary.

#### **RESOLUTION NO. 2020-119**

A RESOLUTION OF THE CITY COUNCIL OF THE CITY OF GONZALES, TEXAS APPROVING THE 2021 INSURANCE PROVIDER FOR HEALTH, DENTAL, VISION AND LIFE; AND ESTABLISHING AN EFFECTIVE DATE.

**WHEREAS**, annually Frost Insurance, an independent insurance agency reviews the City's current coverage for health, dental, vision and life insurance; and

WHEREAS, Frost Insurance reviews the current coverage that the City of Gonzales has and compares it to many other providers that can offer similar coverage; and

WHEREAS, the City's current health insurance provider is United Healthcare; and

**WHEREAS**, the 2021 City of Gonzales Employee Benefit Review is attached as Exhibit "A" and the comparison of deductibles and maximum out of pocket expenses amongst peers is attached as Exhibit "B"; and

**WHEREAS,** Frost's premium and claims summary report for the City of Gonzales reflected in that premiums paid for the last eight months was \$560,643 and the claims that were paid out in those same months was \$312,376; and

**WHEREAS**, the City of Gonzales received new rates from United Healthcare effective January 2021 with an estimated 19.5% increase in the premiums, but with negotiated concessions it is a 9.5% rate increase; and

**WHEREAS**, the City of Gonzales received other plan options from United Healthcare and quotes from Blue Cross Blue Shield, Humana, and TML; and

WHEREAS, Aetna declined to provide a quote to the City of Gonzales; and

**WHEREAS**, the City Council finds that selecting the best value coverage for City employees for Health, Dental, Vision, and Life is in the best interest of the City of Gonzales.

## NOW THEREFORE, BE IT RESOLVED BY THE CITY COUNCIL OF THE CITY OF GONZALES, TEXAS:

Section 1. The recitals contained in the preamble hereof are hereby found to be true, and such recitals are hereby made a part of this Resolution for all purposes and are adopted as a part of the judgment and findings of the City Council.

Section 2. The City Council of the City of Gonzales, Texas hereby selects \_\_\_\_\_\_ as the 2021 Insurance Provider for Health, Dental, Vision and Life for 2021.

- Section 3. All resolutions or parts thereof, which are in conflict or inconsistent with any provision of this Resolution are hereby repealed to the extent of such conflict, and the provisions of this Resolution shall be and remain controlling as to the matters resolved herein.
- Section 4. This Resolution shall be construed and enforced in accordance with the laws of the State of Texas and the United States of America.
- Section 5. If any provision of this Resolution or the application thereof to any person or circumstance shall be held to be invalid, the remainder of this Resolution and the application of such provision to other persons and circumstances shall nevertheless be valid, and the City Council hereby declares that this Resolution would have been enacted without such invalid provision.
- Section 6. It is officially found, determined, and declared that the meeting at which this matter of the public business to be considered at such meeting, including this Resolution, was given, all as required by Chapter 551, Texas Government Code, as amended.
- Section 7. This Resolution shall be in force and effect from and after its final passage, and it is so resolved.

PASSED AND APPROVED this 12th day of November 2020.

	Mayor, Connie L. Kacir	
ATTEST:		
Kristi Gilbert City Secretary		



## The City of Gonzales Executive Review

Frost has completed the market analysis for the City of Gonzales in reviewing the employee benefits 2021 plan year. After a full market review, the market has been defined with two carriers illustrated, both providing strong solutions effective January 1<sup>st</sup>, 2021.

#### **United Healthcare Renewal**

The initial renewal increase from UHC was 19.5% over last year. Frost Insurance has negotiated concessions to an overall 9.5%.

#### The City of Gonzales / Medical Market Analysis

Analysis supported fully insured UHC/Navigate as well as BCBS as recommended solutions. BCBS medical rates are contingent on placing dental, vision and life policies with BCBS.

#### **Ancillary Market Analysis**

United Healthcare dental, vision and life are 0% increase over last year. Market review shows bundling the ancillary with the medical carrier of choice gives the city buying power for medical in this years review.

Medical Market Overview Effective: January 1, 2021

Benefits			UHC		UHC	UHC	
		Choice BCZV 1500 80% VQ RX		Navigate BCXO 1000 80% VQ RX	Navigate BCXL 3000 100% VQ RX		
In-Network			Current / Renewal		Alternate 1	Alternate 2	
Calendar Year Deductible (Indi	vidual/Family)	\$1,500 / \$3,000		\$1,000 / \$2,000	\$3,000 / \$6,000		
Maximum Out of Pocket (Indiv	idual/Family)		\$5,000 / \$10,000 \$6,600 / \$13,200		\$6,600 / \$13,200	\$5,500 / \$11,000	
Coinsurance (Carrier / Membe	r)		80% / 20%		80% / 20%	100% / 0%	
Preventive Services			100% Covered		100% Covered	100% Covered	
Inpatient Hospitalization (Mem	ber)		Deductible + 20%		Deductible + 20%	100% Covered after Deductible	
Outpatient Surgery (Member)			Deductible + 20%		Deductible + 20%	100% Covered after Deductible	
Emergency Room (Member)			\$250 Copay + 20%	ı	\$500 Copay	\$500 Copay	
Urgent Care (Member)			\$75 Copay		\$100 Copay	\$75 Copay	
Telemedicine			\$0 Copay		\$0 Copay	\$0 Copay	
Physician Office Visit / Specialist Copay		Under age 19 - PCP \$0 Copay; Specialist Designated Network \$25 Copay; Specialist Network \$50 Copay All others - PCP / Specialist Designated Network \$25 Copay; Specialist Network \$50 Copay			Under age 19 - PCP \$0 Copay Specialist \$75 Copay All others - PCP \$25 Copay Specialist \$75 Copay	Under age 19 - PCP \$0 Copay Specialist \$45 Copay All others - PCP \$15 Copay Specialist \$45 Copay	
Lab and X-Ray		100% Covered			Deductible + 20%	100% Covered	
Complex Imaging (MRI, CT Scan)		Deductible + 20%			\$500 Copay	\$500 Copay	
Prescription Drug Copay - Retail		\$10 / \$40 / \$80			\$10 / \$40 / \$80	\$10 / \$40 / \$80	
Prescription Drug Copay - Mail Order (90 day supply)		2.5x Retail Copay		2.5x Retail Copay	2.5x Retail Copay		
Out-of-Networl	K		Out-Of-Network		Out-Of-Network	Out-Of-Network	
Deductible (Individual/Family)							
Maximum Out of Pocket (Indiv		No Out of Network Benefits		No Out of Network Benefits	No Out of Network Benefits		
Coinsurance (Carrier / Member	r)		_				
Monthly Premium Rates		Current	Renewal	w/ Concessions	Alternate 1	Alternate 2	
Employee	55	\$548.59	\$655.57	\$600.71	\$482.74	\$515.13	
Employee + Spouse	4	\$1,419.18	\$1,695.93	\$1,554.01	\$1,248.83	\$1,332.62	
Employee + Child(ren)	33	\$896.00	\$1,070.73	\$981.13	\$788.45	\$841.35	
Employee + Family	3	\$1,521.38	\$1,818.06	\$1,665.92	\$1,338.76	\$1,428.59	
	Premium Total	\$69,981.31	\$83,628.34	\$76,630.14	\$61,581.15	\$65,712.95	
Annualized I	Premium Total	\$839,775.72	\$1,003,540.08	\$919,561.68	\$738,973.80	\$788,555.40	
Ra	te Increase %		19.5%	9.5%	-12.0%	-6.1%	

#### Notes:

- Refer to attached plan summary for detailed benefit information
- Maximum out of pocket includes deductible and copays on alternate plans
- Hospital and certain outpatient procedures require precertification
- This is only an outline Contract provisions will be determined by the specific carrier
- Premiums are NOT bound and are subject to change if: There is a change in census, the effective date is deferred or if medical information was not previously disclosed.

NAVIGATE NETWORK WILL REQUIRE A DESIGNATED PCP AND REFERRALS FOR SPECIALIST VISITS



Medical Market Overview Effective: January 1, 2021

Benefits		UHC		BCBS	BCBS	BCBS	BCBS	
		Choice BCZV 1500 80% VQ RX		Blue Choice MTBCP014 1500 80/60	Blue Choice MTBCB014 1500 80/60 BASIC	Blue Essentials MTBEE014 1500 80%	Blue Choice MTBCP007H 5000 100/70 H S A	
In-Network			Current / Renewal		Alternate 6	Alternate 7	Alternate 8	Alternate 9
Calendar Year Deductible (Individ	dual/Family)		\$1,500 / \$3,000		\$1,500 / \$4,500	\$1,500 / \$4,500	\$1,500 / \$4,500	\$5,000 / \$10,000
Maximum Out of Pocket (Individu	ual/Family)		\$5,000 / \$10,000		\$4,500 / \$13,500	\$4,500 / \$13,500	\$4,500 / \$13,500	\$5,000 / \$10,000
Coinsurance (Carrier / Member)			80% / 20%		80% / 20%	80% / 20%	80% / 20%	100% / 0%
Preventive Services			100% Covered		100% Covered	100% Covered	100% Covered	100% Covered
Inpatient Hospitalization (Member	r)		Deductible + 20%		Deductible + 20%	Deductible + 20%	Deductible + 20%	100% Covered after Deductible
Outpatient Surgery (Member)			Deductible + 20%		Deductible + 20%	Deductible + 20%	Deductible + 20%	100% Covered after Deductible
Emergency Room (Member)			\$250 Copay + 20%		\$500 Copay + Deductible + 20%	\$500 Copay + Deductible + 20%	\$500 Copay + Deductible + 20%	100% Covered after Deductible
Urgent Care (Member)			\$75 Copay		\$75 Copay	\$75 Copay	\$75 Copay	100% Covered after Deductible
Telemedicine			\$0 Copay		\$0 Copay	\$0 Copay	\$0 Copay	\$44 Copay
Physician Office Visit / Specialist	Copay	Under age 19 - PCP \$0 Copay; Specialist Designated Network \$25 Copay; Specialist Network \$50 Copay All others - PCP / Specialist Designated Network \$25 Copay; Specialist Network \$50 Copay		PCP \$35 Copay Specialist \$70 Copay	PCP \$35 Copay Specialist \$70 Copay	PCP \$35 Copay Specialist \$70 Copay	100% Covered after Deductible	
Lab and X-Ray		100% Covered		100% Covered	Deductible + 20%	Deductible + 20%	100% Covered	
Complex Imaging (MRI, CT Scan	1)		Deductible + 20%		Deductible + 20%	Deductible + 20%	Deductible + 20%	100% Covered after Deductible
Prescription Drug Copay - Retail		\$10 / \$40 / \$80		*Preferred Pharmacy \$0 / \$10 / \$50 / \$100 / \$150 / \$250 Non Preferred Pharmacy \$10 / \$20 / \$70 / \$120 / \$150 / \$250	*Preferred Pharmacy \$0 / \$10 / \$50 / \$100 / \$150 / \$250 Non Preferred Pharmacy \$10 / \$20 / \$70 / \$120 / \$150 / \$250	*Preferred Pharmacy \$0 / \$10 / \$50 / \$100 / \$150 / \$250 Non Preferred Pharmacy \$10 / \$20 / \$70 / \$120 / \$150 / \$250	100% Covered after Deductible	
Prescription Drug Copay - Mail O (90 day supply)	order	2.5x Retail Copay		3x Retail Copay	3x Retail Copay	3x Retail Copay	100% Covered after Deductible	
Out-of-Network			Out-Of-Network		Out-Of-Network	Out-Of-Network	Out-Of-Network	Out-Of-Network
Deductible (Individual/Family)					\$3,000 / \$9,000	\$3,000 / \$9,000		\$10,000 / \$20,000
Maximum Out of Pocket (Individu	ual/Family)	No	Out of Network Bend	efits	60% / 40%	60% / 40%	No Out of Network Benefits	70% / 30%
Coinsurance (Carrier / Member)	rier / Member)			Unlimited	Unlimited		Unlimited	
Monthly Premium Rates		Current	Renewal	w/ Concessions	Alternate 6	Alternate 7	Alternate 8	Alternate 9
Employee	55	\$548.59	\$655.57	\$600.71	\$521.12	\$494.80	\$474.70	\$341.26
Employee + Spouse	4	\$1,419.18	\$1,695.93	\$1,554.01	\$1,348.12	\$1,280.02	\$1,228.02	\$882.81
Employee + Child(ren)	33	\$896.00	\$1,070.73	\$981.13	\$851.14	\$808.15	\$775.31	\$557.36
Employee + Family	3	\$1,521.38	\$1,818.06	\$1,665.92	\$1,445.20	\$1,372.20	\$1,316.45	\$946.38
Monthly Pre	mium Total	\$69,981.31	\$83,628.34	\$76,630.14	\$66,477.32	\$63,119.34	\$60,555.14	\$43,532.38
Annualized Pre	emium Total	\$839,775.72	\$1,003,540.08	\$919,561.68	\$797,727.84	\$757,432.03	\$726,661.69	\$522,388.53
Rate	Increase %		19.5%	9.5%	-5.0%	-9.8%	-13.5%	-37.8%

#### Notes:

- Refer to attached plan summary for detailed benefit information
- Maximum out of pocket includes deductible and copays on alternate plans
- Hospital and certain outpatient procedures require precertification
- This is only an outline Contract provisions will be determined by the specific carrier
- Premiums are NOT bound and are subject to change if: There is a change in census, the effective date is deferred or if medical information was not previously disclosed.

\*PREFERRED PHARMACY - HEB, WALGREENS, WAL-MART
CVS IS OUT OF NETWORK; EFFECTIVE 1/1/21 SAM'S WILL NO LONGER BE IN NETWORK

BLUE ESSENTIALS NETWORK WILL REQUIRE A DESIGNATED PCP AND REFERRALS FOR SPECIALIST VISITS

\*Rates are contingent on all ancillary lines moving to BCBS (dental/vision/basic life/voluntary life)



Medical Market Overview Effective: January 1, 2021

Benefits			UHC		TML	Humana
		Choice BCZV 1500 80% VQ RX			Choice Plus 1500 80/50	NPOS Copay OPT 42 2000 80/50
In-Network			Current / Renewal		Alternate 10	Alternate 11
Calendar Year Deductible (Individu	ıal/Family)	\$1,500 / \$3,000			\$1,500 / \$3,000	\$2,000 / \$4,000
Maximum Out of Pocket (Individua	l/Family)		\$5,000 / \$10,000		\$5,000 / \$10,000	\$4,000 / \$8,000
Coinsurance (Carrier / Member)			80% / 20%		80% / 20%	80% / 20%
Preventive Services			100% Covered		100% Covered	100% Covered
Inpatient Hospitalization (Member)			Deductible + 20%		Deductible + 20%	Deductible + 20%
Outpatient Surgery (Member)			Deductible + 20%		Deductible + 20%	Deductible + 20%
Emergency Room (Member)			\$250 Copay + 20%	o o	\$250 Copay	\$350 Copay
Urgent Care (Member)			\$75 Copay		\$75 Copay	\$100 Copay
Telemedicine			\$0 Copay		\$0 Copay	\$30 Copay
Physician Office Visit / Specialist C	Copay	Under age 19 - PCP \$0 Copay; Specialist Designated Network \$25 Copay; Specialist Network \$50 Copay All others - PCP / Specialist Designated Network \$25 Copay; Specialist Network \$50 Copay			PCP \$30 Copay Specialist \$45 Copay	PCP \$30 Copay Specialist \$45 Copay
Lab and X-Ray			100% Covered		100% Covered	100% Covered
Complex Imaging (MRI, CT Scan)		Deductible + 20%			Deductible + 20%	Deductible + 20%
Prescription Drug Copay - Retail		\$10 / \$40 / \$80			\$10 / \$40 / \$70 / \$100 / \$150	\$10 / \$40 / \$70 / 25% / 35%
Prescription Drug Copay - Mail Ord (90 day supply)	der	2.5x Retail Copay		3x Retail Copay	2.5x Retail Copay	
Out-of-Network		Out-Of-Network		Out-Of-Network	Out-Of-Network	
Deductible (Individual/Family)	amily)		\$3,000 / \$6,000	\$6,000 / \$12,000		
Maximum Out of Pocket (Individua	I/Family)	No	No Out of Network Benefits 50% / 50%		50% / 50%	50% / 50%
Coinsurance (Carrier / Member)					Unlimited	\$12,000 / \$24,000
Monthly Premium Rates		Current	Renewal	w/ Concessions	Alternate 10	Alternate 11
Employee	55	\$548.59	\$655.57	\$600.71	\$599.06	\$585.45
Employee + Spouse	4	\$1,419.18	\$1,695.93	\$1,554.01	\$1,180.02	\$1,288.01
Employee + Child(ren)	33	\$896.00	\$1,070.73	\$981.13	\$1,027.76	\$1,112.37
Employee + Family	3	\$1,521.38	\$1,818.06	\$1,665.92	\$1,698.94	\$1,873.47
Monthly Prem	ium Total	\$69,981.31	\$83,628.34	\$76,630.14	\$76,681.28	\$79,680.41
Annualized Pren	nium Total	\$839,775.72	\$1,003,540.08	\$919,561.68	\$920,175.36	\$956,164.92
Rate II	ncrease %		19.5%	9.5%	9.6%	13.9%

#### Notes:

- Refer to attached plan summary for detailed benefit information
- Maximum out of pocket includes deductible and copays on alternate plans
- Hospital and certain outpatient procedures require precertification
- This is only an outline Contract provisions will be determined by the specific carrier
- $\hfill \blacksquare$  Premiums are NOT bound and are subject to change if: There is a change in census,

the effective date is deferred or if medical information was not previously disclosed.



Basic Life and AD&D Market Overview Effective: January 1, 2021

Benefits	U	BCBS*		
L'A LABOR			Ali d	
Life and AD&D	Current	Renewal	Alternate 1	
Basic Life Amount				
Class 1	\$25	5,000	\$25,000	
Class 2	\$25	5,000	\$25,000	
Age reduction				
at 65	3	5%	35%	
at 70	5	50%		
Dependent Life *	\$5,000	\$5,000 / \$1,000		
Rates	Current	Renewal	Alternate 1	
Rate Guarantee	1 Year	1 Year	2 Years	
Rate per \$1000	\$0.220	\$0.240	\$0.215	
Estimated Volume	\$2,428,750	\$2,428,750	\$2,428,750	
Dependent Life	\$1.29	\$1.29	\$1.29	
Monthly Premium	\$534.33	\$582.90	\$522.18	
Annual Premium	\$6,411.90	\$6,994.80	\$6,266.18	

#### Notes:

UHC - Birth to 14 days \$0; 15 days to 6 months \$1,000; 6 months to 26 years \$1,000 BCBS - Birth to 14 days \$1,000; 15 days to 6 months \$1,000; 6 months to 26 years \$1,000



Refer to attached plan summary for detailed benefit information

Voluntary Life and AD&D Market Overview Effective: January 1, 2021

		ts

#### **UHC**

#### BCBS\*

#### **Current / Renewal - RATE PASS**

Voluntary Life
Benefit Amount
Minimum Benefit
Maximum Benefit
Guarantee Issue Amount
Spouse Benefit Amount
Spouse Guarantee Issue
Child(ren) 15 days to 6 mo
Child(ren) 6 mos to 19 or 26
Benefit Reduction
Monthly Premium per \$1,000
less than 25
25 - 29
30 - 34
35 - 39
40 - 44
45 - 49
50 - 54
55 - 59
60 - 64
65 - 69
70 - 74
75 - 79
Dependent Life
Rate Guarantee

Includes	Current / Renewal - RATE PASS				
Includes AD&D					
\$10,000 increments					
\$10,000					
\$300,000, not to exceed	5x Base Annual Salary				
\$100,	,000				
\$5,000 to \$150,000 not employee					
\$20,0	000				
\$1,0	000				
\$10,0	000				
35% at age 65;	50% at age 70				
Employee	Spouse				
\$0.0	90				
\$0.090					
\$0.0	90				
\$0.0 \$0.1					
·	00				
\$0.1	00 20				
\$0.1 \$0.1	00 20 60				
\$0.1 \$0.1 \$0.1	00 20 60 240				
\$0.1 \$0.1 \$0.1 \$0.2	00 20 60 240 360				
\$0.1 \$0.1 \$0.2 \$0.3	00 20 60 240 360				
\$0.1 \$0.1 \$0.2 \$0.3 \$0.5	00 20 60 240 360 560				
\$0.1 \$0.1 \$0.2 \$0.3 \$0.5 \$0.7	00 20 60 240 360 360 770				
\$0.1 \$0.1 \$0.2 \$0.3 \$0.5 \$0.7	00 20 60 240 360 560 770 250				
\$0.1 \$0.1 \$0.2 \$0.3 \$0.5 \$0.7 \$1.2	00 20 60 240 360 360 770 250				

\$0.360 \$0.560 \$0.770 \$1.250 \$2.400 \$4.610 \$2.30 2 Years

#### Notes:

\*BCBS is offering an initial open enrollment up to the \$100K GI and Grandfathering current amounts up to \$300K.



Refer to attached plan summary for detailed benefit information

Voluntary Vision Market Overview Effective: January 1, 2021

Benefits		UHC	BCBS*	
		UHC Vision PPO	EyeMed	
Vision		In Network	In Network	
Exam - Once every 12 months				
Ophthalmologist		\$10	\$10	
Optometrist		\$10	\$10	
Materials Copay		\$10	\$10	
Lenses		Once every 12 months	Once every 12 months	
Single Vision				
Bifocal		4000/ efter Meterial Consu		
Trifocal		100% after Material Copay 100% after Material Copay		
Lenticular				
Frames		\$150 allowance + 30% over the allowance	\$150 allowance + 20% over the allowance	
Frame Allowance		Once every 24 months	Once every 24 months	
Contact Lenses (In lieu of other ey	yewear)	\$150 Allowance	\$150 Allowance + 15% off balance	
Contact Fitting and Evaluation		Up to \$60 Copay	\$0 Copay	
Rates		Current / Renewal - RATE PASS	Alternate 1	
Employee	34	\$9.62	\$9.04	
Employee / Spouse	10	\$19.25	\$17.19	
Employee / Children 40		\$18.29	\$18.09	
Family 19		\$28.73	\$26.60	
Monthly Premium		\$1,797.05	\$1,708.26	
Annual Premium Total		\$21,564.60	\$20,499.12	
Rate Increase		0%	-5%	

#### Notes:

- Refer to attached plan summary for detailed benefit information
- This is only an outline Contract provisions will be determined by the specific carrier



Dental Market Overview Effective: January 1, 2021

			BCBS*	BCBS*
		Passive PPO	Blue Care Dental	Blue Care Dental
Annual Maximum		\$1,500	\$1,500	\$1,500
Deductible				
Individual		\$50	\$50	\$50
Family		\$150	\$150	\$150
Type I - Preventive Services		100%	100%	100%
Type II - Basic Services		80%	80%	80%
Type III - Major Services		50%	50%	50%
Type IV - Orthodontia (Child)		N/A	50%	N/A
Orthodontia Limit			\$1,500	
Late Entrant Penalty		Yes	Yes	Yes
Annual Open Enrollment		Yes	Yes	Yes
Out of Network Reimbursement		90th	90th	90th
Endo - Basic or Major		Basic	Basic	Basic
Perio - Basic or Major		Basic	Basic	Basic
Simple Oral Surgery - Basic or Major		Basic	Basic	Basic
Periodontal tissue grafting		Included	Included	Included
Composite fillings covered on posterior/mo	olars	Not Included	Included	Included
Periodontal Maintenance/ cleanings (Separate or Included in Standard Cleanin	Periodontal Maintenance/ cleanings (Separate or Included in Standard Cleaning Limit)		Separate; 2 each	Separate; 2 each
Implants & supporting procedures		Included	Included	NOT INCLUDED
Rates - Monthly Per		Current / Renewal	Alternate 1	Alternate 2
Employee	34	\$33.25	\$33.83	\$31.89
Employee + Spouse	5	\$66.50	\$67.66	\$63.77
Employee + Child(ren)	18	\$84.79	\$83.99	\$73.51
Employee + Family	10	\$118.02	\$129.32	\$114.95
Monthly Premium		\$4,169.42	\$4,293.54	\$3,875.79
Annual Premium Total		\$50,033.04	\$51,522.48	\$46,509.48
Rate Increase		0%	3%	-7%

#### Notes:



Refer to attached plan summary for detailed benefit information

This is only an outline - Contract provisions will be determined by the specific carrier

#### **CITY COMPARISON**

#### **Benefits**

#### **In-Network**

Calendar Year Deductible (Individual/Family)

Maximum Out of Pocket (Individual/Family)

Coinsurance (Carrier / Member)

**City of Gonzales Current Coverage United Health Care** 

> \$1500 / \$3000 \$5,000 / \$10,000

> > 80% / 20%

**Gonzales County TAC Blue Cross Blue Shield** 

\$1,000 / \$3,000 \$3,000 / \$9,000

80% / 20%

**City of Luling United Health** 

\$1,500 / \$3,000

\$5000 / \$10,000

80% / 20%

#### **Benefits**

#### In-Network

Calendar Year Deductible (Individual/Family)

Maximum Out of Pocket (Individual/Family)

Coinsurance (Carrier / Member)

**City of Cuero TML** 

\$2500 in-network

\$ / \$4000

none

**City of Buda United Health Care** 

\$1,000 / \$2,000

\$6,500 / \$13,000

80% / 20%

**City of Bastrop United Health** 

\$1,000 / \$2,000

\$3,000 / \$6,000

90% / 10%

#### **Benefits**

#### **In-Network**

Calendar Year Deductible (Individual/Family)

Maximum Out of Pocket (Individual/Family)

Coinsurance (Carrier / Member)

TML

\$850 / \$1100

\$3350 / \$6700

**City of Yoakum** 

80% / 20% in network

# COUNCIL AGENDA ITEM BRIEFING DATA



**AGENDA ITEM** 

Discuss, Consider & Possible Action on Resolution #2020-120 Authorizing Gonzales Main Street, Inc. to add dedicated benches to Texas Hero Square and benches throughout the downtown.

DATE: November 12, 2020

## **TYPE AGENDA ITEM:**

Resolution

## **BACKGROUND:**

Gonzales Main Street, Inc. would like to add seating to the Texas Hero Square as well as the Main Street District of downtown Gonzales. They are requesting permission to add dedicated benches to the Texas Hero Square and benches throughout the Main Street District.

#### **POLICY CONSIDERATIONS:**

This beautification/city improvement is listed within the service agreement between the Gonzales Economic Development and Gonzales Main Street, Inc.

## **FISCAL IMPACT:**

Staff will research the costs of the benches if Council approves the request.

## **STAFF RECOMMENDATION:**

Staff respectfully requests the approval of this resolution.

#### **RESOLUTION NO. 2020-120**

A RESOLUTION OF THE CITY COUNCIL OF THE CITY OF GONZALES, TEXAS AUTHORIZING GONZALES MAIN STREET INC. TO ADD DEDICATED BENCHES TO TEXAS HERO SQUARE AND BENCHES THROUGHOUT THE MAIN STREET DISTRICT.

**WHEREAS,** Gonzales Main Street, Inc. would like to add seating to the Texas Hero Square as well as the Main Street District of downtown Gonzales. They are requesting permission to add dedicated benches to the Texas Hero Square and benches throughout the Main Street District. and,

**WHEREAS** the City Council hereby finds that said improvements increase the ambience of the City of Gonzales and serve a public purpose.

## NOW, THEREFORE, BE IT RESOLVED BY THE CITY COUNCIL OF THE CITY OF GONZALES, TEXAS:

- Section 1. The recitals contained in the preamble hereof are hereby found to be true, and such recitals are hereby made a part of this Resolution for all purposes and are adopted as a part of the judgment and findings of the City Council.
- Section 2. The City Council of the City of Gonzales, Texas hereby authorizes the Gonzales Main Street to add dedicated benches to Texas Hero Square and throughout the Main Street District.
- Section 3. All resolutions or parts thereof, which are in conflict or inconsistent with any provision of this Resolution are hereby repealed to the extent of such conflict, and the provisions of this Resolution shall be and remain controlling as to the matters resolved herein.
- Section 4. This Resolution shall be construed and enforced in accordance with the laws of the State of Texas and the United States of America.
- Section 5. If any provision of this Resolution or the application thereof to any person or circumstance shall be held to be invalid, the remainder of this Resolution and the application of such provision to other persons and circumstances shall nevertheless be valid, and the City Council hereby declares that this Resolution would have been enacted without such invalid provision.
- Section 6. It is officially found, determined, and declared that the meeting at which this Resolution is adopted was open to the public and public notice of the time, place, and subject matter of the public business to be considered at such meeting, including this Resolution, was given, all as required by Chapter 551, Texas Government Code, as amended.

Section 7. is so resolved.	This Resolution shall be in force and effect from and after its final passage, and it
PASSED ANI	O APPROVED this 12 <sup>th</sup> day of November 2020.
ATTEST:	Mayor, Connie L. Kacir
Kristi Gilbert,	City Secretary

# COUNCIL AGENDA ITEM BRIEFING DATA



DATE: November 12, 2020

## **TYPE AGENDA ITEM:**

Resolution

## **AGENDA ITEM**

Discuss, Consider & Possible Action on Resolution #2020-121 Approving the Recommendation of the Gonzales Convention & Visitor Bureau to Approve Funding for the Design, Fabrication and Installation of Eight Interpretive Panels, Under the Advisement of Preservation Gonzales, Inc., on the Historic Downtown Square, not to exceed the amount of \$8,610.00.

#### **BACKGROUND:**

During the Summer of 2020, City of Gonzales City leadership asked for a committee to be formed within the community that would include the Gonzales Historical Commission, the Edwards Association and others. The focus of this committee was Gonzales' African American history and how to honor historic dates, figures and sites on our Historic Downtown Square, commonly but not formally known as "Confederate Square".

After many hours of research and planning, the committee has finalized a collection of eight interpretive panels, with the locations approved by City Council in August 2020. These panels will focus on various aspects of Gonzales' African American history and serve to tell a more well-rounded story of the City's history. This project will be an asset not only to the residents of Gonzales, but to visitors to the community as well, as it enhances the heritage tourism offerings of the destination.

At its October meeting, the Gonzales Convention and Visitor Bureau Advisory Board approved a recommendation to be made to the Gonzales City Council to fund the design, fabrication and installation of the interpretive panels with hotel occupancy taxes. No action with regard to design approval has been taken yet.

#### **POLICY CONSIDERATIONS:**

N/A

#### **FISCAL IMPACT:**

\$8,610.00 from line item 7-811.504. A budget amendment will be presented at a later date.

#### **STAFF RECOMMENDATION:**

Staff respectfully recommends the approval of this resolution and direction on the process for design approval.

#### **RESOLUTION NO. 2020-121**

A RESOLUTION OF THE CITY COUNCIL OF THE CITY OF GONZALES, TEXAS, APPROVING THE RECOMMENDATION OF THE GONZALES CONVENTION & VISITOR BUREAU TO APPROVE FUNDING FOR THE DESIGN, FABRICATION AND INSTALLATION OF EIGHT INTERPRETIVE PANELS, UNDER THE ADVISEMENT OF PRESERVATION GONZALES, INC ON THE HISTORIC DOWNTOWN SQUARE, NOT TO EXCEED THE AMOUNT OF \$8,610.00; AND ESTABLISHING AN EFFECTIVE DATE.

WHEREAS, in the Summer of 2020, City leadership requested that a committee be formed that could research the African American history of Gonzales and provide future advisement on how said history could be included and honored on the historic downtown square, commonly but not formally referred to as "Confederate Square"; and

WHEREAS, said committee presented a project to the City of Gonzales City Council that would consist of eight interpretive panels to be strategically placed on said Square. The content of each panels highlights the contributions of the African American community in Gonzales, historic sites and individuals; and

**WHEREAS**, the Gonzales City Council approved the locations of the eight interpretive panels during their August 13, 2020 Council Meeting; and

**WHEREAS,** pursuant to state statutes and its home rule charter, the City has adopted a municipal hotel occupancy tax on occupants of hotels within the City; and,

**WHEREAS**, the City is required to use such local hotel occupancy taxes for promoting tourism and the convention and hotel industry in the manner set forth in Chapter 351 of the Texas Tax Code; and,

WHEREAS, at their October 2020 meeting, the Gonzales Convention and Visitor Bureau Advisory Board approved a recommendation to be made to the Gonzales City Council to fund the design, fabrication and installation of the interpretive panels with hotel occupancy taxes; and, WHEREAS, the City Council hereby finds that expending the funds contemplated in the manner required by the Texas Tax Code is in the best interest of the City and its citizens, and serves a public purpose.

## NOW, THEREFORE, BE IT RESOLVED BY THE CITY COUNCIL OF THE CITY OF GONZALES, TEXAS:

Section 1. The recitals contained in the preamble hereof are hereby found to be true, and such recitals are hereby made a part of this Resolution for all purposes and are adopted as a part of the judgment and findings of the City Council.

Section 2. The City Council of the City of Gonzales, Texas hereby approves the Gonzales Convention and Visitor Bureau's recommendation to authorize the City Manage to approve the design, fabrication and installation of eight interpretive panels, under the advisement of Preservation Gonzales, Inc., on the historic downtown Square, not to exceed the amount of \$8,610.00.

- Section 3. All resolutions or parts thereof, which are in conflict or inconsistent with any provision of this Resolution are hereby repealed to the extent of such conflict, and the provisions of this Resolution shall be and remain controlling as to the matters resolved herein.
- Section 4. This Resolution shall be construed and enforced in accordance with the laws of the State of Texas and the United States of America.
- Section 5. If any provision of this Resolution or the application thereof to any person or circumstance shall be held to be invalid, the remainder of this Resolution and the application of such provision to other persons and circumstances shall nevertheless be valid, and the City Council hereby declares that this Resolution would have been enacted without such invalid provision.
- Section 6. It is officially found, determined, and declared that the meeting at which this Resolution is adopted was open to the public and public notice of the time, place, and subject matter of the public business to be considered at such meeting, including this Resolution, was given, all as required by Chapter 551, Texas Government Code, as amended.

Section 7. This Resolution shall be in force and effect from and after its final passage, and it is so resolved.

PASSED AND APPROVED this 12th day of November 2020.

	Mayor, Connie L. Kacir	
ATTEST:		
Kristi Gilbert, City Secretary		

# COUNCIL AGENDA ITEM BRIEFING DATA



#### **AGENDA ITEM**

Discuss, Consider & Possible Action on Resolution #2020-122 Approving to Contract out Sweep Across Texas to Sweep all City streets and Consider Frequency options of street sweeping.

DATE: November 12, 2020

## **TYPE AGENDA ITEM:**

Resolution

## **BACKGROUND:**

The City of Gonzales interviewed two (2) companies, Sweep Across Texas and BMP Specialist, both which are out of the Austin Area. Each sweep would include all city streets but not including State Highways 90A and 183. Sweep Across Texas is based on a 40-hour work week, BMP Specialist is based on a 50-hour work week. Listed below are the cost comparison for each:

#### **Sweep Across Texas**

#### **BMP Specialist**

Quarterly (4)	\$ 4,125.00 / \$ 16.500	Quarterly (4)	\$ 6,360 / \$ 25,440
Every other month (6)	\$ 3,713.00 / \$ 22,278	Every other month (6)	\$ 6,360 / \$ 38,160
Every 6 weeks (9)	\$ 3,507.00 / \$ 31,563	Every 6 weeks (9)	\$ 6,360 / \$ 57,249
Monthly (12)	\$ 3,300.00 / \$ 39,600	Monthly (12)	\$ 6,360 / \$ 76,320

## **POLICY CONSIDERATIONS**

The City Manager requires Council approval to execute contracts in excess of \$25,000.

## **FISCAL IMPACT:**

This Agenda Item will expend at the Monthly rate option of \$39,600 per year, and not to exceed the allowed budget of \$40,000. I have verified with the Finance Department the availability of these funds in Account# 100-7-603-411 in the 2020-2021 Fund(s).

## **ATTACHMENTS**

Pricing from Sweep Across Texas Pricing from BMP Specialist

## **STAFF RECOMMENDATION:**

Staff respectfully request approval to Contract with Sweep Across Texas for the Monthly rate of \$3,300.00 a week for the total of \$39,600.00 yearly cost. If City Council has any questions or concerns, I will be glad to answer them.

#### **RESOLUTION NO. 2020-122**

A RESOLUTION OF THE CITY COUNCIL OF THE CITY OF GONZALES, TEXAS AUTHORIZING THE CITY MANAGER TO EXECUTE A CONTRACT WITH SWEEP ACROSS TEXAS FOR REGULAR STREET SWEEPING SERVICES; AND ESTABLISHING AN EFFECTIVE DATE.

**WHEREAS**, the City Council discussed contracting for street sweeping services during planning sessions for the Fiscal Year 2020-2021 Budget; and,

**WHEREAS**, the pricing for the street sweeping services was obtained through interviewing two companies; and,

**WHEREAS**, the budgeted amount for street sweeping services in the 2020-2021 Fiscal Year is \$40,000; and,

**WHEREAS**, the total cost of street sweeping services provided \_[quarterly, bimonthly, every six weeks or monthly]\_\_\_\_\_ is \$\_\_\_\_\_\_; and,

**WHEREAS**, the City Council hereby finds that contracting for street sweeping services is in the best interest of the health, safety and welfare of the citizens of the City of Gonzales.

## NOW, THEREFORE, BE IT RESOLVED BY THE CITY COUNCIL OF THE CITY OF GONZALES, TEXAS:

- Section 1. The recitals contained in the preamble hereof are hereby found to be true, and such recitals are hereby made a part of this Resolution for all purposes and are adopted as a part of the judgment and findings of the City Council.
- Section 2. The City Council of the City of Gonzales, Texas hereby authorizes the City Manager to execute a contract with Sweep Across Texas for\_[quarterly, bimonthly, every six weeks or monthly]\_ in an amount not to exceed \$\_\_\_\_\_\_.
- Section 3. All resolutions or parts thereof, which are in conflict or inconsistent with any provision of this Resolution are hereby repealed to the extent of such conflict, and the provisions of this Resolution shall be and remain controlling as to the matters resolved herein.
- Section 4. This Resolution shall be construed and enforced in accordance with the laws of the State of Texas and the United States of America.
- Section 5. If any provision of this Resolution or the application thereof to any person or circumstance shall be held to be invalid, the remainder of this Resolution and the application of such provision to other persons and circumstances shall nevertheless be valid, and the City Council hereby declares that this Resolution would have been enacted without such invalid provision.

Section 6. It is officially found, determined, and declared that the meeting at which this Resolution is adopted was open to the public and public notice of the time, place, and subject matter of the public business to be considered at such meeting, including this Resolution, was given, all as required by Chapter 551, Texas Government Code, as amended.

Section 7. This Resolution shall be in force and effect from and after its final passage, and it is so resolved.

PASSED AND APPROVED this 12th day of November 2020.

	Connie Kacir, Mayor	
ATTEST:		
Kristi Gilbert, City Secretary		



1512 Dungan Lane Austin, Texas 78754 (512) 989-3111 office (512) 738-2932 direct chris@sweepacrosstexas.com

#### Parking Lot Sweeping \* Street Sweeping \* Porter Service \* Pressure Cleaning \* Window Washing

DATE: 10/21/2020 PHONE: 830.672.2815

TO: Todd Remscel EMAIL:tremschel@gonzales.texas.gov

City of Gonzales JOB SITE: City of Gonzales

1916 N. St. Joseph Street Gonzales, Texas 78629

We propose to furnish all labor, materials, equipment, and services required to complete the following work on the above referenced job:

#### **SWEEPING SERVICES:**

Sweep city streets on the frequency option selected below: (TAX EXEMPT)

Quarterly: \$ 4,125.00 per sweep
 Every other month: \$ 3,713.00 per sweep
 Every 6 weeks: \$ 3,507.00 per sweep
 Monthly: \$ 3,300.00 per sweep

Special scope sweeping: \$ 125.00 per hour with two (2) hour minimum

Notes: City to provide access to dump location at no additional expense to Sweep Across Texas. Add-on sweeps will be billed at contract pricing.

THE ABOVE WORK SHALL BE COMPLETED IN A SUBSTANTIAL AND WORKMANLIKE MANNER FOR THE SUM ABOVE PLUS APPLICABLE SALES TAX.

Any deviations or alteration from the above specifications which involve extra cost of materials or labor will be executed only upon written orders for same and will become an extra charge in addition to the basic sum noted above. All agreements must be made in writing.

Sweep Across Texas agrees to carry WORKERS' COMPENSATION, PUBLIC LIABILITY AND PROPERTY DAMAGE INSURANCE upon the labor furnished under this proposal. Any additional charge will be added to this estimate for waiver of subrogation and additional insured riders.

Payment for all work undertaken as noted above will be due upon completion of work and submission of our invoice. Your signed acceptance of this proposal constitutes a contract between you and Sweep Across Texas. This agreement may be terminated by either party with 30 days advance written notice.

	Respectively submitted
	Chris Whitaker
	Sweep Across Texas
ACCEPTED BY:	Direct: (512) 738-2932

## **BMP SPECIALIST**

#### CEDER PARK, TX

This is a rough cost estimate to contract out street sweeping for the City of Gonzales.

BMP uses Tymco model 600 Regenerative Air Sweepers

This is the same model we were quoted for out 2020-2021 Budget

BMP Specialist has quoted this information.

There rate is \$120 an hour, min 2 hrs.

This is what they recommended for Gonzales:

Sweeping entire town would take 1 week, not calculating any heavy debris areas.

10 hrs a day for the week for a total of 50 hrs. a week.

Sweeping once every 3 months, quarterly per year.

Travel time from Cedar Park to Gonzales would add roughly additional 3hrs. Round trip.

So doing the math:

50 hrs a week for 4 times a year = 200 hrs per year + 12 hrs in travel time.

For a total of 50 hrs x 4 = 200 hrs + 12 x \$120 an hour = \$25,440 per year.

FYI, Shiner Tx averages \$4000 / \$6000 per week, December being one of the higher months

# COUNCIL AGENDA ITEM BRIEFING DATA



**AGENDA ITEM** 

Discuss, Consider & Possible Action on Resolution #2020-123 Approving an Airport Courtesy Car Use Policy and Authorizing the Use of a City Owned Vehicle as a Courtesy Car.

DATE: November 12, 2020

## **TYPE AGENDA ITEM:**

Resolution

### **BACKGROUND:**

The Airport Advisory Board Members agree that a courtesy car for the airport is beneficial for the airport, as well as our downtown businesses. Users will now have the ability conduct business in town as well as going to JB Wells for Jr. High Finals, eat at our BBQ restaurants, shop our downtown stores, going to the bank to sign paperwork so that they can close on a house, and to look at vacant buildings for purchase and potentially buying.

The attached resolution approves a Courtesy Car Use Policy and authorizes the use of a city owned vehicle as a courtesy car. Staff plans to use the next operable police vehicle that is taken out of regular service as the courtesy vehicle. Staff is asking for Council direction on what would be defined as "short trips" in the policy and time of use. For example, within a five-mile radius of the center of town or within city limits.

## **POLICY CONSIDERATIONS:**

This is a new policy that will be established to enhance services to users of the airport and increase the economic impact to the town.

## **FISCAL IMPACT:**

The car that has been designated by the Police Department to be used as the courtesy vehicle has a value of \$7,500. This will not increase the City's auto liability insurance premiums.

## **ATTACHMENTS:**

Airport Courtesy Car Agreement

## **STAFF RECOMMENDATION:**

Staff is seeking Council direction on this item with regard to definition of short trips and length of use.

#### **RESOLUTION NO. 2020-123**

A RESOLUTION OF THE CITY COUNCIL OF THE CITY OF GONZALES, TEXAS APPROVING AN AIRPORT COURTESY CAR USE POLICY AND AUTHORIZING THE USE OF A CITY OWNED VEHICLE AS A COURTESY CAR; AND ESTABLISHING AN AFFECTIVE DATE.

**WHEREAS**, the Airport Advisory Board has determined it is beneficial for users of the airport to have access to a courtesy car to access businesses and establishments within the City of Gonzales and has made a recommendation to the City Council for the same; and,

**WHEREAS** the City Council hereby finds that adopting a Courtesy Car Use Policy and designating an out of service police vehicle for the use of a courtesy car is in the best interest of the City of Gonzales and serves a public purpose.

## NOW, THEREFORE, BE IT RESOLVED BY THE CITY COUNCIL OF THE CITY OF GONZALES, TEXAS:

- Section 1. The recitals contained in the preamble hereof are hereby found to be true, and such recitals are hereby made a part of this Resolution for all purposes and are adopted as a part of the judgment and findings of the City Council.
- Section 2. The City Council of the City of Gonzales, Texas hereby adopts the Courtesy Car Use Policy attached as Exhibit A.
- Section 3. The City Council authorizes the use of an out of service police vehicle to be used as a courtesy car.
- Section 3. All resolutions or parts thereof, which are in conflict or inconsistent with any provision of this Resolution are hereby repealed to the extent of such conflict, and the provisions of this Resolution shall be and remain controlling as to the matters resolved herein.
- Section 4. This Resolution shall be construed and enforced in accordance with the laws of the State of Texas and the United States of America.
- Section 5. If any provision of this Resolution or the application thereof to any person or circumstance shall be held to be invalid, the remainder of this Resolution and the application of such provision to other persons and circumstances shall nevertheless be valid, and the City Council hereby declares that this Resolution would have been enacted without such invalid provision.
- Section 6. It is officially found, determined, and declared that the meeting at which this Resolution is adopted was open to the public and public notice of the time, place, and subject matter of the public business to be considered at such meeting, including this Resolution, was given, all as required by Chapter 551, Texas Government Code, as amended.

Section 7. is so resolved.	This Resolution shall be in force and effect from and after its final passage, and it
PASSED ANI	O APPROVED this 12 <sup>th</sup> day of November 2020.
ATTEST:	Mayor, Connie L. Kacir
Kristi Gilbert,	City Secretary

## **Roger M. Dreyer Memorial Airport**

~ Courtesy Car Use Policy ~

Welcome to the City of Gonzales Roger M. Dreyer Memorial Airport! The Courtesy Car is for the complementary use of visitors to our airport. The following policy applies to your use of the Courtesy Car.

- 1. Use of the car is on a first-come, first-serve basis, 7 days a week by pilots over the age of 21 who visit the Roger M. Dreyer Memorial Airport via airplane.
- 2. Prior to using the Courtesy Car, users must fill out the "Airport Courtesy Car Use Agreement" form which indemnifies the City from all claims regarding their use of the courtesy car. Failure to either fill out the form completely or use by persons other than visiting pilots with a plane of the ground in Gonzales will be deemed as "unauthorized use of a vehicle" and may be prosecuted.
- 3. Use of the car is limited to short trips in the Gonzales area (five mile radius from the center of town). Generally, the Courtesy Car is not to be driven outside of the City Limits.
- 4. Please limit your use of the car to no more than two hours. Overnight use of the car may be arranged in special circumstances by contacting City Manger at 830-672-2815 ext.1200.
- 5. Every attempt is made to keep the car full of gasoline; however, you are responsible for purchasing any additional gasoline if required. We ask that you top off the tank before returning it to the Arrival/Departure building.
- 6. Make sure you leave the car in a condition as good as or better than when you started using it no snacks or beverages in the car.
- 7. While using the courtesy car, drivers are required to follow all applicable laws of the State of Texas. A valid driver's license is required.
- 8. Drivers are prohibited from the consumption of any alcohol or other chemical which may impair driving ability immediately before or during the period in which he/she is in possession of the courtesy car
- 9. Drivers are to refrain from the use of a cellular phone to talk, text message while operating the courtesy car.
- 10. Users are solely responsible for any legal action which may stem from their use of the courtesy car, including tickets, lawsuits, or repair costs.
- 11. In cases where the courtesy car is returned damaged, airport staff, with the assistance of the City Attorney, will be responsible for filing a claim and arranging for the repair of the damage.

Please fill out one of the blank "Airport Courtesy Car Use Agreement" forms inside this key box and then leave it in the box. The car keys are in the key box - please put them back in the key box after use.

## Thank you for visiting Gonzales!

Airport Courtesy Car Use Agreement – 11/4/20

#### **AIRPORT COURTESY CAR USE AGREEMENT**

The City of Gonzales, a Texas municipality, provides Airport Courtesy Cars for use by pilots from out of town at the Roger M. Dreyer Memorial Airport. In exchange for use of this car, I agree to the following terms and conditions:

<ul> <li>Chevrolet Tahoe Lic</li> </ul>	ense Number	###-###
---	-------------	---------

- 1. **Nomenclature**: *I, me* and *my* refer to the person who signs the agreement.
- 2. **When and Where I will Return the Car**: I will return the car to Roger M. Dreyer Memorial Airport by the time indicated below. I will return it sooner on the City of Gonzales/Roger M. Dreyer Memorial Airport demand. In any event, I will return the car within twenty-four hours unless I receive verbal approval from the City Manager or Airport Manager.
- 3. **Responsibility for Injury to Persons or Damage to Property**: I understand that I am responsible for any injury to any person or damage to any property arising from the City of Gonzales/Roger M. Dreyer Memorial Airport auto while the City of Gonzales/Roger M. Dreyer Memorial Airport auto is entrusted to me, whether or not I am the driver at the time of the injury or damage and regardless of fault.

I agree to be responsible for any damage to the City of Gonzales/Roger M. Dreyer Memorial Airport auto while it is entrusted to me arising from such things as, but not limited to, collision, theft, vandalism, and including towing or storage charges.

I also certify that I have inspected the City of Gonzales/Roger M. Dreyer Memorial Airport auto. I confirm no warranties have been made to me by the City of Gonzales/Roger M. Dreyer Memorial Airport as to its condition and my use of the City of Gonzales/Roger M. Dreyer Memorial Airport auto is understood to be on an "as is" basis and at my own risk. If I should notice any defects while driving the City of Gonzales/Roger M. Dreyer Memorial Airport auto I will immediately notify the City of Gonzales/Roger M. Dreyer Memorial Airport of the nature of the defect so it can be corrected. Further, if the defect, in my judgment, presents any safety hazard I will not drive the car until the City of Gonzales/Roger M. Dreyer Memorial Airport has been notified and can make arrangements for return or repair of the car.

To the extent allowed under my insurance policy, I hereby waive any rights of subrogation against the City of Gonzales/Roger M. Dreyer Memorial Airport for loss or injury arising from use of the City of Gonzales/Roger M. Dreyer Memorial Airport entrusted auto.

- 4. **Gasoline and Maintenance**: Donations to the maintenance fund are welcomed, as there are no rental or mileage charges for use of the car.
- 5. **Fines and Expenses**: I will pay all fines, court cost and recovery expenses for parking, traffic, and other violations, including towing and storage charges.
- 6. **Who May Drive the Car**: I will let no one else use the car unless, and until, he or she signs an Airport Courtesy Car Use Agreement with the City of Gonzales/Roger M. Dreyer Memorial Airport?
- 7. **Insurance**: I certify that I have valid automobile insurance which covers any and all use of the City of Gonzales/Roger M. Dreyer Memorial Airport auto while it is entrusted to me and that such insurance has per occurrence coverage limits of not less than \$100,000 per person, \$300,000 for all bodily injury, and \$50,000 for damage to property of others. I further certify my insurance policy provides coverage sufficient to meet the minimum requirements set by Texas' mandatory insurance law, including Texas Auto Personal Injury Protection coverage, and Texas Uninsured/Underinsured Motorist coverages.
- 8. **Indemnification**: I agree to hold the City of Gonzales/Roger M. Dreyer Memorial Airport harmless and indemnify the City of Gonzales/Roger M. Dreyer Memorial Airport against any loss, liability, and/or expense that the City of Gonzales/Roger M. Dreyer Memorial Airport incurs arising out of the use of the car while it is entrusted to me under this agreement.
- 9. **Repossessing the Car**: The City of Gonzales/Roger M. Dreyer Memorial Airport can repossess the car anytime it is found illegally parked, being used to violate the law or terms of this agreement or appears to be abandoned. The City of Gonzales/Roger M. Dreyer Memorial Airport can repossess the auto anytime if it is discovered I made a misrepresentation to Airport Courtesy Car Use Agreement -11/4/20

obtain the car. The City of Gonzales/Roger M. Dreyer Memorial Airport need not notify me in advance. In the event the car is repossessed, I agree to pay the actual and reasonable cost incurred by the City of Gonzales/Roger M. Dreyer Memorial Airport to repossess the vehicle.

- 10. **Collections**: All charges, fees, and expenses, including payment for loss of or damage to the car are due on the City of Gonzales/Roger M. Dreyer Memorial Airport demand. If I do not pay all charges when due, I agree to pay a late charge of 1-1/2% per month, or as permitted by law on the past due balance. I will pay any collection costs, including a service charge for any check which is not honored by a financial institution and the City of Gonzales/Roger M. Dreyer Memorial Airport reasonable attorney's fees, if I don't pay any amount when due. If the law permits, the City of Gonzales/Roger M. Dreyer Memorial Airport my contact me or my employer at my place of business about payment. I understand that my aircraft may be held as collateral until any of the previous claims are resolved.
- 11. **Property in the Car**: I am responsible for loss or damage to any property in or on the car, in any service vehicle, on the City of Gonzales/Roger M. Dreyer Memorial Airport premises, or received or handled by the City of Gonzales/Roger M. Dreyer Memorial Airport, regardless of who is at fault. I will be responsible to the City of Gonzales/Roger M. Dreyer Memorial Airport for claims by others for loss or damage.
- 12. **Changes**: Any change in this indemnity agreement or the City of Gonzales/Roger M. Dreyer Memorial Airport rights must be in writing and signed by the City Manager or the Airport Manager.

CAUTION: I ACKNOWLEDGE THAT THE CITY OF GONZALES/ROGER M. DREYER MEMORIAL AIRPORT PROVIDES NO INSURANCE COVERAGE OF ANY KIND WHATSOEVER FOR ME OR ANYONE, EXCEPT THE CITY OF GONZALES, WHILE THE CITY OF GONZALES/ROGER M. DREYER MEMORIAL AIRPORT AUTO IS ENTRUSTED TO ME.

Signing this form certifies that he/she has a valid driver's license and will comply with any restrictions to which that license is subject. This agreement remains in force for all subsequent use of any Roger M. Dreyer Memorial Airport Courtesy Car or loaned vehicle by the below signed.

	Dated:	Phone Number(s)	
Signature			
	My Insurance (	Carrier:	
Printed Name			
	My Policy Num	ber:	
Address			
	My Ins	urance Agent:	
City/State/ZIP			
My Driver's License:		Aircraft N Number:	
Number	State		
	Reserv	red for Office Use	
Car Checked Out://	_	Time:a.m./p.m.	
Car to be Returned by:/		Time: a.m./p.m.	
Car Returned:/		Time: a.m./p.m.	
Airport Courtesy Car Use Agreement	: <b>- 11/4/20</b>		

# COUNCIL AGENDA ITEM BRIEFING DATA



## **AGENDA ITEM**

Discuss, Consider & Possible Action Approving Resolution #2020-124 Authorizing Appointments to the Main Street Advisory Board.

**DATE: NOVEMBER 12, 2020** 

## **TYPE AGENDA ITEM:**

Resolution

#### **BACKGROUND:**

Two members from the Main Street Board recently submitted their resignation. Debbie Toliver resigned leaving a vacancy for an unexpired term ending September 30, 2021. Connie Dolezal resigned leaving a vacancy for an unexpired term ending September 30, 2022.

The following individuals applied for the Main Street Advisory Board in August and were not appointed

Britney Caka Christine Presley Daniel Garza Pamela Jackson

## **POLICY CONSIDERATIONS:**

This year, the policy has changed slightly to require the signed receipt of understanding of the Code of Ethics at the time of application.

## **FISCAL IMPACT:**

None

## **STAFF RECOMMENDATION:**

Staff respectfully requests City Council action deemed appropriate

#### **RESOLUTION NO. 2020-124**

A RESOLUTION OF THE CITY COUNCIL OF THE CITY OF GONZALES, TEXAS AUTHORIZING APPOINTMENTS TO THE MAIN STREET ADVISORY BOARD; ESTABLISHING AN EFFECTIVE DATE.

WHEREAS, the City Council shall have the power to appoint the members of all boards and commissions; and

**WHEREAS**, the boards and commissions shall have all powers and duties created by the charter, city ordinance or by law; and

**WHEREAS**, there are two vacancies on the Main Street Advisory Board due to the resignation of Connie Dolezal and Debbie Toliver; and

**WHEREAS**, the City Council hereby finds that filling the vacancies is in the best interest of the City and its citizens, and serves a public purpose.

## NOW, THEREFORE, BE IT RESOLVED BY THE CITY COUNCIL OF THE CITY OF GONZALES, TEXAS:

- Section 1. The recitals contained in the preamble hereof are hereby found to be true, and such recitals are hereby made a part of this Resolution for all purposes and are adopted as a part of the judgment and findings of the City Council.
- Section 2. The City Council of the City of Gonzales, Texas hereby appoints \_\_\_\_\_\_\_ to a one-year unexpired term ending September 30, 2021 and appoints \_\_\_\_\_\_ to a two-year unexpired term ending September 30, 2022.
- Section 3. All resolutions or parts thereof, which are in conflict or inconsistent with any provision of this Resolution are hereby repealed to the extent of such conflict, and the provisions of this Resolution shall be and remain controlling as to the matters resolved herein.
- Section 4. This Resolution shall be construed and enforced in accordance with the laws of the State of Texas and the United States of America.
- Section 5. If any provision of this Resolution or the application thereof to any person or circumstance shall be held to be invalid, the remainder of this Resolution and the application of such provision to other persons and circumstances shall nevertheless be valid, and the City Council hereby declares that this Resolution would have been enacted without such invalid provision.
- Section 6. It is officially found, determined, and declared that the meeting at which this Resolution is adopted was open to the public and public notice of the time, place, and subject matter of the public business to be considered at such meeting, including this Resolution, was given, all as required by Chapter 551, Texas Government Code, as amended.

Section 7. is so resolved.	This Resolution shall be in force and effect from and after its final passage, and it
PASSED AN	D APPROVED this 12 <sup>th</sup> day of November 2020.
ATTEST:	Mayor, Connie L. Kacir
	City Secretary



Gonzales Main Street, Inc. P.O. Box 547 Gonzales, Texas 78629 830-672-2815 EXT 1501 Cell: 830-263-0118

October 27, 2020

Madam Mayor Connie Kacir & Gonzales City Council 820 Saint Joseph Street Gonzales, TX 78629

RE: Board Members

The Gonzales Main Street Advisory Board held a special call meeting on October 20, 2020 at 5:00 PM located at the Texian Heritage Center. At this meeting, we were informed two (2) of our current Board Members turned in their resignations:

- 1. Connie Dolezal
- 2. Debbie Toliver

Please see the attached emails:

As the Chairman of the Gonzales Main Street Advisory Board, I ask that Council please consider appointing two additional Board Members to the Advisory Board to fill the vacant positions.

Well

Sincerely Yours,

Greg Webb

Gonzales Main Street Chairman

#### Liz Reiley

From:

City Secretary

Sent:

Thursday, October 22, 2020 11:45 AM

To:

connie@shear-designs.com; Liz Reiley; Gregory Webb

Subject:

RE: resignation

Thank you, Connie.

Kristi Gilbert, TRMC, CMC, CPM
Administrative Services Director/City Secretary
City of Gonzales
citysecretary@gonzales.texas.gov
Ph. 830-672-2815 ext 1800

Attention Public Officials! Reply All of this e-mail could lead to violations of the Texas Open Meetings Act. Please reply only to the sender.

From: Connie Dolezal < connie@shear-designs.com>

Sent: Wednesday, October 21, 2020 8:58 AM

To: City Secretary <citysecretary@gonzales.texas.gov>; Liz Reiley <LReiley@gonzales.texas.gov>; Gregory Webb

<gwebb@gvec.net>
Subject: resignation

I am resigning from the Main Street board effective 10/21/2020. I have been on the board 10 years and it's time for me leave. I have really enjoyed working with everyone. Also I can help with the Christmas decorating if needed. Thanks

Connie Dolezal
Shear Designs Boutique
805 St. Joseph Street
Gonzales, TX 78629

Phone: 830-672-9200

Connie@shear-designs.com

#### **Liz Reiley**

From:

Debbie Toliver <toliver\_debbie@yahoo.com>

Sent:

Monday, October 19, 2020 11:02 AM

To:

Liz Reiley

Cc: Subject:

Greg Webb resignation

#### Dear Liz and Greg,

I am writing this letter of resignation with a sad heart but for many reasons I am resigning as a board member from Gonzales Mainstreet. I have enjoyed being a part of Mainstreet for 12 years seeing many events come to life like the summer concert series that I was a part of and watching it grow each year.

Liz you are doing a great job I wish you all the best and success you have what it takes, you are an awesome lady. Greg thank you for all you do you are an awesome chairman.

1

Good luck to all board members in all events, remember work together that is the key to success.

Effective today 10-19-20 I resign.

I am here for you if you have any questions or help.

Thank you,

**Debbie Toliver** 

Sent from Yahoo Mail on Android

# COUNCIL AGENDA ITEM BRIEFING DATA



#### **AGENDA ITEM**

Discuss, Consider & Possible Action on Resolution #2020-125 Approving Annex K – Public Works and Engineering and Annex P – Hazard Mitigation for the Gonzales Independent School District Hazard Mitigation Plan

DATE: November 12, 2020

## **TYPE AGENDA ITEM:**

Resolution

#### **BACKGROUND:**

On October 10, 2019, the City executed a Memorandum of Understanding (MOU) with Gonzales Independent School District (GISD), Gonzales County and City of Gonzales. The MOU aids in promoting health and safety within our community against possible natural hazards or other hazards invoked by human threat.

GISD approved updates to their Emergency Operation Plan on October 12, 2020 and have provided their Agenda Information Sheet to provide background. GISD has asked that the City approve the amendments to Annex K – Public Works and Engineering and Annex P – Hazard Mitigation. The school district has indicated the only change is to the signature blocks on the annexes.

## **POLICY CONSIDERATIONS:**

This is consistent with the MOU that was approved in October 2019.

## FISCAL IMPACT:

None

## <u> ATTACHMENTS:</u>

GISD Briefing Sheet Annex K Annex P Memorandum of Understanding (MOU)

## **STAFF RECOMMENDATION:**

Staff respectfully requests City Council action deemed appropriate

### **RESOLUTION NO. 2020-125**

A RESOLUTION OF THE CITY COUNCIL OF THE CITY OF GONZALES, TEXAS AUTHORIZING THE MAYOR TO EXECUTE AMENDMENTS TO ANNEX K PUBLIC WORKS AND ENGINEERING AND ANNEX P HAZARD MITIGATION OF THE GONZALES ISD HAZARD MITIGATION PLAN IN ACCORDANCE WITH THE MEMORANDUM OF UNDERSTANDING WITH THE GONZALES INDEPENDENT SCHOOL DISTRICT AND GONZALES COUNTY REGARDING EMERGENCY OPERATIONS FOR GONZALES ISD; ESTABLISHING AN EFFECTIVE DATE.

WHEREAS, the Gonzales Independent School District seeks to work in coordination with Gonzales County and the City of Gonzales to support school safety and emergency operations for the ISD; and,

**WHEREAS**, on October 10, 2019, the City of Gonzales approved Resolution #2019-XX authorizing a Memorandum of Understanding between the City, Gonzales Independent School District and Gonzales County for emergency operations for the school district; and,

WHEREAS, emergency management, homeland security and state of emergency requirements as set forth in Government Code Chapter 418, 421, 433 guides governmental entities on their responses to emergency situations; and,

WHEREAS, the City Council finds that approving amendments to Annex K Public Works and Engineer and Annex P Hazard Mitigation is in the best interest of the City and its citizens and will further promote the public health, safety, and general welfare of the City

### NOW, THEREFORE, BE IT RESOLVED BY THE CITY COUNCIL OF THE CITY OF GONZALES, TEXAS:

- Section 1. The recitals contained in the preamble hereof are hereby found to be true, and such recitals are hereby made a part of this Resolution for all purposes and are adopted as a part of the judgment and findings of the City Council.
- Section 2. The City Council hereby approves amedments to Annex K Public Works and Engineer and Annex P Hazard Mitigation and authorizes the Mayor to execute the respective documents attached hereto as Exhibit A.
- Section 3. All resolutions or parts thereof, which are in conflict or inconsistent with any provision of this Resolution are hereby repealed to the extent of such conflict, and the provisions of this Resolution shall be and remain controlling as to the matters resolved herein.
- Section 4. This Resolution shall be construed and enforced in accordance with the laws of the State of Texas and the United States of America.
- Section 5. If any provision of this Resolution or the application thereof to any person or circumstance shall be held to be invalid, the remainder of this Resolution and the application of

such provision to other persons and circumstances shall nevertheless be valid, and the City Council hereby declares that this Resolution would have been enacted without such invalid provision.

Section 6. It is officially found, determined, and declared that the meeting at which this Resolution is adopted was open to the public and public notice of the time, place, and subject matter of the public business to be considered at such meeting, including this Resolution, was given, all as required by Chapter 551, Texas Government Code, as amended.

Section 7. This Resolution shall be in force and effect from and after its final passage, and it is so resolved.

PASSED AND APPROVED this 12th day of November 2020.

	•	
	Mayor, Connie L. Kacir	
ATTEST:		
Kristi Gilbert, City Secretary		

EXHIBIT "A"
ANNEX K PUBLIC WORKS AND ENGINEER AND ANNEX P HAZARD MITIGATION



**Board of Trustees** 

Glenn Menking President

Gloria Torres Vice President

Josie Smith-Wright Secretary

Sandra Gorden

Sue Gottwald

Ross Hendershot, III

Justin Schwausch

GISD School Board Agenda Information Sheet October 12, 2020

### **ACTION ITEM**

**SUBJECT:** Discuss and Consider approval of GISD Emergency Operation Plan (EOP) updates.

**ADMINISTRATOR RESPONSIBLE:** John Schumacher., Superintendent of Schools & Gene Kridler, Director of Operations.

**RATIONAL SUMMARY:** To meet the commitment of safety and security of all individuals in all capacity's and facilities. Mr. Kridler will give a quick report on the updates that have occurred.

(This item will be discussed in close session before a motion is made)

SUPERINTENDENT'S RECOMMENDATION: APPROVE

MOTION: "I move that the board approve the GISD Emergency Operation Plan updates as presented.

1711 N Sarah Dewitt Dr.
Post Office Box 157
Gonzales, TX 78629-0157
830-672-9551
830-672-7159 fax
www.gonzalesisd.net

### ANNEX K

## PUBLIC WORKS ENGINEERING

Gonzales ISD

### **APPROVAL & IMPLEMENTATION**

## Annex K PUBLIC WORKS & ENGINEERING

Signature	Superintendent	<u>9-8-2020</u> Date
Signature Signature	Assistant Supt.  Director of Operations	Date  9-8-2020  Date
Signature	Campus Admin	Date
Signature	County Judge/Mayor	Date

**NOTE:** The signature(s) will be based upon local administrative practices. Typically, the first signature block is used by the individual having primary responsibility for this emergency function and the second signature block is used by the Emergency Management Coordinator, Mayor, or County Judge. Alternatively, each department head assigned tasks within the annex may sign the annex.

# ANNEX K PUBLIC WORKS

Gonzales ISD

**ENGINEERING** 

### **APPROVAL & IMPLEMENTATION**

## Annex K PUBLIC WORKS & ENGINEERING

Signature	Superintendent	9-8-2020 Date
Signature	Assistant Supt.	Date
Signature	Birector of Operations	9-8-2020 Date
Signature	Campus Admin	Date
Signature	County Judge/Mayor	Date

**NOTE:** The signature(s) will be based upon local administrative practices. Typically, the first signature block is used by the individual having primary responsibility for this emergency function and the second signature block is used by the Emergency Management Coordinator, Mayor, or County Judge. Alternatively, each department head assigned tasks within the annex may sign the annex.

### **RECORD OF CHANGES**

## Annex K Public Works & Engineering

Change #	Date of Change	Entered By	Date Entered
K i- signature lines	12/1/14	Kim Strozier	12/1/14
Signature line	8-7-19	Kim Strozier Gene Kridler	8-7-19
		}	

### ANNEX K

### Public Works & Engineering

### I. AUTHORITY

See Section I of the Basic Plan for general authorities.

Texas Government Code, Section 418.023, Clearance of Debris.

[Include any local ordinance or order that provides for emergency purchasing or contracting.]

[Include any local ordinance or order that provides for expedited demolition of damaged structures during emergency situations.]

### II. PURPOSE

The purpose of this annex is to outline the local organization, operational concepts, responsibilities, and procedures to accomplish coordinated public works and engineering activities during emergency situations.

### III. EXPLANATION OF TERMS

### A. Acronyms

DPS	Texas Department of Public Safety
EOC	Emergency Operations Center
EMC	Emergency Management Coordinator
FEMA	Federal Emergency Management Agency
GDEM	Governor's Division of Emergency Management
IC	Incident Commander
ICP	Incident Command Post
ICS	Incident Command System
NIMS	National Incident Management System
NRP	National Response Plan
SAR	Search <sub>l</sub> and Rescue
SOP	Standard Operating Procedures
TAHC	Texas Animal Health Commission
DSHS	Texas Фераrtment of State Health Services
TCEQ	Texas Commission on Environmental Quality
TDSR	Temporary Debris Storage and Reduction
TRRN	Texas Regional Resource Network
TxDOT	Texas Department of Transportation

### **B.** Definitions

- 1. <u>Debris Clearance</u>. Clearing roads of debris by pushing debris to the roadside.
- 2. <u>Debris Disposal</u>. Placing mixed debris and or the residue of debris volume reduction operations into an approved landfill.
- 3. <u>Debris Removal</u>. Debris collection and transport to a temporary storage site for sorting and/or volume reduction or to a permanent disposal site. Debris removal also includes damaged structure demolition and removal.

### IV. SITUATION & ASSUMPTIONS

### A. Situation

- 1. See the general situation statement and hazard summary in Section IV.A of the Basic Plan.
- 2. This jurisdiction anticipates emergency situations may occur which threaten public health, safety, and property. An emergency situation of this nature may require emergency public works and engineering services.

### **B.** Assumptions

- 1. Employing public works and engineering personnel and equipment during pre-disaster operations should minimize disaster damage. Advance preparation of personnel and equipment may also hasten restoration efforts.
- 2. Local departments and agencies responsible for the public works and engineering function may have insufficient resources to remove the debris created by a major emergency or disaster and accomplish other recovery tasks.
- 3. Public works & engineering departments and agencies are expected to accomplish expedient repair and restoration of essential services and vital facilities. Dependent on the scale of the operation(s), major reconstruction initiatives will likely require contract assistance.
- 4. Public works and engineering will be able to organize and carry out debris clearance in the aftermath of an emergency. Large scale debris and/or hazardous material operations, however, will likely require external assistance.
- 5. Private construction companies, engineering firms, and equipment rental contractors have staff and equipment resources that may be contracted to carry out public works and engineering activities during emergency situations. However, local government may have to compete with businesses and individuals seeking those resources for repairs or rebuilding.
- 6. Assistance may be available from other jurisdictions through inter-local agreements [and from commercial firms through contingency contracts]. Some types of emergency situations, including

earthquakes, hurricanes, and floods may affect large areas, making it difficult to obtain assistance from usual sources.

- 7. Damage to chemical plants, power lines, sewer and water distribution systems, and secondary hazards, such as fires, may result in health and safety hazards. These hazards could pose a threat to public works and engineering personnel and impede operational capabilities.
- 8. Alternate disposal methods and facilities may be needed as local landfills and waste disposal facilities may prove inadequate to deal with large amounts of debris. Special considerations must be made if the debris has been contaminated with chemicals or petroleum products.
- 9. If local capabilities prove inadequate to deal with a major emergency or disaster, state, and/or federal resources will be available to assist in debris removal and restoration of essential services.

### V. CONCEPT OF OPERATIONS

### A. General

The general public works and engineering tasks to be performed during emergency situations include:

- 1. For slowly developing emergency situations, take actions to protect government facilities, equipment and supplies prior to the onset of hazardous conditions.
- 2. Provide heavy equipment support for search and rescue operations.
- 3. Conduct damage-assessment surveys of public facilities, roads, bridges, and other infrastructure.
- 4. Inspect damaged structures.
- 5. Clear debris from roadways and make repairs to reopen transportation arteries.
- 6. Make expedient repairs to essential public facilities to restore operations or protect them from further damage.
- 7. Remove debris from public property and manage debris disposal operations for public and private property.
- 8. Assist in controlling public access to hazardous areas.

### B. Protecting Resources and Preserving Capabilities

- 1. Public works and engineering resources may be employed during slow developing emergency situations to protect and limit damage to government facilities, equipment, and essential utilities. Protective actions may include sandbagging, building protective levees, ditching, installing protective window coverings, or removing vital equipment. Public works and engineering elements are expected to identify buildings and other infrastructure that will benefit from protective measures and, in coordination with the departments or agencies that occupy those facilities, carry out necessary protective actions.
- 2. If time permits, public works and engineering elements are also expected to take action in advance of an emergency situation to preserve response and recovery capabilities by protecting vital equipment and supplies, either in place or by relocating them to a safe location. It is desirable for agencies to enter into advanced agreements with other agencies or jurisdictions to ensure the safety and security of vital equipment and resources.

### C. Search & Rescue (SAR) Support

Public works and engineering crews may be required to provide heavy equipment support for search and rescue operations, particularly support for search operations in collapsed buildings.

### D. Damage Assessment

- Public works and engineering departments will lead preliminary damage assessments of public buildings, homes, businesses, roads, bridges, and other infrastructure following a disaster. Damage assessment procedures and forms used in the assessment processes are discussed in Annex J, Recovery.
- 2. Public works and engineering personnel shall inspect damaged structures. Inspections are conducted to identify unsafe structures and, if necessary, take actions to restrict entry and occupancy until the structures can be made safe.
- 3. Damaged buildings posing an immediate threat to public health and safety should be appropriately posted to restrict public access pending repairs or demolition. [(Local ordinance or regulation) provides for expedited demolition of structures that pose a threat to public health during emergency situations.]

### E. Debris Clearance and Removal

See Appendix 2, Debris Management.

### F. Temporary Repairs and Restoration

- 1. The public works and engineering staff is expected to make timely temporary repairs to government-owned buildings and other infrastructure essential to emergency response and recovery operations. Building contents should be removed or restricted until the restoration process is complete. Personnel should coordinate with building occupants to determine which areas and equipment have the highest priority for protection.
- 2. Hazardous situations may result in damage to computers storing vital government records and/or hard copy records, such as building plans, legal documents, tax records, and other documents. When computers or paper records are damaged, it is essential to obtain professional technical assistance for restoration as soon as possible.
- 3. It is generally impractical to restore buildings sustaining major damage during the emergency response phase. Major repairs will normally be postponed until recovery operations commence and will typically be performed by contract personnel.

### G. Actions by Phases of Emergency Management:

### 1. Prevention

- a. Identify vulnerabilities of existing public buildings, roads, bridges, water systems, and sewer systems to known hazards and take steps to lessen vulnerabilities.
- b. Reduce vulnerability of new public facilities to known hazards through proper design and site selection.
- c. Develop plans to protect facilities and equipment at risk from known hazards.
- d. Install emergency generators in key facilities and have portable generators available to meet unexpected needs. Ensure procedures are in place to maintain and periodically test back-up sources of power, such as generators and fuel, in the event of an emergency power loss.

### 2. Preparedness

- a. Ensure government buildings, roads and bridges, and public works equipment are in good repair.
- b. Ensure an adequate number of personnel are trained to operate heavy equipment and other specialized equipment.
- c. Stockpile materials needed to protect and repair structures, roads, bridges, and other infrastructure.
- d. Develop general priorities for clearing debris from roads.
- e. Maintain an adequate quantity of barricades and temporary fencing.
- f. Maintain current maps and plans of government facilities, roads, bridges, and utilities.
- g. Review plans, evaluate emergency staffing needs in light of potential requirements, and make tentative emergency task assignments.
- h. Establish and train damage survey teams.
- Execute contingency contracts for emergency equipment and services with local contractors and execute agreements with individuals and businesses to borrow equipment.
- j. Develop procedures to support or accomplish the tasks outlined in this annex.

K-5

k. Ensure government-owned vehicles and other equipment can be fueled during an electrical outage.

### 3. Response

- a. If warning is available, take actions to protect government facilities and equipment.
- b. Survey areas affected by a hazard, assess damage, and determine the need and priority for expedient repair or protection to prevent further damage. Report damage assessments to the EOC.
- c. Upon request, provide heavy equipment support for SAR operations. See Annex R, Search and Rescue.
- d. Clear roads of debris. See Appendix 2.
- e. Inspect damaged buildings to determine if they are safe for occupancy.
- f. Remove debris from public property and manage proper debris disposal. See Appendix 2.
- g. Make repairs to damaged government facilities and equipment, as needed.
- h. Coordinate with the Energy & Utilities staff to arrange for emergency electrical service, if required, to support emergency operations.
- i. Assist [the Water & Sewer Department/Utility Department/other] in making emergency repairs to government-owned utility systems, as necessary. See Annex L, Utilities.
- j. Restrict access to hazardous areas, using barricades and temporary fencing, upon request.

### 4. Recovery

- a. Repair or contract repairs to government-owned buildings, roads, bridges, and other infrastructure.
- b.. Support community clean up efforts, as necessary.
- c. Participate in compiling estimates of damage and response and recovery costs.
- d. Participate in post-incident review of emergency operations and make necessary changes to improve emergency plans and procedures.

### VI. ORGANIZATION & ASSIGNMENT OF RESPONSIBILITIES

### A. Organization

 The function of public works and engineering during emergency situations shall be carried out in the framework of our normal emergency organization described in Section VI.A of the Basic Plan, and in accordance with National Incident Management System (NIMS)/National Response Plan (NRP) AMENDED November 12, 2020 Council Packet 158 of 294

- protocols. Preplanning for emergency public works and engineering tasks shall be conducted to ensure staff and procedures needed to manage resources in an emergency situation are in place.
- 2. During an Incident of National Significance or Disaster Declaration under the Stafford Act Public Assistance Program, Public Works and Engineering may integrate, as required, with the National Response Plan (NRP), Emergency Support Function (ESF) #3 activities. The Federal ESF #3 will develop work priorities in cooperation with state, local, and/or tribal governments and in coordination with the Federal Coordinating Officer and/or the Federal Resource Coordinator. (See Annex 3, Public Works and Engineering National Response Plan).

### B. Assignment of Responsibilities

- 1. The [Gonzales County/Gonzales City) Public Works Director /County Road & Bridge Supervisor/other] will serve as the Public Works Officer during emergencies and will:
  - a. Coordinate certain pre-emergency programs to reduce the vulnerability of local facilities and other infrastructure to known hazards. See Annex P, Hazard Mitigation.
  - b. Manage the public works and engineering function during emergency situations in accordance with the NIMS.
  - c. Oversee the restoration of key facilities and systems and debris removal following a disaster.
  - d. Develop and implement procedures to ensure a coordinated effort between the various local departments and agencies that perform the public works and engineering functions. Ensure appropriate emergency response training for assigned personnel in accordance with Section IX.D of the Basic Plan.
  - e. Identify contractors who can provide heavy and specialized equipment support during emergencies and individuals and businesses that may be willing to lend equipment to local government during emergencies.
  - f. Assist the Resource Manager in maintaining a current list of public works and engineering resources. See Annex M, Resource Management. [In an effort to facilitate assistance pursuant to mutual aid agreements, our available resources are typed according to NIMS and a part of the Texas Regional Response Network (TRRN).]
  - q. Maintain this annex.
- 2. The [Public Works Department/Construction Department] will:
  - a. Carry out pre-disaster protective actions for impending hazards, including identifying possible facilities for debris storage and reduction.
  - b. Conduct damage assessments in the aftermath of disaster.
  - c. Repair and protect damaged government facilities.
  - d. Provide heavy and specialized equipment support for SAR operations.

K-7

- e. Carry out debris clearance and removal. See Appendix 2.
- f. With the assistance of the Legal Officer, negotiate inter-local agreements for public works and engineering support.
- g. Maintain stockpiles of disaster supplies such as sandbags, plastic sheeting, and plywood.
- 3. The Gonzales County/City Engineer will:
  - a. Develop damage assessment procedures and provide training for damage survey teams.
  - b. Provide engineering services and advice to the Incident Commander and EOC staff.
  - c. Assist in conducting damage assessments in the aftermath of an emergency. See Annex J, Recovery.
  - d. Safeguard vital engineering records.
- 4. Gonzales County/Gonzales City will:
  - a. Maintain reasonable stockpiles of emergency paving materials.
  - b. Make emergency repairs to Gonzales roads, bridges, culverts, and drainage systems.
  - c. Supervise debris clearance from the public right-of-way and support debris removal operations.
  - d. Emplace barricades where needed for safety.
  - e. Provide personnel and equipment to aid in SAR operations as needed.
  - f. Provide heavy equipment support for protective actions taken prior to an emergency and for response and recovery operations.
  - g. Assist in repairs to government-owned utilities and drainage systems.
- 5. The [Sanitation Department/Environmental Services Department/other] will:
  - a. Collect and properly dispose of refuse.
  - b. Support emergency public works and engineering operations with available resources.

- 6. The [Inspection Department/other] will:
  - a. Support damage assessment operations.
  - b. Determine if access to damaged structures should be restricted or if they should be condemned and demolished.
  - c. Inspect expedient shelter and mass care facilities for safety.
- 7. [Public Works Communications] will:
  - a. Restore damaged communications systems.
  - b. Provide communications technical and equipment support for emergency operations.
- 8. Parks and Recreation Department will:
  - a. Assess damage to parks and recreation facilities and assist in assessing damage to other facilities.
  - b. Provide personnel and light equipment support for public works and engineering operations.
  - c. Upon request, establish and staff a facility to sort and catalog property removed from damaged government-owned facilities.

### VII. DIRECTION & CONTROL

- **A.** The [Gonzales County Judge/Gonzales Mayor] shall, pursuant to NIMS, provide general guidance for the public works and engineering function and, when necessary, approve requests for state or federal resources.
- B. The Incident Commander (IC) will manage public works and engineering emergency resources committed to an incident site and shall be assisted by a staff commensurate with the tasks to be performed and resources committed to the operation. If the EOC is not activated, the IC may request additional resources from local departments and agencies. The IC may also request authorized officials to activate mutual aid agreements or emergency response contracts to obtain additional resources.
- C. The EOC will be activated for major emergencies and disasters. When the EOC is activated, the Public Works Officer will manage the emergency public works and engineering function from the EOC. The IC shall direct resources committed to the incident site and coordinate resource requests through the Public Works Officer. The Public Works Officer shall manage resources not committed to the incident site and coordinate the provision of additional resources from external sources.
- **D.** The Public Works Officer will respond to mission priorities established by the IC or the [EMC/EOC Supervisor], direct departments and agencies with public works and engineering

- resources to accomplish specific tasks, and coordinate task assignments to achieve overall objectives.
- E. The Public Works Officer will identify public and private sources from which needed resources can be obtained during an emergency and coordinate with the Resource Manager to originate emergency procurements or to obtain such resources by lease, rental, borrowing, donation, or other means.
- F. A major emergency or disaster may produce substantial property damage and debris requiring a lengthy recovery operation. In such incidents, it may be desirable to establish a Debris Removal Task Force to manage debris removal and disposal. The task force may continue to operate even after the EOC deactivates. See Appendix 2 for the organization and responsibilities of this element.
- G. Normal supervisors of public works and engineering personnel participating in emergency operations will exercise their usual supervisory responsibilities over assigned personnel, subject to NIMS span of control guidelines. Organized crews from other jurisdictions responding pursuant to inter-local agreements will normally operate under the direct supervision of their own supervisors. Individual volunteers will work under the supervision of the individual heading the team or crew to which they are assigned.
- H. The line of succession for the Public Works Officer is:
  - Mayor
  - 2. City Manager
  - 3. Public Works Department/Office

### VIII. READINESS LEVELS

### A. Readiness Level IV - Normal Conditions

See the mitigation and preparedness activities in Section V.G.

### B. Readiness Level III - Increased Readiness

- 1. Review plans and procedures.
- 2. Inform key public works and engineering personnel.
- 3. Monitor the situation.
- 4. Check equipment readiness and correct deficiencies.
- 5. Check emergency supply status and fill shortfalls.

### C. Readiness Level II - High Readiness

- 1. Monitor the situation.
- 2. Alert personnel for possible emergency duty.

- 3. Increase short-term readiness of equipment if possible.
- 4. Review inter-local agreements and contracts for resource support and alert potential resource providers of possible emergency operations.
- 5. Identify personnel to staff the ICP and EOC.

### D. Readiness Level I - Maximum Readiness.

- 1. Mobilize selected public works and engineering personnel.
- 2. Implement plans to protect government facilities and equipment.
- 3. Ensure equipment is loaded and fueled; consider precautionary deployment of resources.
- 4. Dispatch personnel to the ICP and EOC when activated.
- 5. Advise resource suppliers of situation.
- 6. Continue to monitor the situation.

### IX. ADMINISTRATION & SUPPORT

### A. Resource Support

- 1. A listing of local public works and engineering equipment is provided in Annex M, Resource Management.
- 2. Should our local resources prove to be inadequate during an emergency; requests will be made for assistance from other local jurisdictions, other agencies, and industry in accordance with existing mutual-aid agreements and contracts.
- 3. If the public works and engineering resources available locally, from other jurisdictions, and from businesses pursuant to contracts are insufficient to deal the emergency situation, assistance may be requested from the State. The [Gonzales County Judge/Gonzales Mayor] should approve requests for state aid, which should be forwarded to the Disaster District Committee (DDC) Chair in Austin. Cities must request resource support from their county before requesting assistance from the State in accordance with Section V.F of the Basic Plan.

### B. Communications

The public works and engineering communications network is depicted in Appendix 1.

### C. Key Facilities

A listing of key local facilities, providing a general priority for damage assessment, debris clearance, and repair, is contained in Annex G, Law Enforcement. The [IC/EMC/EOC Supervisor] shall determine the specific priority for public works and engineering work on each of these facilities in the aftermath of an emergency.

### D. Reporting

In addition to reports that may be required by their parent organization, public works and engineering departments and agencies participating in emergency operations should provide appropriate situation reports to the IC, or if an incident command operation has not been established, to the EOC. The IC will forward periodic reports to the EOC. Pertinent information will be incorporated into the Initial Emergency Report and periodic Situation Reports. The essential elements of information for the Initial Emergency Report and the Situation Report are outlined in Appendices 2 and 3 to Annex N (Direction and Control).

### E. Records

Expenses incurred in carrying out emergency response and recovery operations for certain hazards may be recoverable from the responsible party, insurers, or as a basis for requesting reimbursement for certain allowable costs from the state and/or federal government. Hence, all public works and engineering elements will maintain detailed records of labor, materials, equipment, contract services, and supplies consumed during large-scale emergency operations.

### F. Post Incident Review

For large-scale emergency operations, the [Gonzales County Judge/Gonzales Mayor/City Manager/EMC] shall organize and conduct an after action critique of emergency operations in accordance with the guidance provided in Section IX.F of the Basic Plan. The After Action Report will serve as the basis for an Improvement Plan.

### X. ANNEX DEVELOPMENT & MAINTENANCE

- A. The Gonzales County/Gonzales City Public Works Officer is responsible for developing and maintaining this annex.
- **B.** This annex will be reviewed annually and updated in accordance with the schedule outlined in Section X of the Basic Plan.
- **C.** Departments and agencies assigned responsibilities in this annex will develop and maintain SOPs covering those responsibilities.

### XI. REFERENCES

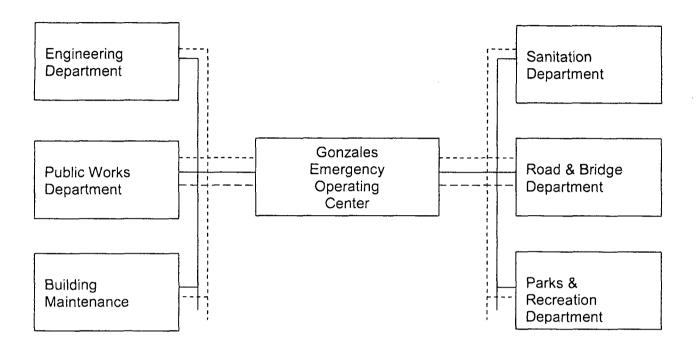
- A. DEM, Texas Disaster Recovery Manual.
- B. FEMA, Public Assistance Debris Management Guide (FEMA-325).
- C. FEMA, State and Local Guide for All-Hazard Emergency Operations Planning (SLG-101).
- **D.** FEMA, Reducing Losses in High Risk Flood Hazard Areas: A Guidebook for Local Officials (FEMA-116).



### APPENDICES:

Appendix 1	Public Works & Engineering Communications Netv	vork
Appendix 2	Debris Manager	nen

### **PUBLIC WORKS & ENGINEERING COMMUNICATIONS NETWORK**



LEGEND:	
	TELEPHONE
	RADIO
	PAGER

### **DEBRIS MANAGEMENT**

### 1. Objectives

The objectives of debris management in the aftermath of an emergency are to:

- A. Reopen roads and provide access to facilities that provide essential government and population support services.
- B. Remove debris from public property.
- C. Assist citizens in removing debris from private property.
- D. Reduce the volume of debris going to disposal facilities to extend the life of those facilities and reduce costs.
- E. Ensure hazardous materials are segregated from other debris and properly disposed of.

### 2. Explanation of Terms

- A. Debris is the remains of things destroyed or damaged as a result of natural or technological disasters. Disaster debris may include yard waste, building materials, household items, personal property, hazardous household products, batteries, automobiles, boats, hazardous chemicals, spoiled food, dead animals, and other materials. Some types of debris pose a threat to health, safety, and the environment.
- B. Categorization of Debris. There are a variety of schemes for categorizing debris. In this appendix, the following categorization is used:
  - 1) Burnable Materials, which include:
    - a) Burnable Natural Debris generally trees, shrubs, and vegetation
    - b) Burnable Construction and Demolition (C&D) Debris wooden structural members and other wood products such as roof decking, siding, doors
  - 2) Non-burnable Debris plastic, glass, metal, sheet rock, roofing shingles, carpet, tires, treated lumber, bricks, concrete, soil, and similar items. Household waste is a type of non-burnable debris.
  - 3) Hazardous Debris industrial and household hazardous waste, paint, materials containing asbestos, batteries, petroleum products, agricultural chemicals, dead animals, and similar products.

### 3. Situation & Assumptions

### A. Situation

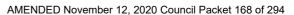
- 1) The type and quantity of debris generated by an emergency situation is a function of the type of event, the location of impact, and the magnitude, intensity, and duration.
- 2) The quantity and type of debris generated, its location, and the size of the area over which it is spread affect the choice of removal and disposal methods, the costs incurred in doing so, and the time it will take to accomplish the task.

### B. Assumptions

- 1) Emergency situations requiring debris removal may occur at any time.
- 2) Local government may have insufficient resources to remove debris created by a major emergency or disaster and accomplish other recovery tasks.
- 3) If local debris removal capabilities are insufficient, the chief elected official may issue a local disaster declaration and request State assistance in debris removal. If the local emergency situation is of such magnitude that the Governor requests a Presidential Disaster Declaration and such a declaration is approved, federal resources could become available.
- 4) For major emergencies or disasters, private contractors may be needed to collect, reduce the volume of, and dispose of debris.
- 5) Citizens should assist in removing debris from the immediate area of their homes and businesses, but will generally need government assistance in removing it for disposal.
- 6) Citizens are often willing to help their neighbors in removing debris. Proper public information can encourage such cooperative action, speeding up the process and reducing costs.

### 4. Concept of Operations

- A. Phased Approach. Debris management shall be conducted in phases, including:
  - 1) Phase 1 Emergency Roadway Clearance
    - a) Following a disaster, the top priority is to clear major roads and routes providing access to key population support facilities such as hospitals, to allow for the movement of emergency vehicles, resumption of critical services, and damage assessment. Emergency roadway clearance also facilitates the deployment of external response elements and delivery of emergency equipment and supplies. In initial roadway debris clearance, debris is normally pushed to the side of the road with no attempt to remove or dispose of it.
    - b) Local government is responsible for clearing city streets, county roads, and their rights of way. The Texas Department of Transportation (TxDOT) is responsible for clearing state and federal highways and the rights of way for such highways along with debris disposal resulting from the clearing process.
    - c) In this phase, crews equipped with chain saws will generally be required to cut up downed trees and heavy equipment will be needed to move the remains. If possible, heavy equipment used for moving debris should be equipped with protective cabs and all personnel should wear protective equipment. Fire hydrants, driveway cutouts, and utility valves should be left unobstructed.



- d) Electrical systems are often damaged by the same hazards that create substantial debris, public works and engineering crews may need to coordinate their efforts to remove debris with utility crews.
- 2) Phase 2 Debris Removal and Disposal
  - a) Debris Removal from Public Property.
    - (1) In the aftermath of a disaster, it may be necessary to remove debris from a variety of public property, including:
      - (a) Roads and rights of way.
      - (b) Government buildings, grounds, and parking lots.
      - (c) Parks and recreation facilities.
      - (d) Storm drainage systems and reservoirs.
    - (2) If the emergency situation resulted in a Presidential Disaster Declaration, the expense of debris removal from public property may be partially reimbursed by the federal government if the debris must be removed to:
      - (a) Eliminate immediate threats to life, public health and safety.
      - (b) Eliminate immediate threats of significant damage to improved public or private property.
      - (c) Ensure economic recovery of the affected community.

Large-scale debris removal and disposal operations can be extremely costly. It is vital to determine if federal assistance will be provided and the rules that apply to such assistance before commencing debris removal operations. See the DEM *Texas Disaster Recovery Manual* for further information.

- (3) State law provides that state resources may not be used to clear or remove debris from local public property unless the local government presents the State an unconditional authorization for removal.
- b) Debris Removal from Private Property.
  - (1) Debris removal from private property, including demolishing condemned structures, is generally the responsibility of the property owner, and the cost may be wholly or partly covered by insurance. If there has been a Presidential Disaster Declaration and debris on private property is so widespread that public health, safety, or the economic recovery is threatened, local government may be partially reimbursed for the cost of debris removal from private property. Local government normally has responsibility for picking up and disposing of debris from private property placed at the curb and bears the cost of that effort.
  - (2) When the Governor has issued a disaster declaration for an emergency situation, § 418.023 of the Government Code law provides that state resources may be used to remove debris from private property. As a general rule, the property owner must authorize removal of debris, grant unrestricted access, and indemnify the state against any claim resulting from the removal.

AMENDED November 12, 2020 Council Packet 169 of 294

As the Executive Order of the Governor Relating to Emergency Management provides that county judges and mayors who have issued a local disaster declaration may exercise the emergency powers of the Governor on an appropriate local scale, local governments may remove debris from private property subject to the same conditions cited above. Attachment 1 to this appendix provides a sample Debris Removal Access Agreement that should be used to meet statutory requirements.

### B. Preparation for Debris Removal

Considerable time and labor can be saved in the debris removal process by sorting debris from public property and encouraging the public to sort debris from private property before it is picked up. A proactive public outreach program should advise the public of the actions they can take to facilitate pickup, including:

- 1) Sorting debris into categories burnable natural debris, burnable construction and demolition debris, non-burnable debris, and potentially hazardous debris.
- 2) Placing sorted debris piles at curbside.
- 3) Keeping debris off roadways and away from fire hydrants and utility valves.
- 4) Disposing of household waste in normal refuse containers.

### C. Estimating the Amount of Debris

In determining the means to be used to remove and dispose of debris, it is essential that local officials have a reasonable estimate of the amount of debris that must be removed and eventually disposed of. Attachment 3 to this appendix provides a methodology that may be used to estimate the amount of debris that must be removed.

### D. Determining Debris Removal Strategy

- 1) After an estimate of the amount of debris that needs to be removed is made, options for removing the debris should be evaluated in terms of their cost and timeliness.
- 2) The general strategies for debris removal and processing are:
  - a) Removal and processing of debris by local government.
    - (1) Advantages:
      - Direct government control.
    - (2) Disadvantages:
      - Normally requires diversion of significant government resources from regular functions and makes them unavailable for other recovery tasks.
      - Speed of debris removal may be constrained by the government equipment and personnel available.
      - Local government may lack specialized equipment and skills needed to carry out all aspects of debris removal.
  - b) Removal and processing of debris by contractors.

- (1) Advantages:
  - Speed of debris removal may be increased by contracting for additional resources.
  - If local contractors are used, may provide local economic benefit.
- (2) Disadvantages:
  - Requires detailed contracts.
  - Requires extensive oversight and inspection.
- c) Removal and processing of debris by a combination of local government and contractors.
- 3) If contractors are used, the disaster area should be divided into geographic sectors for control purposes and bids solicited based on the estimated quantity of debris in each sector. In defining sectors, it is desirable to group properties of like type, construction, and with similar vegetation together. This will also facilitate estimating the quantity of debris that needs to be removed.
- 4) Debris may be removed by one time collection of all debris at each property or using multiple passes to collect different types of material that have been pre-sorted by the property owner.
- E. Establishing Temporary Debris Storage and Reduction (TDSR) Facilities.
  - 1) The effective disposal of large quantities of disaster debris requires that suitable temporary storage and volume reduction facilities be established. Such facilities hold debris until it can be sorted, reduced in volume, and dispatched to an appropriate disposal facility. Sorting and volume reduction can significantly reduce the costs of disposing of debris and prevent potentially serious environmental problems.
  - 2) Sorting. TDSR facilities sort debris and send it to the most appropriate facility for treatment or disposal. Sorting is needed to separate burnable from non-burnable materials and segregate hazardous products for disposal at authorized facilities and identify debris that can be burned, chipped or ground, recycled, or simply disposed of at a landfill without treatment.
  - 3) The volume of debris can be greatly reduced by a variety of methods, including:
    - a) Incineration. This method includes open burning, use of air curtain pit incineration (trench burners), or use of portable air curtain incinerators. Incineration of burnable debris typically reduces its volume by 95 percent.
    - b) Chipping and grinding. Chipping and grinding is appropriate for clean, woody debris and typically reduces its volume by 75 percent. However, chipping and grinding normally costs as much as incineration and unless the resulting mulch can be disposed of without cost or at a profit, local government may incur additional costs to have the residual material hauled to a landfill.
    - c) Recycling. Recycling debris may present an opportunity to reduce the overall cost of disposal. Metals, lumber, and soil are the most likely candidates for



recycling. Before local government attempts to operate a recycling operation, it is essential to determine if there is, in fact, a market for the materials sorted out in the recycling process; otherwise the output may simply have to be hauled to a landfill. Specialized contractors may be willing to undertake recycling, particularly if it involves large amounts of well sorted debris.

### 4) Site Selection

- a) Criteria pertinent to selecting TDSR facilities are:
  - (1) Preferably government-owned.
  - (2) Large enough to accommodate a storage area, a sorting area, and volume reduction operations area(s).
  - (3) Reasonable proximity to disaster areas and debris disposal sites.
  - (4) Good road access.
  - (5) Not in a residential area or in the vicinity of schools, churches, or other facilities with concentrations of population.
  - (6) Not in an environmentally sensitive area, such as wetlands or a water well field.
- b) Local landfills and possible local sites for TDSR facilities are described in Attachment 2 to this appendix. The selection of specific sites to be used for TDSR facilities will normally be made by a team of local, state, and, where appropriate, federal personnel, who are familiar with the local area and the specific environmental regulations governing such facilities. Attachment 3 to this appendix provides methods for determining space requirements for TDSR sites and estimating the quantity of debris that must be disposed of after processing.

### F. Public Information and Instructions

- 1) In the aftermath of an emergency situation, the Public Information staff should provide the public detailed information on debris removal and disposal plans and procedures. Providing appropriate instructions to the public concerning debris removal can significantly reduce the time and costs involved. Public information on debris removal must start as soon as possible after the disaster – before people start moving and stacking large amounts of debris.
- 2) Public instructions should encourage citizens to:
  - a) Assist their neighbors, particularly the elderly or infirm, in removing debris.
  - b) Move debris to curbside for pickup.
  - c) Separate debris into the categories determined by local officials.
  - d) Keep debris piles away from fire hydrant and utility valves.
- 3) Public information should keep citizens advised of:
  - a) Debris pickup schedules and the system of pickup, if various types of debris will be picked up on different days.
  - b) Self help disposal guidelines for citizens and businesses that wish to haul their own debris to a debris storage area or landfill.

4) The normal methods of public information dissemination through the media should be used to provide information to the public. If loss of electric power has occurred, extra effort must be made to reach those without power using door hangers, flyers, signs, and, if necessary, door-to-door outreach.

### G. Regulatory Issues and Technical Assistance

- The Texas Commission on Environmental Quality (TCEQ) regulates the disposal of waste, including hazardous waste. TCEQ also issues emergency permits for debris incineration. Hence, the advice and assistance of TCEQ should be obtained in developing and implementing plans for debris disposal.
- 2) The Texas Department of State Health Services (DSHS) is the state agency responsible for ensuring food safety. The assistance of DSHS should be sought when there are questions regarding the safety of foodstuffs in damaged retail stores, warehouses, and processing facilities. DSHS has the authority to condemn unsafe foodstuffs so that they can be disposed of.
- 3) The Texas Animal Health Commission (TAHC) can provide advice and assistance regarding the disposition of dead animals. TAHC may also help identify stray live animals so they can be returned to their owners.

### 5. Organization

### A. Phase 1 - Emergency Roadway Clearance

During Phase 1, our normal emergency organization as outlined in the Section VI.A of the Basic Plan and this annex should coordinate debris clearance operations. Debris clearance will normally be managed from the EOC. However, if debris is localized, an incident command operation may be established at the incident site to manage debris clearance.

### B. Phase 2 - Debris Removal and Disposal

- 1) For small-scale debris removal and disposal operations, our normal emergency organization as outlined in the Basic Plan and this annex may coordinate debris removal and disposal.
- 2) For major emergencies or disasters that result in large volumes of debris, removal and disposal may have to continue for an extended period. For these situations, a Debris Management Task Force, consisting of personnel from those departments and agencies having the required expertise, shall be formed to manage debris removal and disposal operations. The Task Force should be comprised of personnel to perform the following functions:
  - a) Operations: Plan debris removal and processing, manage the use of government resources, and monitor the use of contract resources committed to the task
  - b) Contracting & Procurement: Develop contracts for services and/or equipment, obtain bids, and award contracts.

- c) Legal: Contract review, manage authorizations for debris removal, and prepare legal documents for building condemnation and land acquisition.
- d) Administration: Provide supply, administrative, and accounting support.
- e) Engineering: Damage assessment, develop scopes of work and specifications for contracts, and prepare cost estimates.
- f) Public Information: Provide information and instructions relating to debris removal to the public.

It may be desirable to organize the Debris Management Task Force as an ICS operation under an Incident Commander.

3) If the government uses its own resources to remove debris, the primary role of the operations staff is to plan and supervise debris removal. If contractors will be removing debris, then the primary role of the operations staff is to monitor contractor work and ensure contract provisions are followed.

### 6. Task Assignments

A. Phase 1 - Emergency Roadway Clearance

Task assignments shall be as stated in Section VI.B of this annex.

B. Phase 2 - Debris Removal and Disposal Phase

Task assignments shall be determined by the Debris Management Task Force leader. General tasks of the various components of the Task Force are described in the Chapter 3 of the FEMA Debris Management Guide (FEMA-325).

### Attachment 1

### **Debris Removal Access Agreement**

I/We			, the owner(s) of	the property
commonly identified as				
	(street add	ress)	0.	
(city/town)		(county)	, Sta	te of Texas
do hereby grant and give property to the [County/Contractors, and subcontrastorm-generated debris of v	ity] ofctors thereof, for t	the purpose of	removing and cleanin	-
It is fully understood that the undersigned agrees and was	irrants to hold harn	nless the [City/C	County] of	
of any type, whatsoever, eithereby release, discharge, of any activities on the about damaged sewer lines, wate	ther to the above d and waiver any ac ove described prop	escribed proper ction, either lega perty. The prop	al or equitable that mig erty owner(s) will mar	thereon and ght arise out k any storm
I/We (have, have not debris removal from any of Resource Conservation Se or any other public assistant to me or my family for debric considerations and purpose	her source includir rvice (NRCS), priva nce program. I will s removal that has	ng Small Busine ate insurance, in report for this p been performe	ess Administration (SB ndividual and family gr property any insurance d at government exper	A), National ant program settlements nse. For the
Owner			·	
Owner	**************************************			
Telephone No. Witness	Address			

K-2-9

### Attachment 2

### Landfills

### ጼ

### Potential Temporary Debris Storage and Reduction (TDSR) Sites

### 1. Landfills

Bearings of Scotter Co.

- a. Name:
- ∴ Address:
- 2) Operated by:
  - 3) Estimated capacity remaining (cubic yards):
  - 4) Estimated daily processing capacity:
  - 5) Normal operating schedule:
  - 6) Restrictions:
  - 7) Fees:
  - 8) Other Factors:
  - b. Name:
    - 1) Address:
    - 2) Operated by:
    - 3) Estimated capacity remaining (cubic yards):
    - 4) Estimated daily processing capacity:
    - 5) Normal operating schedule:
    - 6) Restrictions:
    - 7) Fees:
    - 8). Other Factors:

### 2. Possible TDSR Facilities

- a. Name:
  - 1) Address:
  - 2) Owner:
  - 3) Site size (acres):
  - 4) Fenced?
  - 5) Road access:
  - 6) Neighbors:
  - 7) Environmental concerns:
- b. Name:
  - 1) Address:
  - 2) Owner:
  - 3) Site size (acres):
  - 4) Fenced?
  - 5) Road access:
  - 6) Neighbors:
  - 7) Environmental concerns:

Attachment 3

### **Debris Estimation**

This attachment contains the following tabs:

1. Tab A – Estimating Debris Quantity.

This tab includes two worksheets (Worksheet 1 and Worksheet 2) which outline a methodology that can be used to estimate the quantity of debris produced by a disaster. The methodology allows the user to estimate the debris in various geographic areas (sectors) and then sum the amount of debris in each sector to determine the overall volume of debris that must be dealt with. The sectors developed in this process can be used in operational planning and contracting. To the extent possible, sectors should be drawn to encompass areas with buildings of similar construction and vegetative cover.

[The methodology in this tab should not be used for hurricane debris; use the methodology in Tab E instead.]

- 2. Tab B Estimating Debris Removal Time. This tab includes two worksheets (Worksheet 3 and Worksheet 4). The worksheets provide a methodology that can be used to estimate the time in days that it will take to remove specific quantities of debris given a known set of hauling resources and a reasonable estimate of the cycle time for those resources (time spent in pickup, hauling, unloading, and, waiting on one trip).
- 3. Tab C Estimating Debris Disposal Quantity. Worksheet 5 outlines a method to determine the volume of debris that will have to be disposed of after sorting and volume reduction, given information on the composition of debris that must be disposed of. To utilize this methodology, you must remove a sample of debris in each sector and sort it to determine the characteristics of the debris from that sector. If the sample of debris is not representative of debris in the sector, this method will be inaccurate.
- 4. Tab D Estimating Requirements for Debris Processing. Worksheet 6 can be used to estimate how much space will be required for temporary debris storage and reduction facilities. This worksheet is based on a US Army Corps of Engineers methodology.
- Tab E Estimating Hurricane Debris Quantity. Worksheet 7 can be used to estimate the quantity of debris produced by a hurricane. This worksheet is based on US Army Corps of Engineers methodology.

### Tab A

### **ESTIMATING DEBRIS QUANTITY**

Complete a separate Worksheet 1 for each Sector.

Transfer results from each Worksheet 1 to Worksheet 2.

CF = cubic feet & CY = cubic yards

### **Use Tab E for Estimating Hurricane Debris**

WORKSHEET 1						
Sector:						
Description:				N = Number	M = Multiplie	CY = (NxM)
				 	<u> </u>	
A. Homes (1800-2000 square feet)	)	-		 		
B. Mobile Homes				 	<del></del>	
				 ······	<del></del>	
C. Other Buildings	L = Length/ft	V Wie	V =	H = Height/ft	CF = (LxWxH)	CY = (CF/27) x.33
School Campuses				 		
GHS						
GJHS						
NA GE						
GE						
EA						
						<u> </u>
				 		ļ
Subtotal [sum the right column]	-			 	<del></del>	
Subtotal [sum the right column]						<u> </u>
D. Debris Piles	L = Length/ft		W = 'idth	H = Height/ft	CF = (LxWxH)	CY (CF/27)
	<u> </u>	<u> </u>		 		
		ļ	<del></del>	 		
		<u> </u>		 		
		<u> </u>		+	<del></del>	
		+		 +		
	<del> </del>	-		 <del> </del>	<del> </del>	+
		<del> </del>				<del>                                     </del>
	<del> </del>			 		
		1				
Subtotal [sum the right column]		1				-1-1

WORKSHEET 2	Sector A	Sector B	Sector C	Sector D
Debris Volume Estimate (cubic yards/CY)				
A. Homes [from Worksheet 1]				
B. Mobile Homes [from Worksheet 1]				
C. Other Buildings [from Worksheet 1]				
SD = Structural debris (A + B + C)				
V = Vegetation Multiplier [see note]				
ST = Subtotal (SD x V)				
D. Debris Piles [from Worksheet 1]				
E. SV = Sector Volume (ST + D)				
TOTAL [add entries in row E above]				

Note:

V= Vegetative Multiplier:

Vegetative Cover

<u>V =</u>

None Light Medium Heavy

### Tab B ESTIMATING DEBRIS REMOVAL TIME

Worksheets 3 and 4 may be used to estimate the time it will take to remove a quantity of debris given information on the quantity and capacity of the hauling resources available and estimates of the cycle time for those resources. Cycle time is the time it takes a cargo truck to complete a round trip. Cycle time is computed by adding the time it takes to load a truck, the round-trip travel time between the loading point and the off-load point, unloading time, and any unproductive waiting time. This methodology will be most accurate if you use times observed during actual operations, not theoretical numbers.

WORKSHEET 3	Sector A	Sector B	Sector C	Sector D
A. Debris to be Removed in cubic				
yards (CY) from Worksheet 2 or 7				
Removal Cycle (all times in hours)				
B. Estimated loading time				
C. Estimated travel time (roundtrip)				
D. Estimated unload time				
E. Estimated waiting time				
F. Cycle time (B+C+D+E)				
G. Daily work period				
H. Cycles per day (G / F)				
Removal Time				
Capacity (CY) per cycle [ Worksheet 4]				
J. Capacity (CY) per day [H x I]				
K. Days to Clear Sector [A / J]				·
L. Days to Clear All Sectors				
[add entries in Row K above]				

WORKSHEET 4	A. Truck Capacity (CY)	B. Units Available	C. Group Capacity (AxB)
Equipment			
Dump Truck, Light Dump Truck, Medium Dump Truck, Heavy			
Capacity Per Cycle (CY) [sum the right column]			

Note: In estimating units available, it is essential to consider that some equipment may not operationally ready each day. Hence, an out-of-service factor based on local experience should be applied to obtain a realistic estimate of equipment available for use on a daily basis.



# Tab C ESTIMATING DEBRIS DISPOSAL QUANTITY

Worksheet 5 provides a method of estimating the volume of debris that will have to be disposed of after volume reduction. It requires taking a **sample of the debris in each sector** to determine the percent of burnable debris (B below), the percent of burnable C&D debris (C below), the percent of non-burnable debris (D below) broken down by recyclable materials (D-1) and other material (D-2), and the percent of hazardous debris. In taking a sample, it is desirable to include debris from at least 10 properties.

	r		<del></del>	
Worksheet 5	Sector 1	Sector 2	Sector 3	Sector 4
Sample Debris Characteristics				
A. Debris volume [from Worksheet 2]				
B. % Burnable Natural Debris				
C. % Burnable C&D Debris				
D. % Non-Burnable Debris				
D-1. Potentially Recyclable				
D-2. Landfill				
E. % Hazardous Debris				
Disposal Volume (cubic yards)				
F. Burnable Natural Debris (A x B)				
F-1. Amount to be chipped/ground 1				
F-2. Amount to be burned				
G. Burnable C&D Debris (A x C)				
H. Total Burnable (F-2 + G)				
<ol> <li>Volume for disposal after burning</li> </ol>				
(H x .05)				
J. Volume for disposal after chipping or				}
shredding (F-1 x .25)				
K. Non-Burnable Debris (A x D)				Ì
L. Less Non-Burnables to be Recycled <sup>2</sup>				
M. Volume of Non-Burnables for Disposal				
(K – L)				
N. Volume (Non-hazardous) for				
Landfill Disposal (I + J + M) <sup>3</sup>				
N. Total for Landfill Disposal				
[add quantities in row N above]	<u> </u>			
O. Volume for Hazmat Disposal (A x E)				
P. Total for Hazmat Disposal				
[add quantities in row O above]				

#### Notes:

<sup>1.</sup> Local officials need to decide how much debris to chip or grind instead of burning. The quantity should be based on a) the amount of chipped/ground wood that local government wants to retain for use as mulch and b) the amount that can be disposed of without cost or at some profit to landscape products firms. Since chipping and grinding costs approximately the same as burning and produces a higher volume of residue, there is little reason to chip and grind instead of burning if you also have to pay to have the resulting mulch hauled away.

This number should be based on the proportion of recyclable materials for which you can determine there is a ready market. Recycling materials for which there is no market simply leaves you sorted debris to haul to the landfill.
 If mulch produced in the chipping and grinding operation is hauled away without cost, do not include it (Item J) in the equation because disposal of that material is no longer your problem.

# Tab D ESTIMATING REQUIREMENTS FOR DEBRIS STORAGE & PROCESSING SITES

This methodology may be used to determine the space required for debris storage and processing sites.

It assumes that:

- 1. Debris will be stacked 10 feet high.
- 2. 40 percent of a site will be used for storage; 60 percent will be used for sorting areas, separation between debris piles, roads, site buffers, and burn pits

WORKSHEET 6	
A. Debris Volume in cubic yards (CY) [From Worksheet 2 or 7]	
B. CY per acre assuming 10' stack height <sup>1</sup>	
C. Acres for debris storage only (A/B)	
D. Multiplier for processing, roads, & buffers	
E. Required facility area in acres <sup>2</sup>	

Notes:

1. If you plan to use a stack height other than the typical 10 feet, use the following formula to compute CY per acre:

CY = (stack height in feet / 3) x 4840

2. Where the area requirement is large, the requirement is generally satisfied by establishing several sites that, taken collectively, provided the needed area.

# Tab E ESTIMATING HURRICANE DEBRIS QUANTITY

Worksheet 7 may be used to estimate the quantity of debris that must be removed. This worksheet uses the formula  $Q = H \times C \times V \times B \times S$ , where:

- Q = the quantity of debris in cubic yards (CF)
- H = the number of households
- C = the storm factor in CY:
- V = the vegetation characteristic multiplier:
- B = the business/commercial use multiplier
- S = the storm precipitation characteristic multiplier

WORKSHEET 7	Sector A	Sector B	Sector C	Sector D
Debris Volume Estimate - Hurricane				
1. H = households				
2. C = Storm category				
3. V = Vegetation multiplier				
4. B = Business/commercial multiplier				
5. S = Storm precipitation multiplier				
6. Q=HxCxVxBxS			,	
. 3				
TOTAL (add columns in item 6 above)				

#### Notes:

- 1. H = Households. If you do not know the number of households, estimate the number by dividing the population of the area by 3.
- 2. C = Hurricane Category

<u>Category</u>	C =
1	, 2
2	8
3	26
4	50

80

3. V= Vegetative Multiplier

Vegetative Cover None
1
Light 1.1
Medium 1.3
Heavy 1.5

5

- 4. B = Business/Commercial
  Density Multiplier
  Density Multiplier
  Light
  Medium
  1.2
  Heavy
  1.3
- 5. S = Storm Precipitation Precipitation S = Multiplier None to Light 1.0 Medium to Heavy 1.3

# **ANNEX P**

# HAZARD MITIGATION

Gonzales ISD
Jurisdiction

0

### **APPROVAL & IMPLEMENTATION**

### **Annex P**

## **Hazard Mitigation**

AR CO	9-8-2020
Signature Superintendent	Date
Signature Assistant Superintendent	Date
Tere Killer	9-8-2020
Signature Director of Operations/Safety and Security	Date
2- Gittee	9-9-2020
Signature Law Enforcement	Date
Signature Mayor of City	Date

#### REMOVE THIS NOTE BEFORE AFFIXING SIGNATURES:

NOTE: The signature(s) will be based upon local administrative practices. Typically, the individual assigned primary responsibility for this emergency function will approve the annex by signing the first signature block with the second signature block for the Emergency Management Coordinator, Mayor, or County Judge. Alternatively, each department head assigned tasks within the annex may sign the annex.

# **ANNEX P**

# HAZARD MITIGATION

Gonzales ISD Jurisdiction

### **APPROVAL & IMPLEMENTATION**

### Annex P

## **Hazard Mitigation**

Date  9 - 9 - 2020
Date
Date SIGNATURES:

NOTE: The signalture(s) will be based upon local administrative practices. Typically, the

department head assigned tasks within the annex may sign the annex.

individual assigned primary responsibility for this emergency function will approve the annex by signing the first signature block with the second signature block for the Emergency Management Coordinator, Mayor, or County Judge. Alternatively, each

## **RECORD OF CHANGES**

## **Annex P**

# **Hazard Mitigation**

	Date of		
Change #	Change	Entered By	Date Entered
Cover	11/3/14	Kim Strozier	11/3/14
Signatures	11/3/14	Kim Strozier	11/3/14
P-1 Need			
update D.			
P-5 add will	11/3/14	Kim Strozier	11/3/14
be to	11/3/14	Killi Stroziei	11/5/14
adopting			
resolution of			
MAP			
P-9 Need			<del></del>
designation			
of HMC			
from county	,		
B-3-1	11/3/14	Kim Strozier	11/3/14
update			
hazards			
analysis			
work			
P-1-1 and P			
1-2 Need to			
complete			
Signature	9-18-19	Gene Kridler	9-18-19
page			
<del>    </del>			
		<u> </u>	

#### **EXPLANATION OF TERMS**

#### A. Acronyms

**AOR** Area of Responsibility B/C Benefit/Cost DEM Division of Emergency Management Flood Mitigation Assistance Program **FMA** GIS Geographical Information System GPS Global Positioning System HMGP Hazard Mitigation Grant Program **HMC** Hazard Mitigation Coordinator **HMT** Hazard Mitigation Team MAP Mitigation Action Plan NFIP National Flood Insurance Program Public Assistance (Program) PA PDM Pre-Disaster Mitigation Program SOP Standard Operating Procedures

111.

#### B. Definitions

Appropriate Mitigation Measures. Mitigation actions that balance the cost of implementation against the potential cost of continued damages, if such measures are not taken. Mitigation measures should be less costly to implement than the damages they are intended to prevent. Floodplain management, acquisition of floodprone property, enhanced insurance coverage, and the adoption and enforcement of safe land use regulations and construction standards are considered as highly appropriate mitigation actions.

<u>Area of Responsibility</u>. The entire area covered by our comprehensive Emergency Management Plan that is: Gonzales ISD parameters

<u>Benefit/Cost.</u> The ratio between the cost of implementing a mitigation project versus the benefits (amount of future cost savings) potentially achieved. Projects funded under HMGP or PDM must have a B/C of 1 to 1 or greater.

<u>Disaster</u>. A hazard caused event that results in widespread or severe damage, injury or loss of life, property or resources, and exceeds the recovery capabilities of a jurisdiction. Disaster assistance provided by the Federal or State government is intended to supplement local government resources and so enhance recovery capabilities to achieve a speedy and efficient return to pre-incident conditions.

<u>Disaster Resistant Community</u>. A community-based initiative that seeks to reduce vulnerability to natural hazards for the entire designated area through mitigation actions. This approach requires cooperation between government agencies, volunteer groups, individuals, and the business sectors of a community to implement effective mitigation strategies.

Hazard Analysis. A document that provides a risk based quantitative method of determining mitigation and preparedness priorities and consists of a hazard assessment, vulnerability assessment, and risk assessment. A Hazard Analysis identifies vulnerabilities and risks within each sector of the community and is a living document that is reviewed and updated annually

AMENDED November 12, 2020 Council Packet 190 of 294

<u>Hazard Event</u>. Any occurrence in which people and/or property are adversely affected by the consequences of a natural or man-made hazard.

<u>Hazard Mitigation</u>. Sustained actions taken to eliminate or reduce long-term risk to people and property from hazards and their effects. The goal of mitigation is to save lives and reduce damages to property, infrastructure, and the environment and, consequently to minimize the costs of future disaster response and recovery activities.

<u>Hazard Mitigation Grants</u>. There are three federal mitigation grant programs that provide federal cost-share funds to develop and implement vulnerability and risk reduction actions:

- 1. Flood Mitigation Assistance Program (FMA) Provides pre-disaster grants to State and local governments for both planning and implementation of mitigation strategies. Each State is awarded a minimum level of funding that may be increased depending upon the number of National Flood Insurance Program (NFIP) policies in force and repetitive claims paid. Grant funds are made available from NFIP insurance premiums, and therefore are only available to communities participating in the NFIP.
- 2. Hazard Mitigation Grant Program (HMGP) Authorized under Section 404 of the Stafford Act; provides funding for cost-effective post-disaster hazard mitigation projects that reduce the future potential of loss of life and property damage.
- 3. Pre-Disaster Mitigation Program (PDM) Authorized by Section 203 of the Stafford Act as amended by the Disaster Mitigation Act (DMA) of 2000 (Public Law 106-390). The PDM Program provides a means to fund pre-disaster hazard mitigation actions specifically designed to eliminate or reduce the consequences of future disasters. The PDM's focus is: (1) to prevent future losses of lives and property due to hazards and (2) to implement State or local hazard mitigation plans.

Local Hazard Mitigation Team (HMT). A multi-disciplined organization composed of representatives of mutually supporting organizations and agencies from local governments and the private, public and civic sectors. Members of the HMT, also referred to as the local "Team", meet regularly to evaluate hazards, identify strategies, coordinate resources and implement measures that will reduce the vulnerability of people and property to damage from hazards. The HMT is a partnership through which all governmental, public, civic and private sector entities come together to support and participate in activities to determine and implement methods, and commit resources to reduce the community's level of risk. Team membership is listed in Appendix 1 to this annex. The roles and responsibilities of each team member organization/agency are described in Section VI.B.3.b.

#### Mitigation Action Plan (MAP).

A document that outlines the nature and extent of vulnerability and risk from natural and man-made hazards present in a jurisdiction and describes the actions required to minimize the effects of those hazards. A mitigation action plan also describes how prioritized mitigation measures will be funded and when they will be implemented. The area of coverage for a MAP is based on commonly shared hazards, needs, and capabilities; plans may be prepared for a single city, as a countywide plan, or on a regional basis (prepared by a Council of Governments, a River Authority, or a coalition of several counties). MAPs must be formally adopted by city ordinance, Commissioners Court order, and/or joint resolution. DMA 2000 (Public Law 106-390) requires jurisdictions to have a FEMA-approved MAP or be

signatories to a regional plan not later than November 1, 2004, or they will not be eligible for mitigation grant funds for mitigation projects.

<u>Public Assistance Program.</u> For the purposes of this annex, this refers to disaster recovery grants authorized under Section 406 of the Stafford Act to repair the damages to public facilities following a major disaster declaration. PL 106-390 requires mitigation components be added to repair projects to reduce repetitive damages.

<u>Risk Factors</u>. A group of identifiable facts and assumptions concerning the impact of specific or associated hazards. An analysis of interrelated risk factors provides a means to determine the degree (magnitude) of risk produced by a particular hazard or an incident and, consequently, provides a means to determine the priority of mitigation planning and implementation activities. A sample listing of risk factors are as follows:

- 1. Number of previous events involving this hazard.
- 2. Probability of future events occurring that involves this hazard.
- 3. Number of people killed or injured during previous events and number of people potentially at risk from future events involving this hazard.
- 4. Damages to homes, businesses, public facilities, special-needs facilities, and unique historic or cultural resources, crops, livestock that have been caused by previous events or are potentially at risk from future events involving this hazard.
- 5. Capabilities and shortfalls of emergency management organization to effectively respond to emergency situations involving this hazard.
- 6. Recovery activities needed to return jurisdiction to pre-event status. The recovery process involves not only time requirements, but also the associated costs to repair damages, restore services, and return economic stability after occurrence of the event.

<u>Sectoring</u>. Dividing the community into manageable geographic segments for defining specific types of information concerning what is vulnerable and at risk in each sector. Sectioning facilitates mitigation and preparedness planning as well as response, search and rescue, and damage assessment operations.

<u>Sustainable Development</u>. Managed community growth that meets the needs of the present without jeopardizing the needs of future generations. Sustainable development considers the impact of hazards on the community in the years ahead.

#### IV. SITUATION & ASSUMPTIONS

#### A. Situation

1. Our current Hazard Analysis indicates we are ANH DETAILED and at tisk from bazards that have caused, or have the potential for causing, loss of lives, personal injuries, and/or

- extensive property damage. We have suffered incidents, emergencies, and disasters in the past and are still vulnerable and at risk from future similar occurrences.
- 2. Our area of responsibility has been divided into [number] of sectors to facilitate the collection of vulnerability and risk data, and for conducting damage assessment operations.
- 3. Our local HMT has been appointed and is operational under the leadership of our Hazard Mitigation Coordinator (HMC).
- 4. Our Mitigation Action Plan (MAP) is a countywide plan. Our MAP meets state planning standards for mitigation and will be formally adopted by resolution approved by FEMA.

#### B. Assumptions

- 1. Exposure to risk from hazards exists whether or not an incident actually occurs.
- 2. The adverse impact of hazards can be directly affected by hazard mitigation actions accomplished prior to occurrence of an emergency situation. Effective post-event mitigation actions can also reduce the risk of repeat disasters.
- 3. Hazard mitigation planning and implementation activities are an on-going program/ process and are an integral and complimentary part of our comprehensive emergency management program.
- 4. Mitigation actions to save lives and reduce damages can be achieved through properly coordinated group efforts. These efforts will require the cooperation of various levels of government and will be enhanced by the involvement and partnership of talented individuals with expertise in varying disciplines from both the public and private sectors.
- 5. The effective, long-term reduction of risks is a goal and responsibility shared by all residents.

#### V. CONCEPT OF OPERATIONS

#### A. General

- 1. This annex is not intended to describe in detail all aspects of our mitigation program. The achievement of hazard mitigation objectives is a high governmental priority, and all departments will seek out and implement risk reduction measures.
- 2. The Hazard Mitigation Coordinator (HMC) is responsible for the coordination of all mitigation activities of this jurisdiction. To achieve mitigation objectives, the HMC will be assisted by a HMT composed of public and private sector partners that represent the local population.
- 3. The data collection process described in this annex provides a systematic means to identify hazards and assess their impact on this jurisdiction and will facilitate the development and maintenance of our local Hazard Analysis by the HMT Council Packet 193 of 294

- 4. The "Notice of Interest and Hazard Mitigation Team Report" (Appendix 3 to this annex) provides a means to develop a multi-disciplined, on-going mitigation planning and implementation process and facilitates the development and maintenance of our *Mitigation Action Plan* by the HMT. It also facilitates the development, and expedited submission of applications for mitigation grants to implement mitigation projects.
- 5. Consistent with capabilities, the Division of Emergency Management (DEM) and the State HMT will provide coordination, technical assistance, and guidance to help us achieve effective risk reduction objectives.
- 6. Our mitigation planning and implementation process is intended to facilitate the identification and implementation of appropriate mitigation actions. This process, in turn, facilitates the development of a joint federal, state, and local government partnership dedicated to the achievement of effective risk reduction objectives.
- 7. Consistent with capabilities, the HMC and members of the HMT will participate in appropriate training and exercises related to their hazard mitigation responsibilities.
- 8. Consistent with capabilities, we will utilize the most current information and guidance provided by DEM to include web-based assistance available via the Internet.

#### **B.** Overview of Mitigation Process

Hazard mitigation is an on-going process that begins with the establishment of a local based planning group referred to as the local HMT. The team's first job is development of the local Hazard Analysis that provides a means for prioritizing mitigation and preparedness needs based on levels of vulnerability and risk. The next step in the process is the development of our Mitigation Action Plan that defines specific mitigation measures designed to address the needs identified in the hazard analysis, to include actions that are to be taken, who will take them, how much they will cost, and how they will be funded. The next step is to implement the measures identified in the Mitigation Action Plan using a variety of funding sources identified through an on-going and active search for funding opportunities. The final step is to monitor and evaluate the effectiveness of implemented mitigation measures and to repeat the process-review and update the Hazard Analysis and the Mitigation Action Plan, continue the active search for funding opportunities, implement mitigation measures consistent with availability of funds, and monitor and evaluate their effectiveness.

#### C. Pre-Event and Post-Event Relationships.

#### General

Hazard mitigation activities are not only a response to an event and a known hazard, but are also an active search for ways to prevent or reduce the impact from newly discovered hazards. The mitigation process is long-term in nature and, therefore, is an on-going element of the emergency management program that directly influences preparedness, response, and recovery requirements. Mitigation activities can be initiated at any time, but are classified as either pre-event or post-event actions. These actions are not mutually exclusive and will be merged into a coordinated, continuous mitigation process.

Activities that take place prior to the occurrence of an emergency situation. This time frame provides a more relaxed atmosphere for the development and implementation of long-term, multi-hazard oriented mitigation measures. This time frame is preferred and is the most appropriate for reducing risks and potential damages.

#### 3. Post-Event Mitigation

Activities that take place after an emergency situation has occurred and already adversely affected this jurisdiction. These activities are a response and are too late to prevent or reduce impacts already suffered. Heightened hazard awareness and a desire for speedy recovery, provide an emphasis for conducting mitigation activities during this time frame. Mitigation opportunities can be identified and implemented which can be very effective in reducing potential damages from future events.

#### D. Activities by Phases of Emergency Management

Hazard mitigation actions are an on-going process, and are more appropriately classified and associated with the time frames before, during, and after occurrence of an emergency situation caused by a hazard. The following is a sequenced set of actions that should be taken by the HMT during each time frame:

#### Pre-Event Period

- a. Develop and maintain Hazard Analysis.
- b. Develop and maintain hazard *Mitigation Action Plan*.
- c. Apply for grants and loans to conduct studies and implement mitigation projects.
- d. Conduct studies and implement mitigation projects.
- e. Provide vulnerability and risk data for use in community development planning, exercise design, emergency preparedness planning, and floodplain management.

#### 2. Incident Response Period

- a. Assist decision makers and emergency responders better understand potential impact consequences and emergency response needs by providing detailed vulnerability and risk data for all sectors impacted or likely to be impacted by the incident.
- b. Assist decision makers and emergency responders answer "What if" questions through use of appropriate real-time and model based damage assessment tools such as DERC, HAZUS, and other programs.

#### 3. Post-Incident Period

a. Conduct site surveys to record damage "Footprint" and record and map high-water marks and other benchmarks to verify inputs and results of damage assessment tools. Inspect and evaluate effectiveness AMP (IDPERVIOUS) Inspect

measures. Evaluate accuracy of floodplain maps and studies and identify any mapping needs.

- b. Complete Hazard Mitigation Team Reports based on observations and findings from site inspections. Begin development of potential mitigation project application(s) based on team reports.
- c. Provide assistance to decision makers for prioritization of damage assessment operations, conducting substantial damage determinations, and preparation of request for a state and/or federal disaster declaration by providing detailed incident impact data.
- d. Provide assistance to state and federal mitigation team activities once a disaster is declared.
- e. Assist designated Local Project Officer(s) prepare and submit Hazard Mitigation Grant Program (HMGP) Notice of Interest(s) (NOIs), and application(s), and monitor Public Assistance (PA) projects for inclusion of mitigation components once a state or federal disaster is declared.
- f. Review Hazard Mitigation Team Reports and update hazard analysis and mitigation action plan.
- g. Assist designated Local Project Officer(s) in implementing projects and administer HMGP and other mitigation grant programs.

#### E. Local Hazard Mitigation Team

- Members of the HMT provide a multi-disciplined, local capability to identify mitigation opportunities and implement mitigation measures in both a pre-event and post-event situation. [Our HMT has primary responsibility for mitigation activities for our jurisdiction, but also provides representatives to and actively participates in [countywide, regional] mitigation action planning.]
- 2. The HMT is not viewed as an organization with rigid membership and regular duties, but rather one of flexible membership whose makeup and duties are dependent upon the particular mitigation activity under consideration. This flexibility allows the HMC to tailor the group to meet the situation while insuring the involvement of appropriate individuals from the community.
- 3. The HMT are the local experts that understand local concerns, issues, and capabilities to achieve local mitigation goals and objectives. The HMT, under the leadership and coordination of the HMC, is collectively responsible for development, distribution, and maintenance of the local *Hazard Analysis*, *Mitigation Action Plan*, and this annex.
- 4. In the event of a Presidential or State Major Disaster Declaration for this jurisdiction, the HMC and Team will provide assistance to the federal and state HMT and will assist in conducting damage and effectiveness assessments, and the identification and implementation of appropriate hazard mitigation measures for the jurisdiction(s). AMENDED November 12, 2020 Council Packet 196 of 294

5. The HMC and the Team will also be responsible for providing assistance necessary for submission and administration of HMGP and PDM grants.

#### F. Local Hazard Analysis

Our *Hazard Analysis* was developed through a joint effort of our HMT [and our countywide, regional mitigation action planning partners]. It is a stand alone product consisting of maps, databases, charts, atlases, and other supporting documentation that is reviewed and updated at least annually by the HMC with assistance from the HMT. The analysis provides a risk-based quantitative method to prioritize mitigation and preparedness needs for the jurisdiction as a whole. Our analysis supplements the *State of Texas Hazard Analysis* and focuses on hazards and their impact to our area of responsibility. Our analysis has been distributed to all appropriate agencies/organizations, and additional copies are available from the HMC. [Some of the data in our *Hazard Analysis* was developed and provided through our partnership efforts in contributing to development of our [countywide, regional] mitigation action plan, and our data has been incorporated into our [countywide, regional] plan.]

#### G. Mitigation Action Plan

Our *Mitigation Action Plan* was developed through joint efforts of our HMT [and our [countywide, regional] mitigation action planning partners]. It is reviewed annually and updated at least every five years by the HMC with assistance from members of the HMT [and our partners]. Our mitigation action plan outlines our mitigation goals, our risk reduction strategy for each of the significant hazards that threaten our area of responsibility, and a discussion of on-going risk reduction activities. Our plan also details what is to be done, how much it will cost, who will be responsible for the action, how it will be funded, and provides an implementation schedule. It is an action plan for accomplishment of vulnerability and risk reduction measures for our area of responsibility. Our plan supplements, and is in concert with the *State of Texas Hazard Mitigation Plan*, and focuses on mitigation actions that affect our area of responsibility. Our plan meets state planning standards for mitigation (Planning Standards Checklist P), and Section 201 CFR 44 requirements, and has been approved by FEMA and adopted by [ordinance, court order, joint resolution]. Copies have been distributed to all appropriate agencies/organizations, and additional copies are available from the HMC.

#### VI. ORGANIZATION & ASSIGNMENT OF RESPONSIBILITIES

#### A. Organization

- 1. Hazard mitigation is a function that requires the coordination of a variety of multidisciplined on-going activities. The County Judge/Mayor as the Emergency Management Director, is responsible for the overall emergency management program, and has designated the [name of organization] as the agency with primary responsibility for hazard mitigation. For the ISD the Superintendent has been designated as the and serves as the single mahager/coordinator for this function for this jurisdiction.
- 2. The HMT consists primarily of representatives of local government, but also includes partners that represent industry and the private sector. Individual team members and functional areas of expertise are listed in Appendix 1 of this Annex. The HMT provides a pool of local people with skills in the wide variety of disciplines that may be required to achieve effective hazard mitigation objectives. The [County Judge/Mayor] appoints supporting agencies and organizations to provide representatives to the HMT, and the HMC serves as team leader and functional manageriped November 12, 2020 Council Packet 197 of 294

- 3. The HMT organization provides the flexibility to involve all team members in the problem solving process, or to involve only those team members who possess the specific skills needed to mitigate a hazard specific condition.
- 4. The County Judge/Mayor will designate individuals to serve as local applicant's project officer to administer Hazard Mitigation Grant Program (HMGP) applications and projects. The local project officer(s) will serve as the single point of contact for the jurisdiction and coordinate with designated state mitigation project officers.

#### B. Task Assignments

- 1. The County Judge/Mayor will:
  - a. Appoint an agency to exercise primary responsibility to coordinate hazard mitigation activities and an individual to serve as HMC.
  - b. Appoint support agencies and organizations to provide representation to the HMT.
  - c. Appoint local Project Officer(s) to administer HMGP and other mitigation applications and projects.
- 2. The Hazard Mitigation Coordinator will:
  - a. Coordinate all hazard mitigation related activities of this jurisdiction, to include development, distribution, and maintenance of the local *Hazard Analysis*, *Mitigation Action Plan*, and this annex.
  - b. Assist in selecting supporting agencies and individual members of the HMT, assign tasks, and manage the various activities of the team so as to accomplish mitigation functional responsibilities for the jurisdiction.
  - c. Insure development, distribution and retention of mitigation reports, records and associated correspondence, and manage implementation of appropriate mitigation measures.
  - d. Serve as point of contact and provide local assistance for federal, state, and [countywide, regional] level mitigation program and planning activities.
  - e. Develop Standard Operating Procedures (SOPs) for compiling information, determining priority of efforts, preparing reports, and monitoring implementation and effectiveness of mitigation measures.
  - f. Maintain this annex and insure that all component parts are updated and contain current data.
  - g. [Serve as or provide assistance to] the designated local Project Officer(s) responsible for administering mitigation program grants such as HMGP and PDM, and for reviewing PA projects for inclusion of appropriate mitigation measures.

- h. Conduct or assist in annual reviews and scheduled updates of countywide mitigation action plan.
- i. Periodically review, download, and utilize the most current guidance material from the DEM website: www.txdps.state.tx.us/dem.
- 3. Hazard Mitigation Team members will:
  - a. General
    - (1) Assist in the accomplishment of team objectives as assigned by the HMC.
    - (2) Provide technical assistance and functional expertise in disciplines as assigned in Appendix I of this Annex.
    - (3) Assist the HMC develop, distribute, and maintain the local *Hazard Analysis*, and this annex, and local Project Officer(s) administer mitigation program grants.
    - (4) Conduct or assist in annual reviews and scheduled updates of the [city, county, countywide, regional] mitigation action plan.
    - (5) Provide assistance to the designated local Project Officer(s) responsible for administering mitigation program grants such as HMGP and PDM.
  - b. [List each organization that is part of the team and indicate their role(s).]
- 4. Local Project Officer(s) will:
  - a. Serve as single point of contact and administer HMGP, PDM, and other mitigation program applications and projects.
  - b. Coordinate with designated state mitigation project officer(s).

#### VII. DIRECTION & CONTROL

- A. The HMC will manage the activities of the HMT and coordinate all hazard mitigation related activities of this jurisdiction.
- B. Lines of Succession
  - 1. Lines of succession for the HMC will be in accordance with the Gonzales ISD Standard Operating Procedures (SOP).
  - 2. Lines of succession for HMT members will be in accordance with their parent organization's established SOP.
  - 3. The County Judge/¢ity Mayor will appoint successors for unaffiliated individual team members.

#### VIII. INCREASED READINESS ACTIONS

#### **ADMINISTRATION & SUPPORT**

#### A. Records and Reports

IX.

- The Emergency Management Coordinator maintains records of previous hazard events and disaster declarations. These records contain data pertinent to risk factor analysis and, consequently, aid in determination of mitigation requirements. Risk factor analysis provides a means to determine significant levels of risk or significant hazard events that require initiation of a Hazard Mitigation Team Report.
- 2. A listing of mitigation-related documents on file pertaining to this jurisdiction is provided in Appendix 2 of this Annex. This is a listing of plans, programs, grants, regulations, studies, maps, etc., which address hazards or mitigation activities unique to this jurisdiction. Items listed may include flood control studies, levee improvement agreements, dam safety plans/guidance, local ordinances, flood mitigation plans, flood hazard boundary maps, flood insurance rate maps, drainage studies, Corps of Engineer Section 22 or feasibility studies, master drainage studies/plans, flood mitigation plans, etc. This record provides a listing of reference documents to be maintained and utilized as an aid to identify vulnerability and risks impacts and accomplish mitigation objectives.
- 3. The "Notice of Interest and Hazard Mitigation Team Report" provides a means to identify, record, and coordinate on going mitigation planning and implementation activities. The report is a management tool to facilitate the identification of mitigation opportunities and the development of an action plan and implementation schedule. The report is used to document mitigation opportunities discovered during the damage assessment process following occurrence of emergency situations, and also to document and facilitate the implementation of findings and recommendations identified in the *Hazard Analysis* or land use, development, flood control, or other special comprehensive studies. This report system also provides a means to increase intergovernmental participation in the mitigation process through exchange of ideas, technical assistance and guidance. This report is a component of our *Mitigation Action Plan*, and is also used to notify the state of our interest in applying for a mitigation program grant. This form may be found in Appendix 3 to this annex.
- 4. The instructions for completing the "Notice of Interest and Hazard Mitigation Team Report" are located in Tab A to Appendix 3 to this annex. The most current version of these instructions are also available as "Mitigation Job Aid #1" on the DEM website at <a href="https://www.txdps.state.tx.us/dem">www.txdps.state.tx.us/dem</a> under "documents".
- 5. Additional reports to evaluate effectiveness and monitor long-term implementation measures will be prepared as needed. Records pertaining to loans and grant programs will be maintained in accordance with applicable program rules and regulations.

#### B. Release and Distribution of Information

1. Completed Hazard Mitigation Team Reports, the Hazard Analysis, and the Mitigation Action Plan will be presented to the chief Analysis of the Commissioners of the Commissioner

2. Completed reports, historical records and associated correspondence will be maintained and utilized as a management tool for the continued development of a mitigation strategy for this jurisdiction.

#### X. ANNEX DEVELOPMENT & MAINTENANCE

- A. The HMC has overall responsibility for the development and maintenance of all components of this annex, to include reports, records, SOPs, and associated correspondence files.
- B. The HMC, with assistance from the HMT and in conjunction with the Emergency Management Coordinator, will ensure that copies of this annex are distributed to all HMT members, all jurisdictions within our area of responsibility, the Division of Emergency Management, and other agencies/organizations as appropriate.

#### XI. REFERENCES

- A. Division of Emergency Management (DEM), State of Texas Emergency Management Plan.
- B. DEM, State of Texas Hazard Analysis
- C. DEM, State of Texas Hazard Mitigation Plan.
- D. DEM-21, Mitigation Handbook.
- E. Local Hazard Analysis, (date).
- F. Local Hazard Mitigation Action Plan, (date).

#### **APPENDICES:**

1	l Hazard M	itigation Team
	2 Mitigation Refe	
3	3Notice of Interest and Hazard Mitigation	า Team Report
	Tab A - Mitigation Job Aid #1: Instructions for Completing the NOI/Hazard	Mitigation ·
	Team Report	-

#### **HAZARD MITIGATION TEAM**

The implementation of effective hazard mitigation measures requires utilization of all resources available to this jurisdiction. Multi-disciplined, long-range mitigation planning requires a coordinated team of personnel with administrative, financial, and technical knowledge and expertise in a variety of functional areas that may be needed to achieve mitigation objectives. HMT supporting member agencies and organizations along with their functional areas of responsibility are listed in this appendix. Team members will provide assistance for hazard mitigation activities as required by the HMC. Team members have been selected for all functional areas that are applicable to this jurisdiction and which may require local expertise. Primary responsibility for Team members is to provide mitigation program services for all jurisdictions covered in our emergency management plan, but Team members are also responsible for coordinating and providing assistance to our partners for development, adoption, implementation, and maintenance of our mitigation action plan.

	Title/Agency
Hazard Mitigation Coordinator	GISD-Superintendent
Functional Responsibility	
Public Awareness/Education	
Emergency Preparedness and Response	
Disaster Recovery	
Floodplain Management	
Engineering Services	
Damage Assessment	
Volunteer Services	
Water Treatment	
Wastewater Treatment	
Drainage/Flood Control	
Public Health	
Legislative Representation/Liaison	
Building Codes and Permits	
Zoning Regulations	
Legal Services	
Development Planning	
Subdivision Regulations	
Fiscal/Funding Resources	
Tax Assessment	
Septic Tank/Sanitation Standards	
Environmental Protection	
Land Use Planning	
Property Condemnation	
Land Acquisition	
Historical Preservation	
Parks and Wildlife	
River Authority	
Levee/Seawall Management	
Dam Safety/Reservoir Management	
Coastal Zone Management	AMENDED November 12, 2020 Council Packet 202 of 294
Agricultural Recovery Programs	

#### Appendix 1 to Annex P

## **MITIGATION REFERENCE RECORDS**

[Data below are examples]

	Title/Subject	Date	Prepared By	File Location
1.				
2.				
3.				
4.				
5.				
6.				
7.				
8.				
9.				
10.	·			
11.				
12.				
13.				
14.				
15.				
16.			· · · · · · · · · · · · · · · · · · ·	
17.				
18.				
19.				
20.				

NOTICE OF INTERE	31 AND HAZARD WITIGAT	ION TEAM REPORT
Jurisdiction:	County:	Date:
1. Hazard Mitigation Coordinator/Pro	oject Officer:	
_		
Phone#:	Fax#:	E-mail:
2. Impact Area:	гахн.	C-mail.
2. mpastrica.		
3. Hazard Identification:		
4. Incident Period:		
Number of Previous Events Involved	ving this Hazard:	
6. Number of Residents at Risk from		
7. Background and Discussion;		
8. Hazard Mitigation Team Recomme	endations:	
	Work Element # 1	
Mitigation Action: All Hazards Review		W. Die int
Advisory to conduct drill related to C	nemical Spill O&G and the BY	K Plant
Lead Agency: Gonzales ISD		
	1	
Estimated Cost: No Cost		
		·
Funding Method:		
Schedule:		

## CONTINUATION SHEET

(Use this and additional pages as needed to detail multiple work elements)

	Work Element #	
Mitigation Action:		
Lead Agency:		
Estimated Cost:		
Funding Method:		
Cabadula		
Schedule:		
Mitigation Action:	Work Element #	
Miligation Action.		
Lead Agency:		
3,		
Estimated Cost:		
Estimated Cost.		
Funding Method:		· ·
		·
Schedule:		
The start of the transfer of the start of th		

# MITIGATION JOB AID #1: INSTRUCTIONS FOR COMPLETING NOI/ MITIGATION TEAM REPORT

#### A. General

The "Notice of Interest and Hazard Mitigation Team Report" discussed in Annex P is concerned with one basic goal: to assist in the identification and implementation of mitigation actions that will eliminate, or at least reduce, the potential for future losses.

The report is designed for use to conduct and record an initial survey of an impacted disaster area and facilitate the identification of causes and mitigation opportunities. The report provides the basis for development of a coordinated Mitigation Action Plan (MAP) and a Notice of Interest (NOI) to apply for federal and state funds to implement hazard mitigation actions.

The mitigation report is primarily a response action following a disaster or significant event, however, the process will also be used to document mitigation opportunities identified in findings or recommendations of special comprehensive studies, and for review and update of the *Hazard Analysis* and *Mitigation Action Plan*.

This report identifies mitigation opportunities and addresses them as work elements to be accomplished. The various work elements contained in the report constitute the actions necessary to reduce risk within the designated impact area. It is recommended that the report be prepared no later than 15 working days following a <u>significant</u> event. The report will also be prepared any time an analysis of risk factors indicates a significant level of risk, or opportunities for mitigation actions are identified. A separate report should be completed for each individual proposed mitigation project.

#### B. Following is an explanation of the components of the report:

#### Item

#### 1. Hazard Mitigation Coordinator/Project Officer:

[Identify the person responsible for completing the report and serving as the single point of contact concerning the project. This person represents our jurisdiction and works directly with the state project officer to manage and administer this project.]

#### 2. Impact Area:

[Identify area or areas impacted by incident/disaster- focus on affected area such as a specific sub division, a section of property along a creek or drainage ditch, or a specific structure such as a building or bridge or culvert etc. This could also identify a vulnerable area potentially at risk such as a designated hurricane risk area, floodway, floodplain, dam failure inundation zone, high erosion or subsidence area, vulnerability zone, etc.]

[Identify specific hazard(s) addressed in this report. For example – severe thunderstorms with flooding from Hurricane Allen, wind damage from a tornado, dam failure and downstream flooding, surge flooding from hurricanes, etc.]

#### Incident Periods:

[Identify time(s) and date(s) of incident/disaster. If report is prepared prior to an incident/disaster, use "Pre-Incident Report" for this entry.]

#### 5. Number of Previous Events Involving This Hazard:

[Identify the number of events caused by this hazard in the time frame for which records are available. For example, two (2) events in 1986, five (5) events from 1983 to present, etc.]

#### 6. Number of Residents at Risk from this Hazard:

[Identify the number of people at risk in the above identified impact area, or the specific facility. Focus on information pertaining to the proposed problem and recommended actions -- include information such as number of families, housing units, and special needs population affected by incident, or at risk from a potential incident.]

#### 7. Background and Discussion:

[Explain the problem and what benefits will be derived once problem is corrected]

[Briefly describe what happened, or what could possibly happen, and the real cause of the problem. A flood is a hazard, but what really <u>caused</u> it to flood this sub-division or this part of town, and why was it so bad this time? Perhaps drainage ditches overflowed because excessive vegetation impeded water flow, or flood control gates were rusty and inoperable, or increased run-off from new development has increased the area vulnerable to floods, etc. If possible, identify specific conditions that directly contributed to impact of incident/disaster]

[If this is a pre-event situation explain how the problem was identified and why it is important to resolve-explain the problem and how the recommended actions will correct it. If actions are to implement recommendations or findings in a hazard analysis, atlas, or other comprehensive study, identify and discuss the source documents-this will strengthen and reinforce the need to implement your recommend mitigation actions.]

#### 8. Hazard Mitigation Team Recommendation:

#### Work Element #:

[This section of the report is a listing of specific step by step actions to be accomplished that will eliminate, or at least reduce the impact of this hazard. This section is essentially an implementation strategy of mitigation actions that will reduce risk and vulnerability levels within this impact area. Each "Work Element" is a numbered separate task that identifies a specific mitigation action along With a discussion of the means to be employed to accomplish the action. The number of work elements (i.e., mitigation

actions) developed for each report will be determined by the HMC and will be based on the nature of the hazard, and the complexity of the recommended solution.] Each work element is a proposed task to be accomplished to complete a single project. Each proposed project may have multiple work elements and each proposed project requires a separate team report.

#### a. Mitigation Action:

[Identify specific actions that, if accomplished, will reduce vulnerability and risk in the impact area. Actions should be listed in implementation sequence so they constitute a step by step action plan to achieve mitigation objectives. As an example, you may want to identify the number and value of structures at risk in a particular subdivision; and then apply for environmental and historical preservation clearances; and then develop a land use plan; and then determine availability of grants; and then invite property owners to participate; and then apply for a grant; etc. All of the actions are needed and collectively will provide a way to reduce vulnerabilities and risks. Most mitigation projects consist of a number of interrelated and coordinated mitigation actions accomplished through a step by step process.]

#### b. Lead Agency:

[Identify the local agency or organization that is best suited to accomplish this action. In most cases the organizations represented on the HMT will be ideally suited to accomplish specific mitigation actions.]

#### c. Cost of Action:

[Indicate what the cost will be to accomplish this action. This amount will, of course, have to be estimated until actual final dollar amounts can be determined.]

#### d. Funding Method:

[Indicate how the cost to complete the action will be funded. For example – funds may be provided from existing operating budgets, or from a previously established contingency fund, by voter endorsed bond action, or a cost sharing Federal or State grant, etc. Remember that various funding methods are available and that creative funding techniques may be necessary.]

#### e. Schedule:

[Indicate when action will begin, and when action is expected to be completed. Remember that some actions will require only a minimum amount of time, while others may require a long-term continuing effort.]

#### Template Color Legend

Red – Items annotated in red are required areas in order to comply with the National Incident Management System (NIMS) and the National Response Plan (NRP). If there are no changes annotated in Red on the template, your document is current, and your profile shows no deficiencies, you need not submit a new document. In this situation, GDEM will automatically update your planning profile to show that the document is NIMS compliant. The entire Emergency Management Plan must be NIMS compliant no later than September 30, 2006. If the document is not compliant, you may not be eligible for federal or state preparedness grants.

Blue – Items annotated in blue are changes you should consider making during the next update.

(Please remove this Legend from your cover page prior to submitting this document for review)

#### MEMORANDUM OF UNDERSTANDING OF

#### **GONZALES INDEPENDENT SCHOOL DISTRICT, GONZALES COUNTY AND CITY OF GONZALES**

WHEREAS, the Gonzales Independent School District is a public school system located in Gonzales, Texas and seeks to work in coordination with Gonzales County and the City of Gonzales to support school safety and emergency operations for the Gonzales Independent School District.

WHEREAS, at the time of signing of the Memorandum of Understanding ("Agreement"), the Gonzales Independent School District, Gonzales County and the City of Gonzales are operating under the authority of Government Code, Chapter 418 (Emergency Management), Government Code, Chapter 421 (Homeland Security), Government Code, Chapter 433 (State of Emergency), Government Code, Chapter 791 (Inter-Local Cooperation Contracts), Executive Order of the Governor Relating to Emergency Management, Executive Order of the Governor Relating to the National Incident Management System, Administrative Code, Title 37, Part 1, Chapter 7 (Division of Emergency Management), The Texas Homeland Security Strategic Plan, 2010-2015, Section3.2.4 Objective 2.4:, TEC 37.108, Texas School Safety Standards, 2010.

WHEREAS, the Gonzales Independent School District, Gonzales County, and the City of Gonzales understand the importance of keeping students, staff and community populations safe from harm resulting from possible natural hazards or other hazards invoked by human threat and further understand that potential threat of harm to students, staff and community populations may require assistance beyond the capacity of the Gonzales Independent School District to render immediate and effective response.

WHEREAS, the Gonzales Independent School District, Gonzales County, and the City of Gonzales will facilitate interactive response in emergency operations including preparedness, mitigation, response and recovery and agree that this memorandum of understanding is in the best interest of students, staff and community populations for protection of life and property by expanding capabilities in preparedness and planning, training, communications, and shared resources in any emergency matter.

**NOW, THEREFORE,** Gonzales Independent School District, Gonzales County, and the City of Gonzales agree as follows:

#### A. Agreement of Memorandum of Understanding

By signing this Memorandum of Understanding Agreement, (interlocal agreement), the Gonzales Independent School District, Gonzales County, and the City of Gonzales agree to comply with the provisions set forth.

#### B. Preparedness/Training

The Gonzales Independent School District, Gonzales County, and the City of Gonzales shall follow the Emergency Operations Plan for Gonzales Independent School District set forth by the Texas

Unified School Safety and Security Standards authorized by the Texas Education Code 37.201 *et seq.* The Gonzales Independent School District shall:

- provide Gonzales County, and the City of Gonzales with a copy of the Emergency Operations Plan.
- coordinate with local law enforcement, fire departments and emergency medical services
- Follow and implement training guidelines according to the Texas School Safety Center recommendations.

Gonzales County and the City of Gonzales shall:

- review and understand the plan.
- Provide feedback and recommendations for improvement of the plan based on their professional experience and training.

Both Parties shall send appropriate representatives to attend training in communications, Introduction to the Incident Command System for Schools, ICS Single Resources and Initial Action Incidents, and ICS 700 NIMS an Introduction offered free of charge at the Texas School Safety Center website<a href="http://training.fema.gov/EMI/Web/IS/ISD100SCa.asp">http://training.fema.gov/EMI/Web/IS/ISD100SCa.asp</a> The training shall be completed by December 2019.

Nothing will preclude the Gonzales Independent School District, Gonzales County or the City of Gonzales from following additional procedures as particular situations may require.

#### C. Emergency Operations Coordination

Gonzales County and the City of Gonzales shall provide sufficient resources or actions to render aid in emergency situations in compliance with the Emergency Operations Plan, attached hereto as Exhibit 1.

The Gonzales Independent School District shall cooperate and coordinate with Gonzales County and the City of Gonzales in the event of an emergency.

#### D. Communications

Gonzales Independent School District, Gonzales County, and the City of Gonzales shall:

- Participate in annual trainings in emergency management communications.
- Coordinate means and methods of communication in an effective and efficient manner including but not limited to radio transmissions, cellular communications, electronic communications, and face to face communications.
- Ensure compliance with all applicable laws regarding confidentiality of student information and records.

The Parties shall individually be responsible for the costs of any and all trainings required under this section as well as for any and all communications devices. Nothing in this section prohibits the parties from jointly or individually applying for grants or other funds to provide a funding source for communication devices or training.

#### E. Entire Agreement

The parties agree that this is the complete agreement between the parties and that any modifications to the agreement must be in writing and signed by all the parties thereto.

#### F. Effective Date

This agreement becomes effective upon the date of the signature of both parties.

AGREED AND SIGNED:
Ву:
Superintendent, Gonzales Independent School District
By: tatuch Chans
Gonzales County Judge
By:/ Jan / Jan / Jan
Gonzales County Emergency Management Coordinator
By: Maril Hull
Gonzales County Sheriff's Department
Ву:
Gonzales County EMS  By:
By:
Gonzales City Manager
Ву:
Gonzales Chief of Police
Gonzales Fire Marshall

By: Patty Sevent, CEO

Gonzales Healthcare Systems

БУ	
	Gonzales Healthcare Systems
Ву: _	Keal Schile
	Gonzales Fire Chief

# COUNCIL AGENDA ITEM BRIEFING DATA



**AGENDA ITEM** 

Discuss, Consider & Possible Action Approving Ordinance #2020-24 Closing and Abandoning an unopened city street (Center Street) generally located east of Moore Street Approximately 150 feet North of St. Lawrence and Authorizing the City Manager to Execute Associated Deeds and Contracts.

DATE: November 12, 2020

#### **TYPE AGENDA ITEM:**

Ordinance

#### **BACKGROUND:**

Marilyn Schmidt, the property owner at 1203 St Lawrence, has been trying to sell her house for several months, but has been unable to due to a garage being constructed on an unopened street that runs through her property. Staff has worked with Ms. Schmidt to find the best solution to the matter. A survey of the unopened street and an appraisal of the 0.064 acres that Ms. Schmidt is requesting be abandoned has been prepared. The appraisal establishes a value of \$2,091 for the requested 0.064 acres. Since the garage is located at the entrance to the unopened street (see attached exhibit) and the identified Davis Street is actually the location of Tinsley Creek, the City will no longer have access to the portion of the unopened street between Ms. Schmidt's property and the creek. This resulted in the need to survey the entirety of the unopened street, beyond the boundaries of Ms. Schmidt's requested purchase area so the City can abandon the remainder as well. Ms. Schmidt bore the cost of surveying the length of the unopened street, which would have cost the City between \$2,500 - \$3,000. In consideration of the additional cost, Staff is asking that the 0.064 acres be abandoned to Ms. Schmidt for no additional fees as the survey served a public purpose.

Staff is seeking direction from the City Council on how to move forward with the remaining portion of unopened street.

The City of Gonzales, Texas, a home rule municipality, has among its real property interests certain unopened public streets located within property that is not within the municipal boundaries and are not anticipated to be within the municipal boundaries and for which the City has no known use or purpose.

Pursuant to Section 311.007 of the Texas Transportation Code, a home-rule municipality may vacate, abandon, or close a street or alley.

Pursuant to Section 272.001 (b) and (c) the City is not required to solicit bids or otherwise establish a fair market value for streets they choose to close and sell to abutting landowners.

#### **POLICY CONSIDERATIONS:**

The Charter of the City of Gonzales provides that the city shall have all powers granted to municipalities by the Constitution and laws of the State of Texas, together with all of the implied powers necessary to carry into execution such granted powers. The Charter prohibits the sale of public squares and avenues. The subject unopened street is not on a square or avenue.

#### **FISCAL IMPACT:**

Had the City surveyed the unopened street, the cost would have been between \$2,500 - \$3,000. Ms. Schmidt bore the surveying costs and is seeking ownership of the land in exchange for the surveying cost. Ultimately, there will be a positive fiscal impact realized as the City will be able to collect property taxes on the garage.

#### **ATTACHMENTS:**

Abandonment Ordinance Exhibit Appraisal

#### **STAFF RECOMMENDATION:**

Staff respectfully requests City Council take the action deemed appropriate.

#### **ORDINANCE NO. 2020-24**

AN ORDINANCE OF THE CITY COUNCIL OF THE CITY OF GONZALES, TEXAS, CLOSING AND ABANDONING TO THE ABUTTING PROPERTY OWNERS A PORTION OF A CERTAIN UNIMPROVED STREET AND AUTHORIZING THE CITY MANAGER TO EXECUTE THE REAL PROPERTY CONTRACT; AND ESTABLISHING AN EFFECTIVE DATE HEREOF.

**WHEREAS**, the City of Gonzales, Texas, a home rule municipality, has among its real property interests certain unopened public streets located within property that is within the municipal boundaries and has no known use or purpose; and,

**WHEREAS**, the Street found within the property described in the attached **Exhibit A** from the Official Public Records of Gonzales County (hereinafter the "Street") is an unimproved street; and.

**WHEREAS**, pursuant to Section 311.007 of the Texas Transportation Code, a home-rule municipality may vacate, abandon, or close a street or alley; and,

**WHEREAS**, pursuant to Section 272.001 (b) and (c) the City is not required to solicit bids or otherwise establish a fair market value for streets they choose to close and sell to abutting landowners; and,

WHEREAS, no detriment or hazard to the City of Gonzales or its citizens has been found; and,

**WHEREAS**, the Charter of the City of Gonzales provides that the city shall have all powers granted to municipalities by the Constitution and laws of the State of Texas, together with all of the implied powers necessary to carry into execution such granted powers. The Charter prohibits the sale of public squares and avenues; and,

**WHEREAS**, the Street has not been identified as a public square or avenue.

## NOW, THEREFORE, BE IT ORDAINED BY THE CITY COUNCIL OF THE CITY OF GONZALES, TEXAS:

- **Section 1.** That the recitals contain in the preamble hereto are hereby found to be true and such recitals are hereby made a part of this Ordinance for all purposes and are adopted as a part of the judgment and findings of the Council.
- **Section 2.** That the City Council finds that such closure and abandonment as requested will cause no harm or injury to the City of Gonzales or its citizens.
- **Section 3.** That the City Council finds that the property is not part of a public square or avenue for the purposes of Section 2.01 of the Gonzales City Charter.

**Section 3.** That pursuant to the authority provided to the City by Section 311.007 of the Texas Transportation Code and Section 272.001(b)(2) of the Texas Local Government Code, City Council hereby closes and abandons to the abutting owners the Street as described in **Exhibit A**.

**Section 4.** That the City Manager is authorized to execute any appropriate contracts or deeds to Marilyn Schmidt for the property described in **Exhibit B**.

**Section 5.** That should any section, clause, or provision of this ordinance be declared by a court of competent jurisdiction to be invalid, the same shall not affect the validity of this ordinance or any other ordinance of the city as a whole or any part thereof, other than the part so declared to be invalid.

**Section 6.** That it is officially found, determined and declared that the meeting at which this Ordinance is adopted was open to the public and public notice of the time, place, and subject matter of the public business to be considered at such meeting, including this ordinance, was given, all as required by Chapter 551, as amended, Texas Government Code.

**Section 7.** This Ordinance shall be effective upon the approval and recordation of a deed and survey evidencing the closed and abandoned public streets described herein.

PASSED, APPROVED and ADOPTED by the City Council of the City of Gonzales, Texas, on this 12<sup>th</sup> day of November 2020.

	CITY OF GONZALES	
	Connie Kacir, Mayor	
ATTEST:		
Kristi Gilbert, City Secretary		

### EXHIBIT A DESCRIPTION OF LAND CONTAINING UNOPENED STREET TO BE ABANDONED

#### S20-254CenterStreet

Being all that certain tract of 0.229 of an acre of land, more or less, lying and being situated in Gonzales County, Texas, being all of Center Street lying within Block No. 1, King's Eighth Addition, an addition to the town of Gonzales, recorded in Volume 87, Page 247, of the Gonzales County Deed Records, intended to be described by metes and bounds as follows:

BEGINNING at a 5/8 inch iron rod set (all iron rods set with red plastic cap marked Gonzales First Shot Surv) at the west corner of said Center Street, the same being the south corner of a 0.030 acre tract of land surveyed but not yet of record, being the portion of a tract of land described in General Warranty Deed dated December 18, 2016, executed by Rose Springs to Marilyn Schmidt, recorded in Volume 1255, Page 111, of the Official Records of Gonzales County, lying on the north side of said Center Street, and at the southwest corner of Lot No. 6 in said King's Eighth, the same being in the west line of said Block No. 1, and the east line of Moore Street, for the west corner of this tract or parcel of land hereby intended to be described;

THENCE along the northwest line of said Center Street and the southeast line of said 0.030 acre tract, and said Lot No. 6 at 71.83 feet, crossing the southeast corner of said Lot No. 6, and the southwest corner of Lot No. 7, in said King's Eighth, and continuing along the southeast line of said Lot No. 7, at 100.00 feet, crossing a 5/8 inch iron rod set at the east corner of said 0.030 acre tract of land and at the southwest corner of a the residue of a tract of land described in instrument dated May 1, 1928, executed by Esther Konecny and L. A. Konecny to Boyce Penrod, recorded in Volume 139, Page 403, of the Gonzales County Deed Records, and continuing along the south line of said Penrod tract, at 142.76 feet, crossing the southeast corner of said Lot No. 7, and the southwest corner of Lot No. 8 in said King's Eighth, and continuing along the southeast line of said Lot No. 8, at 209.98 feet, crossing a 5/8 inch iron rod found 0.4 foot above ground in said line, at 215.54 feet, crossing a 3/4 inch iron pipe found 0.4 foot below ground at the southeast corner of said Penrod tract, and at said Lot No. 8, and the southwest corner of a tract of land described in Warranty Deed dated October 24, 2011, executed by Carmen Zuniga to Jorge Huerta and Juana Mayra Luna, recorded in Volume 1068, Page 62, of the Official Records of Gonzales County, the same being the southwest corner of Lot No. 9 in said King's Eighth, and continuing along the southeast line of said Huerta tract and said Lot No. 9, at 287.32 feet, crossing the southeast corner of said Huerta tract, and said Lot No. 9 and the southwest corner of a tract of land described as TRACT ONE in Warranty Deed dated August 19, 2002, executed by Betty Nesbitt and Jimmy Nesbitt to Jose Reyes, recorded in Volume 872, Page 989, of the Official Records of Gonzales County, the same being the southwest corner of Lot No. 10, in said King's Eighth, and continuing along the southeast line of said Reyes tract, and said Lot No. 10, in all a distance of 359.19 feet to a 5/8 inch iron rod set at the southeast corner of said Reyes tract, and said Lot No. 10, the same being the east line of said Block No. 1 and the west line of David Street (unopened 55.55' wide), for the north corner of this tract or parcel of land hereby intended to be described;

THENCE South 20° 00′ 00″ East 27.77 feet along the northeast line of said Center Street and said Block No. 1, and the southwest line of said Davis Street, to a 5/8 inch iron rod set at the east corner of said Center Street, the same being at the north corner of a 0.568 acre tract of land described in General Warranty Deed dated March 27, 2019, executed by Sage Capital Bank to Kenneth Todd Bright, recorded in Volume 1306, Page 743, of the Official Records of Gonzales County, the same being the north corner of Lot No. 5, in said King's Eighth, for the east corner of this tract or parcel of land hereby intended to be described;

THENCE South 70° 00′ 00″ West along the southeast line of said Center Street, and the northwest line of said Bright tract and said Lot No. 5, at 71.83 feet crossing the west corner of said Lot No. 5 and the north corner of Lot No. 4, in said King's Eighth, and continuing along the northwest line of said Lot No. 4, at 143.66 feet, crossing the west corner of said Lot No. 4 and the east corner of Lot 3 in said King's Eighth, and continuing along the northwest line of said Lot 3, at 159.81 feet, crossing a 3/4 inch iron pipe found at the west corner of said Bright tract, and at the north corner of a 0.347 acre tract of land described in Warranty Deed dated July 13, 1999, executed by Sammie E. Glass and Sally Glass to

S20-254 Page 1 of 2

Martin San Miguel, Jr. and Rita San Miguel, recorded in Volume 820, Page 258, of the Official Records of Gonzales County, and continuing along the northwest line of said San Miguel tract, at 215.49 feet, crossing the west corner of said Lot No. 3 and the north corner of said Lot No. 2 in said King's Eighth, and continuing along the northwest line of said Lot No. 2, at 259.19 feet, crossing a 5/8 inch iron rod set at the west corner of said San Miguel tract, and at the north corner of a 0.351 acre tract of land surveyed but not yet of record, being a portion of said Schmidt tract, and continuing along the northwest line of said 0.351 acre tract, at 332.02 feet, crossing the west corner of said Lot No. 2 and the north corner of Lot No. 1, in said King's Eighth, and continuing along the northwest line of said Lot No. 1, in all a distance of 359.19 feet to a railroad spike set at the southwest corner of said Center Street, and at the west corner of said 0.351 acre tract, and said Lot No. 1, and in the northeast line of said Moore Street, for the southwest corner of this tract or parcel of land hereby intended to be described;

THENCE North 20° 00′ 00″ West 27.77 feet along the southwest line of said Center Street and the northeast line of said Moore Street, to the PLACE OF BEGINNING, as is shown on Gonzales First Shot Surveying Plat No. S20-254, dated September 22, 2020.

These Field Notes were prepared from a survey done on the ground and are true and correct to the best of my knowledge.

SETH M. FULLILOVE

REGISTERED PROFESSIONAL

LAND SURVEYOR NO. 6397

# EXHIBIT B DESCRIPTION OF LAND CONTAINING STREET TO BE DEEDED TO MARILYN SCHMIDT

#### S20-254CenterStreetWestPortion

Being all that certain tract of 0.064 of an acre of land, more or less, lying and being situated in Gonzales County, Texas, being part of Center Street, lying within Block No. 1, King's Eighth Addition, an addition to the town of Gonzales, recorded in Volume 87, Page 247, of the Gonzales County Deed Records, intended to be described by metes and bounds as follows:

BEGINNING at a 5/8 inch iron rod set (all iron rods set with red plastic cap marked Gonzales First Shot Surv) at the west corner of said Center Street, the same being the south corner of a 0.030 acre tract of land surveyed but not yet of record, being the portion of a tract of land described in General Warranty Deed dated December 18, 2016, executed by Rose Springs to Marilyn Schmidt, recorded in Volume 1255, Page 111, of the Official Records of Gonzales County, lying on the north side of said Center Street, and at the southwest corner of Lot No. 6 in said King's Eighth, the same being in the west line of said Block No. 1, and the east line of Moore Street, for the west corner of this tract or parcel of land hereby intended to be described;

THENCE North 70° 00′ 00″ East along the northwest line of said Center Street and the southeast line of said 0.030 acre tract, and said Lot No. 6 at 71.83 feet, crossing the southeast corner of said Lot No. 6, and the southwest corner of Lot No. 7, in said King's Eighth, and continuing along the southeast line of said Lot No. 7, in all a distance of 100.00 feet to a 5/8 inch iron rod set at the east corner of said 0.030 acre tract, and at the southwest corner of a the residue of a tract of land described in instrument dated May 1, 1928, executed by Esther Konecny and L. A. Konecny to Boyce Penrod, recorded in Volume 139, Page 403, of the Gonzales County Deed Records, for the northeast corner of this tract or parcel of land hereby intended to be described;

**THENCE** entering said Center Street, South 20° 00′ 00″ East 27.77 feet to a 5/8 inch iron rod set in the south line of said Center Street, the same being the northeast corner of a 0.351 acre tract of land surveyed by not yet of record, and in the northwest line of Lot No. 2, in said King's Eighth, for the southeast corner of this tract or parcel of land hereby intended to be described;

THENCE South 70° 00′ 00″ West along the southeast line of said Center Street and the northwest line of said 0.351 acre tract, and said Lot No. 2, at 28.17 feet crossing the west corner of said Lot No. 2, and the north corner of Lot No. 1, in said King's Eighth, and continuing along the northwest line of said Lot No. 1, in all a distance of 100.00 feet to a railroad spike set at the southwest corner of said Center Street and the northwest corner of said 0.351 acre tract, and said Lot No. 1, and in the northeast line of said Moore Street, for the southwest corner of this tract or parcel of land hereby intended to be described;

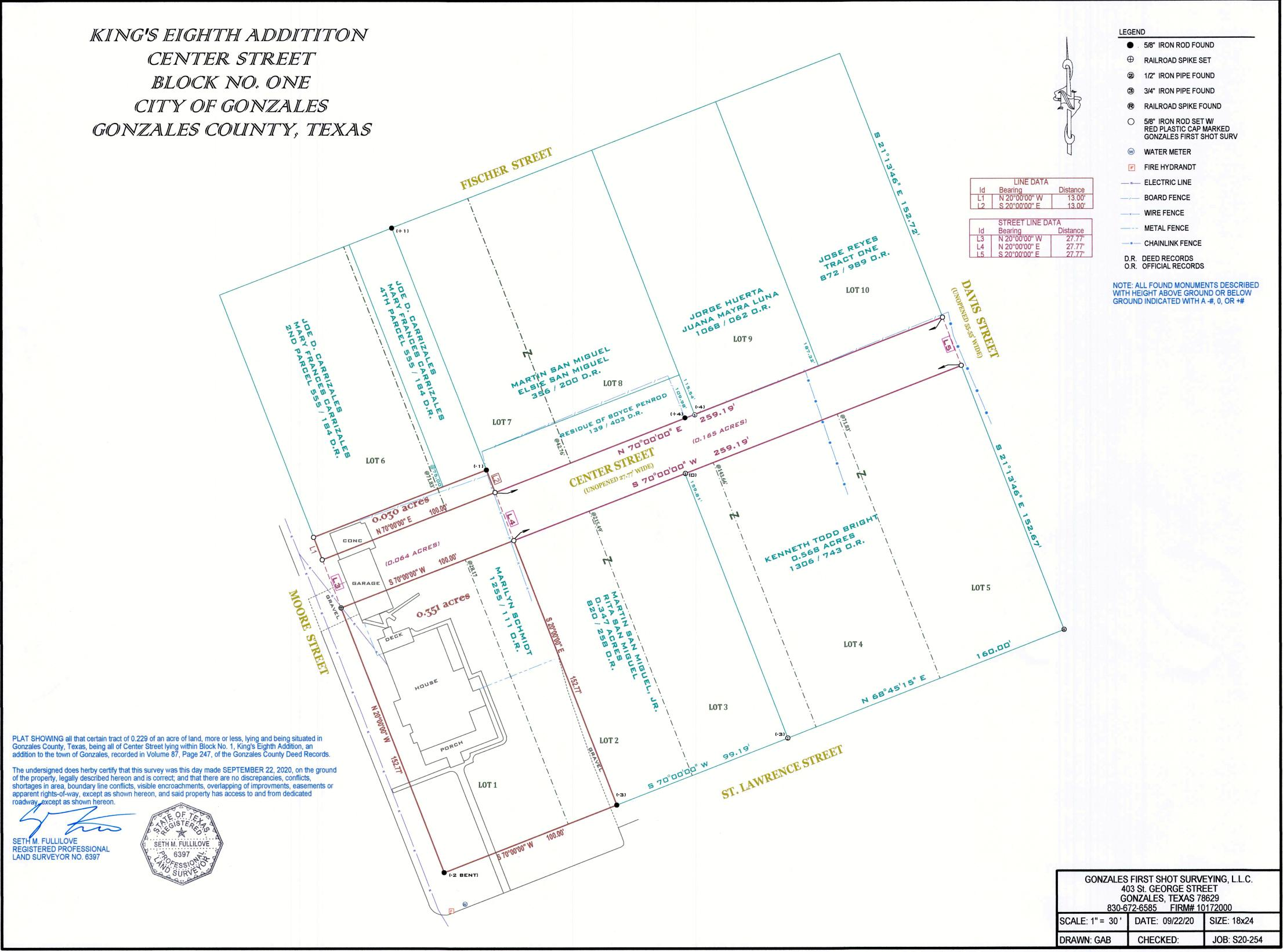
THENCE North 20° 00′ 00″ West 27.77 feet along the southwest line of said Center Street and the northeast line of said Moore Street, to the PLACE OF BEGINNING, as is shown on Gonzales First Shot Surveying Plat No. S20-254, dated September 22, 2020.

These Field Notes were prepared from a survey done on the ground and are true and correct to the best of my knowledge.

SETH M. FULLILOVE

REGISTERED PROFESSIONAL

LAND SURVEYOR NO. 6397



#### **APPRAISAL OF REAL PROPERTY**

#### **LOCATED AT**

Abandoned - Center Street
Gonzales, TX 78629
0.064 acre, Center Street lying within Block No. 1, King's Eighth Addition, Gonzales County, Texas

#### **FOR**

Marilyn Schmidt 14210 Wadebridge, Houston, TX 77015

#### **OPINION OF VALUE**

2,091

AS OF

October 22, 2020

BY

Menn and Associates 500 State Highway 46 South Seguin, TX 78155 830-379-8651

#### Albert O. Menn & Assoc.

#### LAND APPRAISAL REPORT



File No.: 20-1-9

4856	Demouse				Cana	un Troot O	200.00		Mon De	eference		100		
器	Borrower				Cens	sus Tract O	003.00		iviap ne	Herence				
器	Property Address Abar	ndoned Center S	treet										-	
H	City Gonzales					nty Gonza				ate TX	_ Zip Co	de 7	8629	
SUBJECT	Legal Description 0.06									as				0
逫	Sale Price \$ N/A	Date of Sal	le N/	Α	Loan Term	N/A	yrs. Pr	operty Rights Appr	raised X Fee	Le Le	asehold	D	e Minimi	s PUD
$\mathbf{z}$	Actual Real Estate Taxes \$	N/A	(уг	r) Loan cha	rges to be paid	by seller \$		Other sales o	concessions					
		n Schmidt			•		Address 14	210 Wadebrid	lge, Houston, T	X 77015	 5			
100	Occupant City of Gon		ser 1	Menn and	Associates				ppraise Abando					
39	Location	₩ Urba			Suburban		Rural		ppraio rioario			Avg.	Fair	Poor
	Built Up		r 75%		25% to 75%	$\Xi$	Under 25%	Employment St	ahility			×		
星						_	Slow							H
1	_			×		닏		Convenience to		3/19 9/2		<u>X</u>	-	-
裁	Property Values		easing	×			Declining	Convenience to	***** * **** ** ** ** * * * * * * * * *			×		
	Demand/Supply		rtage		in Balance		Oversupply	Convenience to	CONTRACTOR CONTRACTOR			8		
	Marketing Time		er 3 Mo	os.	4-6 Mos.	×	Over 6 Mos.	The second second second	ublic Transportation			X		
2	Present <u>75</u> % One-I	Unit% 2-4 Ur	nit	% Apts.	% Cond	do <u>5</u> %	Commercial	Recreational Fa	cilities			X		
NEIGHBORHOOD	Land Use % Indus	strial % Vacan	t :	20 % Vac	ant Land			Adequacy of Ut	tilities			8		
6	Change in Present	Not Likely		Likely (*		Taki	ng Place (*)	Property Comp	atibility			X		
浬	Land Use	) From Vacant L			To Resid				Detrimental Condition	ons		X		
9	Predominant Occupancy	Owner	-	Tena		5 % Va	cant	Police and Fire				X	Ħ	
z	One-Unit Price Range	\$ 25,000	to \$						ance of Properties			8		H
	One-Unit Age Range				Predominant A			Appeal to Mark				<del>x</del>	-	
1							5 yrs.						1 242 . 2	41
32	Comments including those								The subje					
製	city of Gonzales, Te													
摄	single family reside							rilt. Schools a	are located with	<u>in Gonz</u>	ales I.S	.D., w	/hile	
	shopping and emplo		ound	in Gonzale	es and surr	ounding a	reas.					-		
100	Dimensions Various	- See Plat					=	0.064 a				omer L		
		Single Family Re	siden	ce			Present	Improvements	Do 1	Do Not (	Conform to	Zoning	Regula	tions
	_	Present Use		her (specify)										
	Public	Other (Describe)		OFF SITE	MPROVEMENT	TS	Topo A	verage						
100		City	Street		Public	Private	4.	Below Average	9					00
	Gas 🗆 -		Surfac	e Asphali			-	Rectangular	•					
SITE	l = -	Sitv			Public	Private	' -	verage-Resid	lential					
S		Sitv	1	Storm Sewer		rb/Gutter			uate into city st	root				_
		pround Elect. & Tel.		Sidewalk	_	eet Lights			A Special Flood Haza			X	Vac	□No
100														□ NO
	Comments (favorable or u	-									to be a			_
龘	constructed on the													
	County, Texas, the	subject property	<u>does</u>	appear to	be situate	ed within th	<u>ne 100 yea</u>	r flood plain.	A copy of the fl	ood plai	<u>in map i</u>	s four	nd with	nin
15	the appraisal report													
蟾	The undersigned has re	cited the following	recent	sales of pro	perties most	similar and	proximate t	o subject and ha	as considered thes	e in the	market as	nalysis.	. The d	lescription
2	includes a dollar adjust													
	comparable property is													
	significant item in the c	omparable is inferio	r to o	r less favora	ble than the	subject prop	erty, a plus	(+) adjustment	is made thus incr	easing th	e indicate	d value	e of the	e subject.
A2131	ITEM	SUBJECT PROPER	RTY	(	COMPARABLE	NO 1	W				COMPA	DARLE		
88		OODDEOT I HOLE			JOINI VITABLE	NU. 1	0 000	COMPARABL	E NO. 2		CUMPA	INABLE	NO. 3	6
	Address Abandoned			Peach St	JONII AITADEL	NU. 1	Colleg		E NO. 2	930 Air	nsworth		NO. 3	6
		Center St		Peach St			2	ge St		11	nsworth	St		
	Address Abandoned	Center St		Peach St Gonzales	, TX 78629		Gonz		9	Gonzal	es, TX	St 78629		
	Address Abandoned Gonzales, T	Center St		Peach St Gonzales 0.50 mile	, TX 78629	)	Gonz 0.50	ge St ales, TX 7862	9 st	Gonzal 0.50 m	nsworth	St 78629		1.20/sf
S	Address Abandoned Gonzales, T Proximity to Subject Sales Price	Center St		Peach St Gonzales 0.50 mile	, TX 78629 West	1.2	Gonz 0.50 i	ge St ales, TX 7862	9 t 2.68/st	Gonzal 0.50 m	es, TX	St 78629		1.20/sf
SIS	Address Abandoned Gonzales, T Proximity to Subject Sales Price Price \$\sqrt{Sq. Ft.}	Center St X 78629		Peach St Gonzales 0.50 mile	, TX 78629 West \$	) 1.2 21	Gonz 0.50 i 22/sf ,000	ge St ales, TX 7862 nile Northwes \$	9 st 2.68/sf 30,000	Gonzal 0.50 m	nsworth les, TX i ile West	St 78629 t \$	)	6,500
/LYSIS	Address Abandoned Gonzales, T Proximity to Subject Sales Price Price \$/Sq. Ft. Data Source(s)	Center St X 78629 \$ \$ Examination	N/A	Peach St Gonzales 0.50 mile DR,Realto	TX 78629 West \$ por & Apprai	1.2 21 işal Distric	Gonz 0.50 i 22/sf ,000 t DR,R	ge St ales, TX 7862 nile Northwes \$ \$ ealtor & Appra	9 2.68/sf 30,000 aisal District	Gonzal 0.50 m DR,Re	nsworth les, TX i ile West	St 78629 t \$ \$ Appra	isal Di	6,500 strict
INALYSIS	Address Abandoned Gonzales, T Proximity to Subject Sales Price Price \$/\$q. Ft. Data Source(s) ITEM	Center St X 78629 \$ Examination DESCRIPTION	N/A	Peach St Gonzales 0.50 mile DR,Realto DESC	, TX 78629 West \$	) 1.2 21	Gonz 0.50 i 22/sf ,000 t DR,R just.	ge St ales, TX 7862 mile Northwes \$ \$ ealtor & Appra	9 st 2.68/sf 30,000	Gonzal 0.50 m DR,Re	nsworth les, TX i ile West	St 78629 t \$ \$ Appra	isal Di	6,500
A ANALYSIS	Address Abandoned Gonzales, T Proximity to Subject Sales Price Price \$/Sq. Ft. Data Source(s) ITEM Date of Sale/Time Adj.	Center St X 78629 \$ \$ Examination DESCRIPTION N/A	N/A	Peach St Gonzales 0.50 mile DR,Realto DESCI 9-16-20	TX 78629 West \$ por & Apprai	1.2 21 işal Distric	Gonz 0.50 i 22/sf ,000 t DR,R just. I	ge St ales, TX 7862 nile Northwes \$ \$ ealtor & Appra	9 2.68/sf 30,000 aisal District	Gonzal 0.50 m DR,Rei DE 5-2-19	nsworth les, TX ile West altor & A	St 78629 t \$ \$ Appra	isal Di	6,500 strict
ATA ANALYSIS	Address Abandoned Gonzales, T Proximity to Subject Sales Price Price \$/Sq. Ft. Data Source(s) ITEM Date of Sale/Time Adj. Location	Center St  X 78629  \$ Examination DESCRIPTION N/A Average	N/A	Peach St Gonzales 0.50 mile DR,Realtd DESC 9-16-20 Average	, TX 78629 West \$ \$ or & Apprai	1.2 21 isal Distric +(-)\$ Ad	Gonz 0.50 i 22/sf ,000 t DR,R just. I 7-16- Avera	ge St ales, TX 7862 mile Northwes \$ \$ ealtor & Appra DESCRIPTION 19	2.68/sf 30,000 aisal District +(-)\$ Adjust.	O.50 m DR,Res DE-2-19	nsworth les, TX 7 ile West altor & A SCRIPTION	St 78629 t \$ \$ Appra	isal Di	6,500 strict )\$ Adjust.
I DATA ANALYSIS	Address Abandoned Gonzales, T Proximity to Subject Sales Price Price \$/Sq. Ft. Data Source(s) ITEM Date of Sale/Time Adj. Location Site/View	Center St X 78629  \$ \$ Examination DESCRIPTION N/A Average 0.064ac/2,788si	N/A	Peach St Gonzales 0.50 mile DR, Realto DESC 9-16-20 Average 0.396ac/1	, TX 78629 West \$ \$ or & Apprai	1.2 21 isal Distric +(-)\$ Ad	Gonz 0.50 i 22/sf ,000 t DR,R just. I 7-16- Avera 0.37 0.257	ge St ales, TX 7862 nile Northwes \$ \$ ealtor & Appra	2.68/sf 30,000 aisal District +(-)\$ Adjust.	DR,Res DE-2-19 Averag 0.124a	nsworth les, TX ile West altor & A	St 78629 t \$ \$ Appra	isal Di	6,500 strict
KET DATA ANALYSIS	Address Abandoned Gonzales, T Proximity to Subject Sales Price Price \$/Sq. Ft. Data Source(s) ITEM Date of Sale/Time Adj. Location Site/View Improvements	Center St X 78629  \$ Examination DESCRIPTION N/A Average 0.064ac/2,788si NoValue-AdjLd0	N/A	Peach St Gonzales 0.50 mile DR,Realto DESCI 9-16-20 Average 0.396ac/1 None	, TX 78629 West \$ \$ or & Apprai	1.2 21 isal Distric +(-)\$ Ad	Gonz 0.50 i 22/sf ,000 t DR,R just. I 7-16- Avera 0.37 0.257 None	ge St ales, TX 7862 mile Northwes \$ ealtor & Appre	2.68/sf 30,000 aisal District +(-)\$ Adjust.	O.50 m DR,Res DE-2-19	nsworth les, TX 7 ile West altor & A SCRIPTION	St 78629 t \$ \$ Appra	isal Di	6,500 strict )\$ Adjust.
RKET DATA ANALYSIS	Address Abandoned Gonzales, T Proximity to Subject Sales Price Price \$/Sq. Ft. Data Source(s) ITEM Date of Sale/Time Adj. Location Site/View	Center St X 78629  \$ \$ Examination DESCRIPTION N/A Average 0.064ac/2,788si	N/A	Peach St Gonzales 0.50 mile DR, Realto DESC 9-16-20 Average 0.396ac/1	, TX 78629 West \$ \$ or & Apprai	1.2 21 isal Distric +(-)\$ Ad	Gonz 0.50 i 22/sf ,000 t DR,R just. I 7-16- Avera 0.37 0.257	ge St ales, TX 7862 mile Northwes \$ ealtor & Appre	2.68/sf 30,000 aisal District +(-)\$ Adjust.	DR,Res DE-2-19 Averag 0.124a	nsworth les, TX 7 ile West altor & A SCRIPTION	St 78629 t \$ \$ Appra	isal Di	6,500 strict )\$ Adjust.
MARKET DATA ANALYSIS	Address Abandoned Gonzales, T Proximity to Subject Sales Price Price \$/Sq. Ft. Data Source(s) ITEM Date of Sale/Time Adj. Location Site/View Improvements	Center St X 78629  \$ Examination DESCRIPTION N/A Average 0.064ac/2,788si NoValue-AdjLd0	N/A f Own	Peach St Gonzales 0.50 mile DR,Realto DESCI 9-16-20 Average 0.396ac/1 None	, TX 78629 West \$ \$ or & Apprai	1.2 21 isal Distric +(-)\$ Ad	Gonz 0.50 i 22/sf ,000 t DR,R just. I 7-16- Avera 0.37 0.257 None	ge St ales, TX 7862 mile Northwes \$ ealtor & Appre	2.68/sf 30,000 aisal District +(-)\$ Adjust. +0.54	DR,Res DR,Res DR,Averag 0.124a None Availab	nsworth les, TX 7 ile West altor & A SCRIPTION	St 78629 t \$ Appra N	isal Di	6,500 strict )\$ Adjust.
MARKET DATA ANALYSIS	Address Abandoned Gonzales, T Proximity to Subject Sales Price Price \$/Sq. Ft. Data Source(s) ITEM Date of Sale/Time Adj. Location Site/View Improvements Utilities Flood Plain	Center St X 78629  \$ Examination DESCRIPTION N/A Average 0.064ac/2,788si NoValue-AdjLd0 Available	N/A f Own	Peach St Gonzales 0.50 mile DR, Realto DESCI 9-16-20 Average 0.396ac/1 None Available	TX 78629 West \$ por & Apprair RIPTION 7,250sf	1.2 21 isal Distric +(-)\$ Ad	Gonz 0.50 i 22/sf ,000 t DR,R just. 7-16- Avera 0.37 0.257 None Availa	ge St ales, TX 7862 mile Northwes \$ ealtor & Appre	2.68/sf 30,000 aisal District +(-)\$ Adjust. +0.54	DR,Res DR,Res DE 5-2-19 Averag 0.124a None Availab 100 yr	nsworth les, TX 7 ile West altor & A SCRIPTION le c/5,401s	St 78629 t \$ Appra N	isal Di	6,500 strict )\$ Adjust.
MARKET DATA ANALYSIS	Address Abandoned Gonzales, T Proximity to Subject Sales Price Price \$/Sq. Ft. Data Source(s) ITEM Date of Sale/Time Adj. Location Site/View Improvements Utilities Flood Plain	Center St X 78629  \$ Examination DESCRIPTION N/A Average 0.064ac/2,788st NoValue-AdjLdd Available 100 yr Flood Pla	N/A f Own	Peach St Gonzales 0.50 mile DR, Realto DESCI 9-16-20 Average 0.396ac/1 None Available None	TX 78629 West \$ por & Apprair RIPTION 7,250sf	1.2 21 isal Distric +(-)\$ Ad	Gonz 0.50 i 22/sf ,000 t DR,R just. 7-16- Avera 0.37 0.257 None Availa	ge St ales, TX 7862 nile Northwes \$ sealtor & Appra DESCRIPTION 19 ac/11,195sf able ge Street	2.68/sf 30,000 aisal District +(-)\$ Adjust. +0.54	DR,Res DR,Res DE 5-2-19 Averag 0.124a None Availab 100 yr	altor & A SCRIPTION e c/5,401s	St 78629 t \$ Appra N	isal Di	6,500 strict )\$ Adjust.
MARKET DATA ANALYSIS	Address Abandoned Gonzales, T Proximity to Subject Sales Price Price \$/Sq. Ft. Data Source(s) ITEM Date of Sale/Time Adj. Location Site/View Improvements Utilities Flood Plain Access	Center St X 78629  \$ Examination DESCRIPTION N/A Average 0.064ac/2,788st NoValue-AdjLdd Available 100 yr Flood Pla	N/A f Own	Peach St Gonzales 0.50 mile DR,Realtd DESCI 9-16-20 Average 0.396ac/1 None Available None Peach Str	TX 78629 West \$ por & Apprair RIPTION 7,250sf	1.2 21 isal Distric +(-)\$ Ad	Gonz 0.50 r 22/sf ,000 t DR,R just. 7-16- Avera 0.37 0.257 None Availa 0.31 None Colle	ge St ales, TX 7862 nile Northwes \$ sealtor & Appra DESCRIPTION 19 ac/11,195sf able ge Street	2.68/sf 30,000 aisal District +(-)\$ Adjust. +0.54	Onzal 0.50 m DR,Res DE 5-2-19 Averag 0.124a None Availab 100 yr Ainswo	altor & A SCRIPTION e c/5,401s	St 78629 t \$ Appra N	isal Di	6,500 strict )\$ Adjust.
MARKET DATA ANALYSIS	Address Abandoned Gonzales, T Proximity to Subject Sales Price Price \$/Sq. Ft. Data Source(s) ITEM Date of Sale/Time Adj. Location Site/View Improvements Utilities Flood Plain Access Sales or Financing	Center St X 78629  \$ Examination DESCRIPTION N/A Average 0.064ac/2,788st NoValue-AdjLdd Available 100 yr Flood Pla	N/A f Own	Peach St Gonzales 0.50 mile DR,Realtd DESCI 9-16-20 Average 0.396ac/1 None Available None Peach Str	TX 78629 West \$ por & Apprair RIPTION 7,250sf	1.2 21 isal Distric +(-)\$ Ad	Gonz 0.50 r 22/sf ,000 t DR,R just. r 7-16- Avera 0.37 0.257 None Availa 0.31 None Collectors	ge St ales, TX 7862 nile Northwes \$ sealtor & Appra DESCRIPTION 19 ac/11,195sf able ge Street	2.68/sf 30,000 aisal District +(-)\$ Adjust. +0.54	Onzal 0.50 m DR,Re DE 5-2-19 Averag 0.124a None Availab 100 yr Ainswo Cash	altor & A SCRIPTION e c/5,401s	St 78629 t \$ Appra N	isal Di	6,500 strict )\$ Adjust. +0.12
MARKET DATA ANALYSIS	Address Abandoned Gonzales, T Proximity to Subject Sales Price Price \$/Sq. Ft. Data Source(s) ITEM Date of Sale/Time Adj. Location Site/View Improvements Utilities Flood Plain Access Sales or Financing Concessions Net Adj. (Total)	Center St X 78629  \$ Examination DESCRIPTION N/A Average 0.064ac/2,788st NoValue-AdjLdd Available 100 yr Flood Pla	N/A f Own	Peach St Gonzales 0.50 mile DR,Realtd DESC 9-16-20 Average 0.396ac/1 None Available None Peach Str Cash	TX 78629 West \$ or & Apprair RIPTION  7,250sf	1.2 21 isal Distric +(-)\$ Ad	Gonz 0.50 r 22/sf ,000 t DR,R just. r 7-16- Avera 0.37 0.257 None Availa 0.31 None Collectors	ge St ales, TX 7862 nile Northwes \$ sealtor & Appra DESCRIPTION 19 ac/11,195sf able ge Street	2.68/sf 30,000 aisal District +(-)\$ Adjust. +0.54	Onzal 0.50 m DR,Res DE 5-2-19 Averag 0.124a None Availab 100 yr Ainswo	altor & A SCRIPTION e c/5,401s	St 78629 t \$ \$Appra N	isal Di	6,500 strict )\$ Adjust.
MARKET DATA ANALYSIS	Address Abandoned Gonzales, T Proximity to Subject Sales Price Price \$/Sq. Ft. Data Source(s) ITEM Date of Sale/Time Adj. Location Site/View Improvements Utilities Flood Plain Access Sales or Financing Concessions Net Adj. (Total) Indicated Value	Center St X 78629  \$ Examination DESCRIPTION N/A Average 0.064ac/2,788st NoValue-AdjLdd Available 100 yr Flood Pla	N/A f Own	Peach St Gonzales 0.50 mile DR,Realtd DESC 9-16-20 Average 0.396ac/1 None Available None Peach Str Cash	TX 78629 West \$ or & Apprair RIPTION  7,250sf	1.2 21 isal Distric +(-)\$ Ad	Gonz 0.50 r 22/sf ,000 t DR,R just. 7-16- Avera 0.37 0.257 None Availa 0.31 None Colleg Cash	ge St ales, TX 7862 nile Northwes \$ sealtor & Appra DESCRIPTION 19 ac/11,195sf able ge Street	2.68/sf 30,000 aisal District +(-)\$ Adjust. +0.54	DR,Re. DE 5-2-19 Averag 0.124a None Availab 100 yr Ainswo	altor & A SCRIPTION e c/5,401s	St 78629 t \$ \$ Appra N	isal Di	6,500 strict )\$ Adjust. +0.12
MARKET DATA ANALYSIS	Address Abandoned Gonzales, T Proximity to Subject Sales Price Price \$/Sq. Ft. Data Source(s) ITEM Date of Sale/Time Adj. Location Site/View Improvements Utilities Flood Plain Access Sales or Financing Concessions Net Adj. (Total) Indicated Value of Subject	Center St X 78629  \$ Examination DESCRIPTION N/A Average 0.064ac/2,788si NoValue-AdjLdd Available 100 yr Flood Pla Moore Street	N/A  f Own	Peach St Gonzales 0.50 mile  DR,Realtr DESC 9-16-20 Average 0.396ac/1 None Available None Peach Str Cash	TX 78629 West \$ sor & Apprair RIPTION  7,250sf	1.2 21 isal Distric +(-)\$ Ad	Gonz 0.50 r 22/sf ,000 t DR,R just. 7-16- Avera 0.37 0.257 None Availa 0.31 None Coller Cash	ge St ales, TX 7862 mile Northwes \$ sealtor & Appra DESCRIPTION 19 age ac/11,195sf able ge Street \$ \$	2.68/sf 30,000 aisal District +(-)\$ Adjust. +0.54 -0.67	DR,Re. DE 5-2-19 Averag 0.124a None Availab 100 yr Ainswo Cash	altor & A SCRIPTION e c/5,401s ble Flood P orth Stre	St 78629	isal Di +(-	6,500 strict )\$ Adjust. +0.12 0.12
MARKET DATA ANALYSIS	Address Abandoned Gonzales, T Proximity to Subject Sales Price Price \$/Sq. Ft. Data Source(s) ITEM Date of Sale/Time Adj. Location Site/View Improvements Utilities Flood Plain Access Sales or Financing Concessions Net Adj. (Total) Indicated Value of Subject Comments on Market Data	\$ \$ Examination DESCRIPTION N/A Average 0.064ac/2,788si NoValue-AdjLdd Available 100 yr Flood Pla Moore Street	N/A  f f Own	Peach St Gonzales 0.50 mile  DR, Realte DESCI 9-16-20 Average 0.396ac/1 None Available None Peach Str Cash	TX 78629 West \$ \$ or & Apprair RIPTION  7,250sf  reet \$ most simil	1.2 21 isal Distric +(-)\$ Ad +	Gonz 0.50 r 22/sf ,000 t DR,R just. I 7-16- Avera 0.37 0.257 None Availa 0.31 None Colle Cash 0.06	ge St ales, TX 7862 nile Northwes \$ sealtor & Appro DESCRIPTION 19 ac/11,195sf able ge Street \$ market appea	2.68/sf 30,000 aisal District +(-)\$ Adjust. +0.54 -0.67 -0.13	DR,Rei	altor & A SCRIPTION  e c/5,401s  ble Flood P orth Stre	St 78629 t \$ \$Appra N	isal Di +(-	6,500 strict )\$ Adjust. +0.12 0.12
MARKET DATA ANALYSIS	Address Abandoned Gonzales, T Proximity to Subject Sales Price Price \$/Sq. Ft. Data Source(s) ITEM Date of Sale/Time Adj. Location Site/View Improvements Utilities Flood Plain Access Sales or Financing Concessions Net Adj. (Total) Indicated Value of Subject Comments on Market Data of \$1.28/sq.ft. of lar	\$ \$ Examination DESCRIPTION N/A Average 0.064ac/2,788si NoValue-AdjLdd Available 100 yr Flood Pla Moore Street  The compand to \$2.55/sq.ft.	N/A  f Own ain  of lar	Peach St Gonzales 0.50 mile  DR, Realte DESCI 9-16-20 Average 0.396ac/1 None Available None Peach Str Cash  Str e sales are nd. Equal	TX 78629 West \$ sor & Apprair RIPTION  7,250sf  reet  most simil weight give	1.2 21 isal District +(-)\$ Ad  + liar in type en to all co	Gonz 0.50 r 22/sf ,000 t DR,R just. I 7-16- Avera 0.37 0.257 None Availa 0.31 None Colle Cash 0.06	ge St ales, TX 7862 nile Northwes \$ sealtor & Appro DESCRIPTION 19 ac/11,195sf able ge Street \$ market appea	2.68/sf 30,000 aisal District +(-)\$ Adjust. +0.54 -0.67 -0.13	DR,Rei	altor & A SCRIPTION  e c/5,401s  ble Flood P orth Stre	St 78629 t \$ \$Appra N	isal Di +(-	6,500 strict )\$ Adjust. +0.12 0.12
MARKET DATA ANALYSIS	Address Abandoned Gonzales, T Proximity to Subject Sales Price Price \$/Sq. Ft. Data Source(s) ITEM Date of Sale/Time Adj. Location Site/View Improvements Utilities Flood Plain Access Sales or Financing Concessions Net Adj. (Total) Indicated Value of Subject Comments on Market Data of \$1.28/sq.ft. of Jar opinion that the mar	\$ \$ Examination DESCRIPTION N/A Average 0.064ac/2,788st NoValue-AdjLdd Available 100 yr Flood Pla Moore Street  The compa	N/A  f Own ain  arable of lar subjet	Peach St Gonzales 0.50 mile  DR,Realte DESC 9-16-20 Average 0.396ac/1 None Available None Peach Str Cash  Str e sales are and. Equal	TX 78629 West \$ Sor & Apprair RIPTION  7,250sf  reet  most simil weight give 0/sq.ft. of le	1.2 21 isal District +(-)\$ Ad  + liar in type en to all co	Gonz 0.50 r 22/sf ,000 t DR,R just. I 7-16- Avera 0.37 0.257 None Availa 0.31 None Colle Cash 0.06	ge St ales, TX 7862 nile Northwes \$ sealtor & Appro DESCRIPTION 19 ac/11,195sf able ge Street \$ market appea	2.68/sf 30,000 aisal District +(-)\$ Adjust. +0.54 -0.67 -0.13	DR,Rei	altor & A SCRIPTION  e c/5,401s  ble Flood P orth Stre	St 78629 t \$ \$Appra N	isal Di +(-	6,500 strict )\$ Adjust. +0.12 0.12
MARKET DATA ANALYSIS	Address Abandoned Gonzales, T Proximity to Subject Sales Price Price \$/Sq. Ft. Data Source(s) ITEM Date of Sale/Time Adj. Location Site/View Improvements Utilities Flood Plain Access Sales or Financing Concessions Net Adj. (Total) Indicated Value of Subject Comments on Market Data of \$1.28/sq.ft. of lar	\$ \$ Examination DESCRIPTION N/A Average 0.064ac/2,788st NoValue-AdjLdd Available 100 yr Flood Pla Moore Street  The compa	N/A  f Own ain  arable of lar subjet	Peach St Gonzales 0.50 mile  DR, Realte DESCI 9-16-20 Average 0.396ac/1 None Available None Peach Str Cash  Str e sales are nd. Equal	TX 78629 West \$ Sor & Apprair RIPTION  7,250sf  reet  most simil weight give 0/sq.ft. of le	1.2 21 isal District +(-)\$ Ad  + liar in type en to all co	Gonz 0.50 r 22/sf ,000 t DR,R just. I 7-16- Avera 0.37 0.257 None Availa 0.31 None Colle Cash 0.06	ge St ales, TX 7862 nile Northwes \$ sealtor & Appro DESCRIPTION 19 ac/11,195sf able ge Street \$ market appea	2.68/sf 30,000 aisal District +(-)\$ Adjust. +0.54 -0.67 -0.13	DR,Rei	altor & A SCRIPTION  e c/5,401s  ble Flood P orth Stre	St 78629 t \$ \$Appra N	isal Di +(-	6,500 strict )\$ Adjust. +0.12 0.12
MARKET DATA ANALYSIS	Address Abandoned Gonzales, T Proximity to Subject Sales Price Price \$/Sq. Ft. Data Source(s) ITEM Date of Sale/Time Adj. Location Site/View Improvements Utilities Flood Plain Access Sales or Financing Concessions Net Adj. (Total) Indicated Value of Subject Comments on Market Data of \$1.28/sq.ft. of Jar opinion that the mar	\$ \$ Examination DESCRIPTION N/A Average 0.064ac/2,788st NoValue-AdjLdd Available 100 yr Flood Pla Moore Street  The compa	N/A  f Own ain  arable of lar subjet	Peach St Gonzales 0.50 mile  DR,Realte DESC 9-16-20 Average 0.396ac/1 None Available None Peach Str Cash  Str e sales are and. Equal	TX 78629 West \$ Sor & Apprair RIPTION  7,250sf  reet  most simil weight give 0/sq.ft. of le	1.2 21 isal District +(-)\$ Ad  + liar in type en to all co	Gonz 0.50 r 22/sf ,000 t DR,R just. I 7-16- Avera 0.37 0.257 None Availa 0.31 None Colle Cash 0.06	ge St ales, TX 7862 nile Northwes \$ sealtor & Appro DESCRIPTION 19 ac/11,195sf able ge Street \$ market appea	2.68/sf 30,000 aisal District +(-)\$ Adjust. +0.54 -0.67 -0.13	DR,Rei	altor & A SCRIPTION  e c/5,401s  ble Flood P orth Stre	St 78629 t \$ \$Appra N	isal Di +(-	6,500 strict )\$ Adjust. +0.12 0.12
MARKET DATA ANALYSIS	Address Abandoned Gonzales, T Proximity to Subject Sales Price Price \$/Sq. Ft. Data Source(s) ITEM Date of Sale/Time Adj. Location Site/View Improvements Utilities Flood Plain Access Sales or Financing Concessions Net Adj. (Total) Indicated Value of Subject Comments on Market Data of \$1.28/sq.ft. of Jar opinion that the mar	\$ \$ Examination DESCRIPTION N/A Average 0.064ac/2,788st NoValue-AdjLdd Available 100 yr Flood Pla Moore Street  The compa	N/A  f Own ain  arable of lar subjet	Peach St Gonzales 0.50 mile  DR,Realte DESC 9-16-20 Average 0.396ac/1 None Available None Peach Str Cash  Str e sales are nd. Equal	TX 78629 West \$ Sor & Apprair RIPTION  7,250sf  reet  most simil weight give 0/sq.ft. of le	1.2 21 isal District +(-)\$ Ad  + liar in type en to all co	Gonz 0.50 r 22/sf ,000 t DR,R just. I 7-16- Avera 0.37 0.257 None Availa 0.31 None Colle Cash 0.06	ge St ales, TX 7862 nile Northwes \$ sealtor & Appro DESCRIPTION 19 ac/11,195sf able ge Street \$ market appea	2.68/sf 30,000 aisal District +(-)\$ Adjust. +0.54 -0.67 -0.13	DR,Rei	altor & A SCRIPTION  e c/5,401s  ble Flood P orth Stre	St 78629 t \$ \$Appra N	isal Di +(-	6,500 strict )\$ Adjust. +0.12 0.12
MARKET DATA ANALYSIS	Address Abandoned Gonzales, T Proximity to Subject Sales Price Price \$/Sq. Ft. Data Source(s) ITEM Date of Sale/Time Adj. Location Site/View Improvements Utilities Flood Plain Access Sales or Financing Concessions Net Adj. (Total) Indicated Value of Subject Comments on Market Data of \$1.28/sq.ft. of lar opinion that the mar	\$ \$ Examination DESCRIPTION N/A Average 0.064ac/2,788si NoValue-AdjLdd Available 100 yr Flood Pla Moore Street  The compand to \$2.55/sq.ft. rket value of the	N/A  f Own ain  of lar subjece att	Peach St Gonzales 0.50 mile  DR,Realto DESCI 9-16-20 Average 0.396ac/1 None Available None Peach Str Cash  The sales are and. Equal ect is \$1.50	TX 78629 West \$ Sor & Apprair RIPTION  7,250sf  reet  most simil weight give 0/sq.ft. of laddenda.	1.2 21 isal District +(-)\$ Ad  + isal pistrict +(-)\$ Ad  hisal pistrict and for the	Gonz 0.50 r 22/sf ,000 t DR,R just. 7-16- Avera 0.37 0.257 None Availa 0.31 None Collec Cash 0.06	ge St ales, TX 7862 nile Northwes \$ sealtor & Appra DESCRIPTION 19 ac/11,195sf able  ge Street  X - \$ smarket appea s used within	2.68/sf 30,000 aisal District +(-)\$ Adjust. +0.54 -0.67 -0.13 2.55 al in the area. Ti	DR,Re DE 5-2-19 Averag 0.124a None Availab 100 yr Ainswo Cash	altor & A SCRIPTION  Be C/5,401s  Sole Flood P  orth Stre  Let value is the a	St 78629 t \$ \$Appra N St Idain et \$ \$ \$ \$ \$ \$ \$ \$ \$ \$ \$ \$ \$ \$ \$ \$ \$ \$	isal Di +(-	6,500 strict )\$ Adjust. +0.12 0.12 1.32 om
	Address Abandoned Gonzales, T Proximity to Subject Sales Price Price \$/Sq. Ft. Data Source(s) ITEM Date of Sale/Time Adj. Location Site/View Improvements Utilities Flood Plain Access Sales or Financing Concessions Net Adj. (Total) Indicated Value of Subject Comments on Market Data of \$1.28/sq.ft. of lar opinion that the mail Comments and Conditions Final Reconciliation	\$ \$ Examination DESCRIPTION N/A Average 0.064ac/2,788si NoValue-AdjLdd Available 100 yr Flood Pla Moore Street  The compand to \$2.55/sq.ft. rket value of the	N/A  f Own ain  of lar subjece att	Peach St Gonzales 0.50 mile  DR,Realto DESC 9-16-20 Average 0.396ac/1 None Available None Peach Str Cash  The sales are and. Equal ect is \$1.50 tached add	TX 78629 West \$ Sor & Apprair RIPTION  7,250sf  reet  - \$ most simil weight give 0/sq.ft. of laddenda.	1.2 21 isal District +(-)\$ Ad  + liar in type en to all co and for the	Gonz 0.50 r 22/sf ,000 t DR,R just. 7-16- Avera 0.37 0.257 None Availa 0.31 None Collectash 0.06 1-1 1.28 , size and comparable \$4,182.	ge St ales, TX 7862 nile Northwes \$ sealtor & Appra DESCRIPTION 19 19 19 19 20 20 20 21 21 21 21 21 21 21 21 21 21 21 21 21	2.68/sf 30,000 aisal District +(-)\$ Adjust. +0.54 -0.67 -0.13 2.55 al in the area. Tithe appraisal re	Onzal O.50 m  DR,Re DE 5-2-19 Averag O.124a None Availab 100 yr Ainswo Cash  X +	altor & A SCRIPTION  Be C/5,401s  Sle Flood P  orth Stre  Let value is the a	St 78629 t \$ \$Appra N lain et \$ \$ \$ \$ \$ \$ \$ \$ \$ \$ \$ \$ \$ \$ \$ \$ \$ \$	ged from	6,500 strict )\$ Adjust. +0.12 0.12 1.32 om
	Address Abandoned Gonzales, T Proximity to Subject Sales Price Price \$/Sq. Ft. Data Source(s) ITEM Date of Sale/Time Adj. Location Site/View Improvements Utilities Flood Plain Access Sales or Financing Concessions Net Adj. (Total) Indicated Value of Subject Comments on Market Data of \$1.28/sq.ft. of lar opinion that the mail Comments and Conditions Final Reconciliation	\$ \$ Examination DESCRIPTION N/A Average 0.064ac/2,788si NoValue-AdjLdd Available 100 yr Flood Pla Moore Street  The compand to \$2.55/sq.ft. rket value of the	N/A  f Own ain  of lar subjece att	Peach St Gonzales 0.50 mile  DR,Realto DESC 9-16-20 Average 0.396ac/1 None Available None Peach Str Cash  The sales are and. Equal ect is \$1.50 tached add	TX 78629 West \$ Sor & Apprair RIPTION  7,250sf  reet  - \$ most simil weight give 0/sq.ft. of laddenda.	1.2 21 isal District +(-)\$ Ad  + liar in type en to all co and for the	Gonz 0.50 r 22/sf ,000 t DR,R just. 7-16- Avera 0.37 0.257 None Availa 0.31 None Collectash 0.06 1-1 1.28 , size and comparable \$4,182.	ge St ales, TX 7862 nile Northwes \$ sealtor & Appra DESCRIPTION 19 19 19 19 20 20 20 21 21 21 21 21 21 21 21 21 21 21 21 21	2.68/sf 30,000 aisal District +(-)\$ Adjust. +0.54 -0.67 -0.13 2.55 al in the area. Tithe appraisal re	Onzal O.50 m  DR,Re DE 5-2-19 Averag O.124a None Availab 100 yr Ainswo Cash  X +	altor & A SCRIPTION  Be C/5,401s  Sle Flood P  orth Stre  Let value is the a	St 78629 t \$ \$Appra N lain et \$ \$ \$ \$ \$ \$ \$ \$ \$ \$ \$ \$ \$ \$ \$ \$ \$ \$	ged from	6,500 strict )\$ Adjust. +0.12 0.12 1.32 om
	Address Abandoned Gonzales, T Proximity to Subject Sales Price Price \$/Sq. Ft. Data Source(s) ITEM Date of Sale/Time Adj. Location Site/View Improvements Utilities Flood Plain Access Sales or Financing Concessions Net Adj. (Total) Indicated Value of Subject Comments on Market Data of \$1.28/sq.ft. of Jar opinion that the mail Comments and Conditions Final Reconciliation constructed for thos	\$ \$ Examination DESCRIPTION N/A Average 0.064ac/2,788si NoValue-AdjLdd Available 100 yr Flood Pla Moore Street  The compand to \$2.55/sq.ft. rket value of the of Appraisal S S S S S S S S S S S S S S S S S S S	N/A  f Own ain  of lar subjected att	Peach St Gonzales 0.50 mile  DR,Realto DESC 9-16-20 Average 0.396ac/1 None Available None Peach Str Cash  Str e sales are nd. Equal ect is \$1.50 tached add	TX 78629 West \$ Or & Apprair RIPTION  7,250sf  reet  most simil weight give object, of laddenda.	1.2 21 isal Districe +(-)\$ Ad  + isal pistrice +(-)\$ Ad  isal pistrice isal pistrice isal continuous its isal pistrice isal pistrice isal continuous its isal pistrice is	Gonz 0.50 r 22/sf ,000 t DR,R just. 7-16- Avera 0.37 0.257 None Availa 0.31 None Collector Cash 0.06 4 1.28 , size and comparable \$4,182.	ge St ales, TX 7862 mile Northwes \$ sealtor & Appra DESCRIPTION 19 ac/11,195sf able ge Street   Appra  subsequently the sealtor of the sealto	2.68/sf 30,000 aisal District +(-)\$ Adjust. +0.54 -0.67 -0.13 2.55 al in the area. Ti	DR,Re DE 5-2-19 Averag 0.124a None Availab 100 yr Ainswo Cash  X +	altor & A SCRIPTION  Be C/5,401s  Sle Flood P  orth Stre  Let value is the a  Iso limit  O' decre	St 78629  t \$ \$ Appra N  sf stain et \$ \$ ed wheease	ged freser's	6,500 strict )\$ Adjust. +0.12 1.32 om
	Address Abandoned Gonzales, T Proximity to Subject Sales Price \$/Sq. Ft. Data Source(s) ITEM Date of Sale/Time Adj. Location Site/View Improvements Utilities Flood Plain Access Sales or Financing Concessions Net Adj. (Total) Indicated Value of Subject Comments on Market Data of \$1.28/sq.ft. of Jan opinion that the mail Comments and Conditions Final Reconciliation constructed for thos due to the usability	\$ Examination DESCRIPTION N/A Average 0.064ac/2,788si NoValue-AdjLdd Available 100 yr Flood Pla Moore Street  The compand to \$2.55/sq.ft. rket value of the of Appraisal S The property is note reason the high	N/A  f Own ain  of lar subjected att	Peach St Gonzales 0.50 mile  DR,Realto DESC 9-16-20 Average 0.396ac/1 None Available None Peach Str Cash  X +  e sales are nd. Equal ect is \$1.50 tached add	TX 78629 West \$ Or & Apprair RIPTION  7,250sf  reet  - \$ most simil weight give object, of laddenda.	1.2 21 isal District +(-)\$ Ad  tiar in type en to all co and for the	Gonz 0.50 r 22/sf ,000 t DR,R just. 7-16- Avera 0.37 0.257 None Availa 0.31 None Collection Cash 0.06 4 1.28 1.28 1.28 1.28 1.28 1.28 1.28 1.28	ge St ales, TX 7862 mile Northwes \$ ealtor & Appra DESCRIPTION 19 age ac/11,195sf able ge Street     X -   \$ market appea   s used within   thin the 100 y   to the adjoiningerty in the appeal	2.68/sf 30,000 aisal District +(-)\$ Adjust.  +0.54  -0.67  -0.13  2.55 al in the area. The appraisal researche points  rear flood plain glandowner was raiser's points	DR,Re DE 5-2-19 Averag 0.124a None Availab 100 yr Ainswo Cash  X +	altor & A SCRIPTION  e c/5,401s  ele Flood P orth Stree  elet value is the a	St 78629  I S S Appra N N Sf Ses ran ed wheease ed wheease the person of	ged from ser's	6,500 strict )\$ Adjust. +0.12 1.32 om
	Address Abandoned Gonzales, T Proximity to Subject Sales Price Price \$/Sq. Ft. Data Source(s) ITEM Date of Sale/Time Adj. Location Site/View Improvements Utilities Flood Plain Access Sales or Financing Concessions Net Adj. (Total) Indicated Value of Subject Comments on Market Data of \$1.28/sq.ft. of Jar opinion that the mat Comments and Conditions Final Reconciliation constructed for thos due to the usability I (WE) ESTIMATE THE M	\$ \$ Examination DESCRIPTION N/A Average 0.064ac/2,788st NoValue-AdjLdd Available 100 yr Flood Pla Moore Street  The compa d to \$2.55/sq.ft. rket value of the of Appraisal S The property is no se reason the hig and marketabilit MARKET VALUE	N/A  f Own ain  of lar subjected att	Peach St Gonzales 0.50 mile  DR,Realto DESC 9-16-20 Average 0.396ac/1 None Available None Peach Str Cash  X +  e sales are nd. Equal ect is \$1.50 tached add	TX 78629 West \$ Or & Apprair RIPTION  7,250sf  reet  - \$ most simil weight give object, of laddenda.	1.2 21 isal District +(-)\$ Ad  tiar in type en to all co and for the	Gonz 0.50 r 22/sf ,000 t DR,R just. I 7-16- Avera 0.37 0.257 None Colle Cash 0.06 4 1.28 1.28 1.28 1.28 1.28 1.28 1.28 1.28	ge St ales, TX 7862 mile Northwes \$ sealtor & Appra DESCRIPTION 19 age ac/11,195sf able  ge Street  \$ market appea s used within  ithin the 100 y to the adjoini perty in the ap Doctober 22, 20	2.68/sf 30,000 aisal District +(-)\$ Adjust.  +0.54  -0.67  -0.13  2.55 al in the area. Tithe appraisal refundamental points of the appraisal p	DR,Rei DE 5-2-19 Averag 0.124a None Availab 100 yr Ainswo Cash  X +	altor & A SCRIPTION  e c/5,401s  ele Flood P orth Stre  let value is the a	St 78629  t \$ \$ Appra N  sf stain et \$ \$ ed wheease	ged from ser's	6,500 strict )\$ Adjust. +0.12 1.32 om
	Address Abandoned Gonzales, T Proximity to Subject Sales Price Price \$/Sq. Ft. Data Source(s) ITEM Date of Sale/Time Adj. Location Site/View Improvements Utilities Flood Plain Access Sales or Financing Concessions Net Adj. (Total) Indicated Value of Subject Comments on Market Data of \$1.28/sq.ft. of lar opinion that the mar Comments and Conditions Final Reconciliation constructed for those due to the usability I (WE) ESTIMATE THE M Appraiser Leati Me	\$ \$ Examination DESCRIPTION N/A Average 0.064ac/2,788st NoValue-AdjLdd Available 100 yr Flood Pla Moore Street  The compa d to \$2.55/sq.ft. rket value of the of Appraisal S The property is no se reason the hig and marketability MARKET VALUE AMARKET VALUE AMARKET VALUE S The Telegraphy of the series of the higher than the series of the s	N/A  f Own ain  arable of lar subjected att	Peach St Gonzales 0.50 mile  DR, Realton DESC 9-16-20 Average 0.396ac/1 None Available None Peach Str Cash  The sales are nd. Equal ect is \$1.50 tached add  ge enough and best in the gropery ED, of the	TX 78629 West \$ Or & Apprair RIPTION  7,250sf  reet  - \$ most simil weight give object, of laddenda.	1.2 21 isal District +(-)\$ Ad  tiar in type en to all co and for the	Gonz 0.50 r 22/sf ,000 t DR,R just. 7-16- Avera 0.37 0.257 None Availa 0.31 None Colle Cash 0.06 1 1.28 1.28 1.28 2.51 2.51 2.51 3.51 3.51 3.51 3.51 3.51 3.51 3.51 3	ge St ales, TX 7862 nile Northwes \$ sealtor & Appra DESCRIPTION 19 19 19 19 20 20 20 30 31 31 31 31 31 31 31 31 31 31 31 31 31	2.68/sf 30,000 aisal District +(-)\$ Adjust.  +0.54  -0.67  -0.13  2.55 al in the area. The appraisal reference of the appraisal r	DR,Rei DE 5-2-19 Averag 0.124a None Availab 100 yr Ainswo Cash  X +	altor & A SCRIPTION  e c/5,401s  ele Flood P orth Stre  let value is the a	St 78629  I S S Appra N N Sf Ses ran ed wheease ed wheease the person of	ged from ser's	6,500 strict )\$ Adjust. +0.12 1.32 om
	Address Abandoned Gonzales, T Proximity to Subject Sales Price Price \$/Sq. Ft. Data Source(s) ITEM Date of Sale/Time Adj. Location Site/View Improvements Utilities Flood Plain Access Sales or Financing Concessions Net Adj. (Total) Indicated Value of Subject Comments on Market Data of \$1.28/sq.ft. of lar opinion that the mar Comments and Conditions Final Reconciliation Constructed for thos due to the usability I (WE) ESTIMATE THE M Appraiser Leati Me Date of Signature and Report	\$ \$ Examination DESCRIPTION N/A Average 0.064ac/2,788si NoValue-AdjLdd Available 100 yr Flood Pla Moore Street  The compa and to \$2.55/sq.ft. rket value of the of Appraisal S The property is no se reason the hid and marketability MARKET VALUE The compa and to \$2.55/sq.ft. rket value of the of Appraisal S The property is no se reason the hid and marketability ARKET VALUE The compa and to \$2.55/sq.ft. Cotober 2	N/A  f Own ain  arable of lar subject at the state of lar subject at the state of lar subject at the state of lar	Peach St Gonzales 0.50 mile  DR,Realto DESC 9-16-20 Average 0.396ac/1 None Available None Peach Str Cash  The sales are and. Equal act is \$1.50 tached add  ge enough and best in the properties prope	TX 78629 West \$ Or & Apprair RIPTION  7,250sf  reet  - \$ most simil weight give object, of laddenda.	1.2 21 isal District +(-)\$ Ad  tiar in type en to all co and for the	Gonz 0.50 r 22/sf ,000 t DR,R just. 7-16- Avera 0.37 0.257 None Availa 0.31 None Colle Cash 0.06 4 1.28 1.28 1.28 1.28 1.28 1.28 1.28 1.28	ge St ales, TX 7862 mile Northwes \$ sealtor & Appra DESCRIPTION 19 19 19 19 19 20 20 20 21 21 21 21 21 21 21 21 21 21 21 21 21	2.68/sf 30,000 aisal District +(-)\$ Adjust.  +0.54  -0.67  -0.13  2.55 al in the area. The appraisal reference of the appraisal r	DR,Re DE 5-2-19 Averag 0.124a None Availab 100 yr Ainswo Cash  X +	altor & A SCRIPTION  e c/5,401s  ele Flood P orth Stre  let value is the a	St 78629  I S S Appra N N Sf Ses ran ed wheease ed wheease the person of	ged from ser's	6,500 strict )\$ Adjust. +0.12 1.32 om
RECONCILIATION   MARKET DATA ANALYSIS	Address Abandoned Gonzales, T Proximity to Subject Sales Price Price \$/Sq. Ft. Data Source(s) ITEM Date of Sale/Time Adj. Location Site/View Improvements Utilities Flood Plain Access Sales or Financing Concessions Net Adj. (Total) Indicated Value of Subject Comments on Market Data of \$1.28/sq.ft. of lar opinion that the mar Comments and Conditions Final Reconciliation Constructed for thos due to the usability I (WE) ESTIMATE THE M Appraiser Leati Me Date of Signature and Reportitle State Certified	\$ \$ Examination DESCRIPTION N/A Average 0.064ac/2,788st NoValue-AdjLdd Available 100 yr Flood Pla Moore Street  The compa d to \$2.55/sq.ft. rket value of the of Appraisal S The property is no se reason the hig and marketability MARKET VALUE AMARKET VALUE AMARKET VALUE S The Telegraphy of the series of the higher than the series of the s	N/A  f Own ain  arable of lar subject at the state of lar subject at the state of lar subject at the state of lar	Peach St Gonzales 0.50 mile  DR,Realto DESC 9-16-20 Average 0.396ac/1 None Available None Peach Str Cash  The sales are and. Equal act is \$1.50 tached add  ge enough and best in the properties prope	TX 78629 West \$ Sor & Apprair RIPTION  7,250sf  reet  - \$ most simil weight give 0/sq.ft. of ladenda.	1.2 21 isal District +(-)\$ Ad  +  liar in type en to all co and for the  e. plus its property is rect value notenny as	Gonz 0.50 r 22/sf ,000 t DR,R just. 7-16- Avera 0.37 0.257 None Availa 0.31 None Colle Cash 0.06 4 1.28 1.28 1.28 1.28 1.28 1.28 1.28 1.28	ge St ales, TX 7862 mile Northwes \$ sealtor & Appra DESCRIPTION 19 ge ac/11,195sf able ge Street \$ market appea s used within berty in the ap Doctober 22, 20 y Appraiser (if appl nature October ate Certified (in the content of the	2.68/sf 30,000 aisal District +(-)\$ Adjust.  +0.54  -0.67  -0.13  2.55 al in the area. The appraisal reference of the appraisal r	DR,Re DE 5-2-19 Averag 0.124a None Availab 100 yr Ainswo Cash  X +	altor & A SCRIPTION  e c/5,401s  ele Flood P orth Stre  let value is the a	St 78629  I S S Appra N N Sf Ses ran ed wheease ed wheease the person of	ged froser's	6,500 strict )\$ Adjust.  +0.12  0.12  1.32 om  n be ie
	Address Abandoned Gonzales, T Proximity to Subject Sales Price Price \$/Sq. Ft. Data Source(s) ITEM Date of Sale/Time Adj. Location Site/View Improvements Utilities Flood Plain Access Sales or Financing Concessions Net Adj. (Total) Indicated Value of Subject Comments on Market Data of \$1.28/sq.ft. of lar opinion that the mai Comments and Conditions  Final Reconciliation Constructed for thos due to the usability I (WE) ESTIMATE THE M Appraiser Leati Me Date of Signature and Repo Title State Certificet State Certification # T)	\$ \$ Examination DESCRIPTION N/A Average 0.064ac/2,788si NoValue-AdjLdd Available 100 yr Flood Pla Moore Street  The compa and to \$2.55/sq.ft. rket value of the of Appraisal S The property is no se reason the hid and marketability MARKET VALUE The compa and to \$2.55/sq.ft. rket value of the of Appraisal S The property is no se reason the hid and marketability ARKET VALUE The compa and to \$2.55/sq.ft. Cotober 2	N/A  f Own ain  arable of lar subject at the state of lar subject at the state of lar subject at the state of lar	Peach St Gonzales 0.50 mile  DR,Realto DESC 9-16-20 Average 0.396ac/1 None Available None Peach Str Cash  The sales are and. Equal act is \$1.50 tached add  ge enough and best in the properties prope	TX 78629 West \$ Sor & Apprair RIPTION  7,250sf  reet  - \$ most simil weight give 0/sq.ft. of ladenda.	1.2 21 isal District +(-)\$ Ad  +(-)\$ Ad  +  liar in type en to all co and for the  e. plus its property is rect value Botenny As	Gonz 0.50 r 22/sf ,000 t DR,R just. 7-16- Avera 0.37 0.257 None Availa 0.31 None Colle Cash 0.06 4 1.28 1.28 1.28 1.28 1.28 1.28 1.28 1.28	ge St ales, TX 7862 mile Northwes \$ sealtor & Appra DESCRIPTION 19 ac/11,195sf able ge Street  The sealtor within sealtor within the 100 y to the adjoint operty in the apportance of the potential of the potenti	2.68/sf 30,000 aisal District +(-)\$ Adjust.  +0.54  -0.67  -0.13  2.55 al in the area. The appraisal reference of the appraisal r	DR,Re DE 5-2-19 Averag 0.124a None Availab 100 yr Ainswo Cash  X +	altor & A SCRIPTION  e c/5,401s  ele Flood P orth Stre  let value is the a	St 78629  I S S Appra N N Sf Ses ran ed wheease ed wheease the person of	ged froser's	6,500 strict )\$ Adjust.  +0.12  0.12  1.32 om  n be ie
	Address Abandoned Gonzales, T Proximity to Subject Sales Price Price \$/Sq. Ft. Data Source(s) ITEM Date of Sale/Time Adj. Location Site/View Improvements Utilities Flood Plain Access Sales or Financing Concessions Net Adj. (Total) Indicated Value of Subject Comments on Market Data of \$1.28/sq.ft. of lar opinion that the mai Comments and Conditions Final Reconciliation constructed for thos due to the usability I (WE) ESTIMATE THE M Appraiser Leati Me Date of Signature and Repo Title State Certified	\$ \$ Examination DESCRIPTION N/A Average 0.064ac/2,788si NoValue-AdjLdd Available 100 yr Flood Pla Moore Street  The compand to \$2.55/sq.ft. rket value of the of Appraisal Ser reason the higher and marketability MARKET VALUE The compand to \$2.55/sq.ft. rket value of the of Appraisal Ser reason the higher and marketability ARKET VALUE The compand to \$2.55/sq.ft. The property is not ser reason the higher and marketability ARKET VALUE The compand to \$2.55/sq.ft. The property is not ser reason the higher and marketability ARKET VALUE The compand to \$2.55/sq.ft. The property is not ser reason the higher and marketability ARKET VALUE The compand to \$2.55/sq.ft. The property is not ser reason the higher and marketability ARKET VALUE The compand to \$2.55/sq.ft.	N/A  f Own ain  arable of lar subject at the state of lar subject at the state of lar subject at the state of lar	Peach St Gonzales 0.50 mile  DR,Realto DESC 9-16-20 Average 0.396ac/1 None Available None Peach Str Cash  The sales are and. Equal act is \$1.50 tached add  ge enough and best in the properties prope	TX 78629 West \$ Sor & Apprair RIPTION  7,250sf  reet  - \$ most simil weight give 0/sq.ft. of ladenda.	1.2 21 isal District +(-)\$ Ad  +  liar in type en to all co and for the  e. plus its property is rect value notenny as	Gonz 0.50 r 22/sf ,000 t DR,R just. 7-16- Avera 0.37 0.257 None Availa 0.31 None Colle Cash 0.06 4 1.28 1.28 1.28 1.28 1.28 1.28 1.28 1.28	ge St ales, TX 7862 mile Northwes \$ sealtor & Appra DESCRIPTION 19 ac/11,195sf able ge Street  Table ge Street  sused within berty in the apportonerty in the apporton	2.68/sf 30,000 aisal District +(-)\$ Adjust.  +0.54  -0.67  -0.13  2.55 al in the area. Ti the appraisal re  vear flood plain rg landowner v braisers poinis 020 The Be li licable) Albert per 23, 2020 General Apprais	DR,Re DE 5-2-19 Averag 0.124a None Availab 100 yr Ainswo Cash  X +	altor & A SCRIPTION  e c/5,401s  ele Flood P orth Stre  let value is the a	St 78629  I S S Appra N N Sf Ses ran ed wheease ed wheease the person of	ged froser's	6,500 strict )\$ Adjust. +0.12  0.12  1.32 om  n be
	Address Abandoned Gonzales, T Proximity to Subject Sales Price Price \$/Sq. Ft. Data Source(s) ITEM Date of Sale/Time Adj. Location Site/View Improvements Utilities Flood Plain Access Sales or Financing Concessions Net Adj. (Total) Indicated Value of Subject Comments on Market Data of \$1.28/sq.ft. of lar opinion that the mai Comments and Conditions  Final Reconciliation constructed for thos due to the usability I (WE) ESTIMATE THE M Appraiser Leati Me Date of Signature and Repo Title State Certificet State Certification # TO Or State License #	\$ \$ Examination DESCRIPTION N/A Average 0.064ac/2,788si NoValue-AdjLdd Available 100 yr Flood Pla Moore Street  The compa and to \$2.55/sq.ft. rket value of the of Appraisal Ser reason the hic and marketabilit MARKET VALUE The property is not be reason the hic and marketabilit MARKET VALUE The property is not be reason the hic and marketabilit MARKET VALUE The property is not be reason the hic and marketabilit MARKET VALUE The property is not be reason the hic and marketabilit MARKET VALUE The property is not be reason the hic and marketabilit MARKET VALUE The property is not be reason the hic and marketabilit MARKET VALUE The property is not be reason the hic and marketabilit MARKET VALUE The property is not be reason the hic and marketabilit MARKET VALUE The property is not be reason the hic and marketabilit MARKET VALUE The property is not be reason the hic and marketabilit MARKET VALUE The property is not be reason the hic and marketabilit MARKET VALUE The property is not be reason the hic and marketabilit MARKET VALUE The property is not be reason the hic and marketabilit MARKET VALUE The property is not be reason the hic and marketabilit MARKET VALUE The property is not be reason the hic and marketabilit MARKET VALUE The property is not be reason the hic and marketability The property is not be reason the hic and marketability The property is not be reason the hic and marketability The property is not be reason the hic and marketability The property is not be reason the hic and marketability The property is not be reason the hic and marketability The property is not be reason the hic and marketability The property is not be reason the hic and marketability The property is not be reason the hic and marketability The property is not be reason the hic and marketability The property is not be reason the hic and marketability The property is not be reason the hic and marketability The property is not be reason the hic and marketability The property is not be reason the hic and marketability The property is not	N/A  f Own ain  of lar subjected att  of lar praise.	Peach St Gonzales 0.50 mile  DR, Realto DESC 9-16-20 Average 0.396ac/1 None Available None Peach Str Cash  Str e sales are nd. Equal ect is \$1.50 tached add ge enough	TX 78629 West \$ Sor & Apprair RIPTION  7,250sf  reet  - \$ most simil weight give 0/sq.ft. of ladenda.	1.2 21 isal District +(-)\$ Ad  +(-)\$ Ad  +  liar in type en to all co and for the  e. plus its property is rect value Botenny As	Gonz 0.50 r 22/sf ,000 t DR,R just. 7-16- Avera 0.37 0.257 None Availa 0.31 None Colled Cash 0.06  4 1.28 , size and 0.07 mparable \$4,182.	ge St ales, TX 7862 mile Northwes \$ sealtor & Appra DESCRIPTION 19 ac/11,195sf able ge Street  Table ge Street  sused within berty in the apportonerty in the apporton	2.68/sf 30,000 aisal District +(-)\$ Adjust.  +0.54  -0.67  -0.13  2.55 al in the area. Til the appraisal residence opinion of the area opinion	DR, Re. DB, Ser. DB,	altor & A SCRIPTION e c/5,401s e c/5,401s flood P orth Stre e tet value is the a	St 78629  I S S Appra N N Sf Ses ran ed wheease ed wheease the person of	ged fra ser's	6,500 strict )\$ Adjust. +0.12  0.12  1.32 om  n be
	Address Abandoned Gonzales, T Proximity to Subject Sales Price Price \$/Sq. Ft. Data Source(s) ITEM Date of Sale/Time Adj. Location Site/View Improvements Utilities Flood Plain Access Sales or Financing Concessions Net Adj. (Total) Indicated Value of Subject Comments on Market Data of \$1.28/sq.ft. of lar opinion that the mail Comments and Conditions  Final Reconciliation Constructed for those due to the usability I (WE) ESTIMATE THE M Appraiser Leati Me Date of Signature and Reportitle State Certification # D Or State License # Expiration Date of State C	\$ \$ Examination DESCRIPTION N/A Average 0.064ac/2,788si NoValue-AdjLdd Available 100 yr Flood Pla Moore Street  The compa d to \$2.55/sq.ft. rket value of the of Appraisal S The property is note reason the hid and marketability MARKET VALUE of Residential Ap 11334495-R  riffication or License	N/A  f Own ain  arable of lar subjected att  ot lar praise	Peach St Gonzales 0.50 mile  DR, Realtr DESC 9-16-20 Average 0.396ac/1 None Available None Peach Str Cash  Str e sales are nd. Equal ect is \$1.50 tached add  ge enough and best in the properties  20 01/31/21	TX 78629 West \$ Sor & Apprair RIPTION  7,250sf  reet  - \$ most simil weight give 0/sq.ft. of ladenda.	1.2 21 isal District +(-)\$ Ad  +(-)\$ Ad  +  liar in type en to all co and for the  e. plus its property is rect value Botenny As	Gonz 0.50 r 22/sf ,000 t DR,R just. 7-16- Avera 0.37 0.257 None Availa 0.31 None Colled Cash 0.06 4 1.28 , size and comparable \$4,182.  Lecation w to be sold of the pro Soft Cash Cash Comparable State Certif Or State Lic Expiration I	ge St ales, TX 7862 mile Northwes \$ ealtor & Appra DESCRIPTION 19 age ac/11,195sf able ge Street  TX - \$ market appea s used within berty in the ap Doctober 22, 20 y Appraiser (if appl nature October ate Certified (ication # TX- ease # Date of State Certifier  October 5 State Certifier  Oct	2.68/sf 30,000 aisal District +(-)\$ Adjust.  +0.54  -0.67  -0.13  2.55 al in the area. Til the appraisal residence of the apprais	DR, Re. DB, Ser. DB,	altor & A SCRIPTION e c/5,401s e c/5,401s flood P orth Stre  let value is the a	St 78629  I S S Appra N N Sf Ses ran Apprairies ease the pi 2,091	ged fra ser's	6,500 strict )\$ Adjust. +0.12  0.12  1.32 om  n be
	Address Abandoned Gonzales, T Proximity to Subject Sales Price Price \$/Sq. Ft. Data Source(s) ITEM Date of Sale/Time Adj. Location Site/View Improvements Utilities Flood Plain Access Sales or Financing Concessions Net Adj. (Total) Indicated Value of Subject Comments on Market Data of \$1.28/sq.ft. of lar opinion that the mai Comments and Conditions  Final Reconciliation constructed for thos due to the usability I (WE) ESTIMATE THE M Appraiser Leati Me Date of Signature and Repo Title State Certificet State Certification # TO Or State License #	\$ \$ Examination DESCRIPTION N/A Average 0.064ac/2,788si NoValue-AdjLdd Available 100 yr Flood Pla Moore Street  The compa d to \$2.55/sq.ft. rket value of the of Appraisal S The property is note reason the higher than the property is note that the property is not the property is	N/A  f Own ain  ot lar subjected att	Peach St Gonzales 0.50 mile  DR, Realtr DESC 9-16-20 Average 0.396ac/1 None Available None Peach Str Cash  Str e sales are nd. Equal ect is \$1.50 tached add  ge enough and best in the properties and best in the	TX 78629 West \$ Sor & Apprair RIPTION  7,250sf  eet  most simil weight give 0/sq.ft. of led denda.  I to Inforove se of the r	liar in type en to all coand for the	Gonz 0.50 r 22/sf ,000 t DR,R just. 7-16- Avera 0.37 0.257 None Availa 0.31 None Colled Cash 0.06 4 1.28 , size and 0mparable \$4,182.  Lecation w to be sold of the proparation of the p	ge St ales, TX 7862 mile Northwes \$ ealtor & Appra DESCRIPTION 19 age ac/11,195sf able ge Street  TX - \$ market appea s used within berty in the ap Detober 22, 20 y Appraiser (if appl nature October ate Certified (ication # TX- ease # Date of State Certified IX Did Not Ins	2.68/sf 30,000 aisal District +(-)\$ Adjust.  +0.54  -0.67  -0.13  2.55 al in the area. Til the appraisal residence opinion of the area opinion	DR, Re. DB, Ser. DB,	altor & A SCRIPTION e c/5,401s e c/5,401s flood P orth Stre  let value is the a	St 78629  I S S Appra N S S S S S S S S S S S S S S S S S S	ged freser's	6,500 strict )\$ Adjust. +0.12  0.12  1.32 om  n be

Supplemental Addendum

File No. 20-1-9

_		Supplies that Addendant	-	1 HC HO. ZU-1-9	
Borrower					
<b>Property Address</b>	Abandoned Center Street				
City	Gonzales	County Gonzales	State	TX Zip Code	78629
Lender/Client	Marilyn Schmidt				<u> </u>

Land: General Comments/Appraisal Conditions

All weight given to the Sales Comparison Approach as it tends to show the attitudes of buyers and sellers in the local market. Equal weight given to all comparables used within the Sales Comparison Approach of this appraisal report it is the appraiser's opinion that market value of the property in current condition is \$1.50/sq.ft. of land for a total of \$4,182, the highest and best use of the property is to sell to an adjoining land owner as it isn't large enough to be improved, with that being said the value of the property would be decrease by 50% due to the fact that it has limited use to any one other then the adjoining land owner. The appraiser determined the market value of the property at time of appraisal to be as follows;

2,788 sq.ft. x 1.50/sq.ft. = 4.182 divided by 50% due to limited usability 4.182 - 2.091 = 2.091 land value when sold to adjoining land owner

orrower					File	No. 20-1-9
operty Address Abandone by Gonzales	ed Center Street	County (	Gonzales		State TX	Zip Code 78629
nder/Client Marilyn S						10020
APPRAISAL AN	D REPORT IDENT	<b>STRUCTION</b>				
This Report is one of th	e following types:		2 200 4 00			
Appraisal Report	(A written report prepared un	nder Standards Rule	2-2(a) , pursuant to	the Scope of Wor	rk, as disclose	ed elsewhere in this report.)
Restricted Appraisal Report	(A written report prepared ur restricted to the stated intend				ork, as disclos	sed elsewhere in this report,
Comments on S	Standards Rule 2	2-3				
- The reported analyses, opinicanalyses, opinions, and concided the unless otherwise indicated, I unless otherwise indicated, I period immediately preceding and I have no bias with respect to the My engagement in this assignment, the amount of the value of the walue of the walu	ained in this report are true and coons, and conclusions are limited usions.  I have no present or prospective in have performed no services, as acceptance of this assignment, to the property that is the subject goment was not contingent upon eting this assignment is not continuous, opinion, the attainment of a stipu conclusions were developed, and	interest in the property the an appraiser or in any other of this report or the particle developing or reporting particulated result, or the occurred this report has been prepared on of the property that is the control of the property that is the property that is the control of the property that is the property that it is the	at is the subject of this re her capacity, regarding the es involved with this asso predetermined results. hent or reporting of a pre- rence of a subsequent ev pared, in conformity with the subject of this report.	report and no perso the property that is the signment. The determined value or yent directly related to the Uniform Standa	onal interest with the subject of th r direction in va to the intended	h respect to the parties involved.  It is report within the three-year  It is that favors the cause of the use of this appraisal.
My Opinion of Reasonab	offered on the market prior to ole Exposure Time for the su activity for similar propertie	ubject property at the	mmation of a sale at m	narket value on the	e effective date	
Note any USPAP-rela	Appraisal and Reted issues requiring dissibility the 100 years of the flood plain area.	closure and any st	tate mandated req	•	ny proposed	d improvements on the
545,544	no nood plant and			195 830	3.00	
				2017 0112		
100200-1			<u> </u>	10-76-07		11.50
1000000						
			- SERVEDA- TO MAKE			
APPRAISER:	2011 -	1	SUPERVISOR	Y or CO-APPR	LAISER (if a	applicable):
Thol	1111		()	11	MA	
Signature:	Well L	MA	Signature:	Murc	IVan	
Name: Leati Menn-Lang	1000	7/	Name: Albert C	O. Menn	X	
	sidential Appraise	_//		Certified Genera		
State Certification #: TX/18 or State Livense #:	34495-R			#: TX-132073	1-G	
	e of Certification of License:	1/31/21	or State License # State: ┬X E	: Expiration Date of Cer	rtification or Lice	ense: 05/31/21
Date of Signature and Report		113 112 1		October 23, 2		110c. <u>U0/3 1/2 1</u>
	October 22, 2020	=-4				
Inspection of Subject:  Date of Inspection (if applicable)	None Interior and Exterior	Exterior-Only	Inspection of Subje	ect: None (if applicable): N/		nd Exterior Exterior-Only
yare or mohermon (in abbilicanie)	· October 22. ZUZU		Date of inspection	(II additicadie): N/	Α	

			FIRREA / USP	AP ADDENDUM		
Borrower	30 34	The same of the same of			File	No. 20-1-9
Property Address	Abandoned	Center Street				
City	Gonzales		County Gonzale	S	State TX	Zip Code 78629
Lender/Client	Marilyn Schr	nidt				18020
Purpose				Security Security in August		NO. SHE SHE SHE STATE OF SUPERIOR
	ket value for n	ersonal purposes.				
Lotabilottificati	NOT TOIGO IOI P	ersonal purposes.				
Scope of Work	15/16/2-150.0-012-101	MATERIAL PROPERTY AND ADMINISTRATION OF THE PARTY AND ADMINIST	PARK SHIP YOUR PROPERTY	ALICO AND DESCRIPTION	AGNESS IN HUMAN MANUAL REPORT	
	hic report one	omeneon the necess		-la A iA la		
Drefessional D	mis report end	Annaises the necess	ary research and anal	isis to prepare it in acc	ordance with the int	ended use, the Standards of
Fiolessional F	ractice of the	Appraisai institute, an	o Uniform Standards (	T Professional Practice	of the Appraisal Fo	undation. In regard to the
subject proper	ty, this involve	is the following steps;	The property was example	nined on October 22, 2	2020. County and ne	eighborhood data was
collected from	examination a	and public records of (	Sonzales County, Texa	s. In estimating the hi	ghest and best use	of the subject property, and
analysis for the	e subject prop	erty, an analysis was	made of data compiled	in the steps noted abo	ove. In developing a	pproaches to value, the
						the market area. After
reviewing and	analyzing the	data defined in this so	cope of the appraisal, a	final estimate of mark	et value was made.	
Intended Use / Ir	ntended User					AND STATES OF STATES
Intended Use:	The intended	l use is for personal pu	urposes with the date of	f this report being curr	ent market value.	
-						
Intended User(s):	Marilyn Schn	nidt is the intended use	er of this appraisal rep	ort.		
				-		
History of Prope	rtv	Large of the Control of the Control		ological statement describe	STATE AND CHOOSE PROPERTY.	
Current listing infor		that the enemies is	aware of at time of exa	nination		
Surrout Round HHOII		usacule appraiser is a	aware of at time of exa	maauun.		
Drian pales - Bl-	n and the total	at these access to		- t- D (D :		
Prior sale: None	within the la	st triree years prior ac	cording to Gonzales C	ounty Deed Records.		
Consessed Time I	Administracy Time	I December 1990 and 1				
Exposure Time /						
Estimated mar	keting time is	over six months base	d on current market co	nditions. The reasonal	ble exposure time fo	r this subject with a market
value of \$2,09	1 would be ov	er six months prior to	the effective date of the	s report.		
Personal (non-re			S. S. Land Control of the Control of			
None included	in this apprais	sal report.		A00000	5170-4	
			10000			
				220-230-3		
				10		
Additional Comm	nents		The Control of the Control		Section 1	
The subject pro	operty is situa	ted within the 100 year	r flood plain and floods	av, this will require sp	ecial permits to build	any proposed
						codes for building within the
flood plain.	100000000000000000000000000000000000000	ver the last				
MARKET MARKET FEETS						
The property is	an abandone	ed street, with the high	est and best use of the	property being sold to	the adjoining land o	wner as it can't be improved
						roperty would be to sell to
the adjoining la			Joan Hood Planty for all	21.1000011 1110 111911001 0	and book doe of the p	roperty woold be to sell to
					108/	
		11		- NO. 1 - 0 - 151 - 1500		
					20 m 2 m 2 m 2 m 2 m 2 m 2 m 2 m 2 m 2 m	
Ondifference O						
Certification Supp						
			ium valuation, a specific valua			
2. My compensati	ion is not conti	ngent upon the reporting	of a predetermined value	or direction in value that	favors the cause of the	e client, the amount of the value
esumate, trie atti	aunment of a stipul	ated result or the occurrence	of a subsequent event.			
						<u> </u>
		01		2		
		//(/	/	/ ( M	A	44
		1/1/	//	IVA /	IN MA	
		X 11	1	/ KM	A-CIIVE	
Appraiser: Le	eati Menn-Lar	" MATAIN	and him	Supervisory Albert C	N. C.	
Appraiser: Lo Signed Date:	October 23,		HI LINEY		D. Menn	
Signed Date: Certification or Licen		7	1//		ber 23, 2020	
	1	41334495-R	21/21/	Certification or License #:	TX-1320731-G	
Certification or Licen			31/21/	Certification or License State		pires: <u>05/31/21</u>
Effective Date of App	naisal: Po	ctober 22, 2020	11-1	Inspection of Subject:	Did Not Exter	ior Only Interior and Exterior

DEFINITION OF MARKET VALUE: The most probable price which a property should bring in a competitive and open market under all conditions requisite to a fair sale, the buyer and seller, each acting prudently, knowledgeably and assuming the price is not affected by undue stimulus. Implicit in this definition is the consummation of a sale as of a specified date and the passing of title from seller to buyer under conditions whereby: (1) buyer and seller are typically motivated; (2) both parties are well informed or well advised, and each acting in what they consider their own best interests; (3) a reasonable time is allowed for exposure in the open market; (4) payment is made in terms of cash in U.S. dollars or in terms of financial arrangements comparable thereto; and (5) the price represents the normal consideration for the property sold unaffected by special or creative financing or sales concessions\* granted by anyone associated with the sale. (Source: FDIC Interagency Appraisal and Evaluation Guidelines, 2010.)

\* Adjustments to the comparables must be made for special or creative financing or sales concessions. No adjustments are necessary for those costs which are normally paid by sellers as a result of tradition or law in a market area; these costs are readily identifiable since the seller pays these costs in virtually all sales transactions. Special or creative financing adjustments can be made to the comparable property by comparisons to financing terms offered by a third party institutional lender that is not already involved in the property or transaction. Any adjustment should not be calculated on a mechanical dollar for dollar cost of the financing or concession but the dollar amount of any adjustment should approximate the market's reaction to the financing or concessions based on the appraiser's judgment.

#### STATEMENT OF LIMITING CONDITIONS AND CERTIFICATION

CONTINGENT AND LIMITING CONDITIONS: The appraiser's certification that appears in the appraisal report is subject to the following conditions:

- 1. The appraiser will not be responsible for matters of a legal nature that affect either the property being appraised or the title to it. The appraiser assumes that the title is good and marketable and, therefore, will not render any opinions about the title. The property is valued on the basis of it being under responsible ownership.
- 2. Any sketch provided in the appraisal report may show approximate dimensions of the improvements and is included only to assist the reader of the report in visualizing the property. The appraiser has made no survey of the property.
- 3. The appraiser will not give testimony or appear in court because he or she made an appraisal of the property in question, unless specific arrangements to do so have been made beforehand, or as otherwise required by law.
- 4. Any distribution of valuation between land and improvements in the report applies only under the existing program of utilization. These separate valuations of the land and improvements must not be used in conjunction with any other appraisal and are invalid if they are so used.
- 5. The appraiser has no knowledge of any hidden or unapparent conditions of the property or adverse environmental conditions (including the presence of hazardous waste, toxic substances, etc.) that would make the property more or less valuable, and has assumed that there are no such conditions and makes no guarantees or warranties, express or implied, regarding the condition of the property. The appraiser will not be responsible for any such conditions that do exist or for any engineering or testing that might be required to discover whether such conditions exist. This appraisal report must not be considered an environmental assessment of the subject property.
- 6. The appraiser obtained the information, estimates, and opinions that were expressed in the appraisal report from sources that he or she considers to be reliable and believes them to be true and correct. The appraiser does not assume responsibility for the accuracy of such items that were furnished by other parties.
- 7. The appraiser will not disclose the contents of the appraisal report except as provided for in the Uniform Standards of Professional Appraisal Practice, and any applicable federal, state or local laws.
- 8. The appraiser has based his or her appraisal report and valuation conclusion for an appraisal that is subject to satisfactory completion, repairs, or alterations on the assumption that completion of the improvements will be performed in a workmanlike manner.
- 9. The appraiser must provide his or her prior written consent before the lender/client specified in the appraisal report can distribute the appraisal report (including conclusions about the property value, the appraiser's identity and professional designations, and references to any professional appraisal organizations or the firm with which the appraiser is associated) to anyone other than the borrower; the mortgagee or its successors and assigns; the mortgage insurer; consultants; professional appraisal organizations; any state or federally approved financial institution; or any department, agency, or instrumentality of the United States or any state or the District of Columbia; except that the lender/client may distribute the property description section of the report only to data collection or reporting service(s) without having to obtain the appraiser's prior written consent. The appraiser's written consent and approval must also be obtained before the appraisal can be conveyed by anyone to the public through advertising, public relations, news, sales, or other media.
- 10. The appraiser is not an employee of the company or individual(s) ordering this report and compensation is not contingent upon the reporting of a predetermined value or direction of value or upon an action or event resulting from the analysis, opinions, conclusions, or the use of this report. This assignment is not based on a required minimum, specific valuation, or the approval of a loan.

#### **CERTIFICATION:** The appraiser certifies and agrees that:

- 1. The statements of fact contained in this report are true and correct.
- 2. The reported analyses, opinions, and conclusions are limited only by the reported assumptions and limiting conditions and are my personal, impartial, and unbiased professional analyses, opinions, and conclusions.
- 3. Unless otherwise indicated, I have no present or prospective interest in the property that is the subject of this report and no personal interest with respect to the parties involved.
- 4. Unless otherwise indicated, I have performed no services, as an appraiser or in any other capacity, regarding the property that is the subject of this report within the three-year period immediately preceding acceptance of this assignment.
- 5. I have no bias with respect to the property that is the subject of this report or the parties involved with this assignment.
- 6. My engagement in this assignment was not contingent upon developing or reporting predetermined results.
- 7. My compensation for completing this assignment is not contingent upon the development or reporting of a predetermined value or direction in value that favors the cause of the client, the amount of the value opinion, the attainment of a stipulated result, or the occurrence of a subsequent event directly related to the intended use of this appraisal.
- 8. My analyses, opinions, and conclusions were developed, and this report has been prepared, in conformity with the Uniform Standards of Professional Appraisal Practice that were in effect at the time this report was prepared.
- 9. Unless otherwise indicated, I have made a personal inspection of the interior and exterior areas of the property that is the subject of this report, and the exteriors of all properties listed as comparables.
- 10. Unless otherwise indicated, no one provided significant real property appraisal assistance to the person(s) signing this certification (if there are exceptions, the name of each individual providing significant real property appraisal assistance is stated elsewhere in this report).

ADDRESS OF PROPERTY ANALYZED: Abandoned Center S	Street, Gonzales, TX 78629
APPRAISER:	SUPERVISORY or CO-APPRAISER (if applicable):
Signature:	Signature:
Name: Leaf Menn-Lang	Name: Albert O. Menn
Title: / State Certified/Residential Appraiser	Title: State Certified General Appraiser
State/Certification #: TX-1334495-R	State Certification #: TX-1320731-G
or State Lycense #:	or State License #:
State: TX Expiration Date of Certification of License: Ø1/31/21	State: TX Expiration Date of Certification or License: 05/31/21
Date Signed: October 23, 2020	Date Signed: October 23, 2020
	☐ Did ☑ Did Not Inspect Property
Page 2	of 2

Borrower

#### MULTI-PURPOSE SUPPLEMENTAL AD. NDUM

20-1-9

Proper City	ty Address	Abandoned Cen Gonzales	ter Street	Count	y Gonzales	Chat	7in Code Topogo
	r/Client	Marilyn Schmidt		Count	y Gonzales	Stat	e TX Zip Code 78629
he cu	rrent apprai	isal standards and	requirements		t Insurance Corporati	on (FDIC), the Office	ser with a convenient way to comply with of the Comptroller of Currency (OCC), the
				emental Addendum ve been marked b			Only those sections orly being appraised.
X	PURPO			TENDED USER(S)			
0	Intended us Intended us	e of the appraisal is to e of the appraisal repo er(s) of the appraisal n derally related transacti	rt: <u>perso</u> eport (by name	arket value as defined herei nal purposes. or type): Marilyn		ended user of this ap	opraisal report.
X	EXTENT	OF APPRAISA	L PROCE	SS			
•	neighborho of the mark When confl	od, and selection of co et grid along with the s	mparable sales ource of confirr provided, the so	nation, if available. The or	area. The original source iginal source is presente	e of the comparables is sh d first. The sources and d	the subject property and nown in the Data Source section lata are considered reliable.  as not included in the report nor
C	The Reprod	uction/Replacement Co	ost is based on:		. Si	upplemented by the apprais	ser's knowledge of the local market.
C	addressed i	n the appraisal report o	or other addenda		property. Functional and lue, the appraiser has re	Vor external depreciation, it lied on personal knowledge	f present, is specifically e of the local market. This
0					e family residences and t	the Income Approach is no	t considered to be applicable.
0	The Estimat	ted Market Rent and Gr nowledge is based on	oss Rent Multip prior and/or cur	lier utilized in the Income A			
0			actual rents, vac	cancies and expenses have	e been reported and anal	yzed. They have been use	d to project future rents,
0	)						
X	knowledge is based on prior and/or current analysis of site sales and/or abstraction of site values from sales of improved properties.  The subject property is located in an area of primarily owner-occupied single family residences and the Income Approach is not considered to be applicable. For this reason, the Income Approach was not used.  The Estimated Market Rent and Gross Rent Multiplier utilized in the Income Approach are based on the appraiser's knowledge of the subject market area. The rental knowledge is based on prior and/or current rental rate surveys of residential properties. The Gross Rent Multiplier is based on prior and/or current analysis of prices and market rates for residential properties.  For income producing properties, actual rents, vacancies and expenses have been reported and analyzed. They have been used to project future rents, vacancies and expenses.  Flood map is attached  Subject property is not located in a FEMA Special Flood Hazard Area.  Subject property is located in a FEMA Special Flood Hazard Area.						
•	Subject pro	perty <u>is located</u> in a FE	MA Special Floo	od Hazard Area.			
	Zone	FEMA Ma	p/Panel#		Map Date	Name of Community	
	AE		C0240D		01/22/2020	Gonzales County,	Texas
0				al Flood Insurance Program	n.		
		inity <u>does participate</u> in I by a <u>regular</u> program.		ood Insurance Program.			
Ö		by an emergency pro					
Ar	nalysis/Comn	nents: <u>The subje</u>	ct property	is situated within the	e 100 year flood pla	ain, a copy of the ma	ap is found within the report.
						X 20 00 00 00	State and a state of
X	CURRE	NT SALES CON	TRACT				
0 0	The contrac		ctions were not	ct. <u>available for review</u> . The u <u>ewed</u> . The following sumr		ract is explained later in the	e addenda section.
	Contract Da	ate Amendm	ent Date	Contract Price	Seiler		Owner of Record
	13						
00				not included in the sale. included. It consisted of	. Estimate	ed contributory value is \$	
0000	Personal pro The contract	pperty <u>was not include</u> operty <u>was included</u> in t indicated <u>no financin</u> t indicated <u>the followi</u> n	the final value e concessions	stimate. or other incentives.		. , , , , , , , , , , , , , , , , , , ,	
○ Ar		l value conclusion is in	compliance wit	s were checked for similar th the Market Value defined	i herein.	priate adjustments were m	ade, if applicable, so
00.7							

Over 6 months is consi	Include an ex	xplanation of current market	t conditions and trends.		•		
- Over o morning is consi	dered a reasonab	le exposure time for the subi	ect property at a value range o	f\$ 2.091		to \$	
		SCHOOL SECTION	ubject property with a n				
		posaro uno la uno se	opost property war a n	idinot value of t	12,001 HOU	d be over o morains.	
				53000-30			
Over 6 Months is estim	ated to be the ma	arketing time for the subject p	ronerty				
The state of the s			ubject property with a r	narket value of	\$2.091 wai	ıld he over 6 months	
	recorrection in	antoting time for time o	abject property with a r	nanct value of	92,001 WOO	ild be over o moridic	
Marketing Factors: Estima	-1		. M			23328	
time for this subject with			nths based on curent m				
mile for mile subject with	a market vait	ie oi \$2,091 would be	over six months to the	ellective date of	oi triis repor		
SUBJECT PROPERTY	OFFERING	INFORMATION					
According to MLS searches						the subject property:	
has not been offered for sale in the	e past: 🔀	30 days 🔲 1 year 📃	3 years.				
is currently offered for sale for \$							
was offered for sale within the pa	st: 30 d	avs 1 vear 3 v	ears for \$				
Offering information was consider		$\cdot$ – $\cdot$ – $\cdot$		· ·			
Offering information was not cons							
				availatu aud takau tu akti			
Offering information was not avail	agje. The reason	is for unavailability and the st	eps taken by the appraiser are	explained later in this	s accencum.		
Analysis/Comments: The appr	aiser did not	note any listings found	d on the internet, local	MLS or realtors	in the area	•	
SALE/TRANSFER HIST	ORY & AN	ALYSIS OF SUBJEC	CT PROPERTY				
According to the following data sourc	e(s): <u>Gonz</u>	zales County Deed Re	ecords				
						, the subject property	
Has not transferred in the interpret	he past one year.	in the past thr	ee years.	past five years.			
○ <u>Has_transferred</u> in t	he past one year.	in the past thr	ee years. $\ \square$ in the	past five years.			
O All prior sales or transfers occ	urning in the p	ast 3 years prior to	the Effective Date of Apprai	sal are listed below	1.		
Date of Sale/Transfer   Price of Sale			Buyer	Data Source(s)		tive Date of Data Sources	
111001001	A transfer		Daye.	Data Godi GC(a)	Liteo	ute Date of Data Courses	
	<del></del>						
						• • •	
						······	
Subject Sale/Transfer History Analysi	s/Comments:						
	•						
			<del></del>				
				<del></del>			
SALE/TRANSFER HIST							
According to the following data sourc	e(s): <u>Gonz</u>	zales County Deed Re	ecords				
	ig in the past	1 year prior to the	most recent date of sale	or transfer are listed	d below.		
all prior sales or transfers occurri		COMPARABLE # 1	COMPARABLE # 2		C	OMPARABLE # 3	
all prior sales or transfers occurri PRIOR SALE/TRANSFER #			<del></del>		·		
	None with	in year prior	<del></del>		None within	one within year prior	
PRIOR SALE/TRANSFER #	None with	in year prior	None within year pr	ior	None within None	year prior	
PRIOR SALE/TRANSFER # Date of Sale or Transfer		nin year prior	None within year pr	ior I		year prior	
PRIOR SALE/TRANSFER # Date of Sale or Transfer Price of Sale or Transfer	None	nin year prior	None within year pr	ior I	Vone	year prior	
PRIOR SALE/TRANSFER # Date of Sale or Transfer Price of Sale or Transfer Seller Buyer	None None		None within year pr None None	ior I	None None		
PRIOR SALE/TRANSFER # Date of Sale or Transfer Price of Sale or Transfer Seller	None None None	cords	None within year pr None None None	ior	None None None	ds	
PRIOR SALE/TRANSFER # Date of Sale or Transfer Price of Sale or Transfer Seller Buyer Data Source(s)	None None None Deed Rec October 2	cords	None within year pr None None None Deed Records	ior	None None None Deed Recor October 22,	ds	
PRIOR SALE/TRANSFER # Date of Sale or Transfer Price of Sale or Transfer Seller Buyer Data Source(s) Effective Date of Data Source(s)	None None None Deed Rec October 2	cords 2, 2020	None within year pr None None None Deed Records October 22, 2020	ior	None None None Deed Recor October 22,	ds 2020	
PRIOR SALE/TRANSFER # Date of Sale or Transfer Price of Sale or Transfer Seller Buyer Data Source(s) Effective Date of Data Source(s) PRIOR SALE/TRANSFER #	None None None Deed Rec October 2	cords 2, 2020	None within year pr None None None Deed Records October 22, 2020	ior	None None None Deed Recor October 22,	ds 2020	
PRIOR SALE/TRANSFER # Date of Sale or Transfer Price of Sale or Transfer Seller Buyer Data Source(s) Effective Date of Data Source(s) PRIOR SALE/TRANSFER # Date of Sale or Transfer	None None None Deed Rec October 2	cords 2, 2020	None within year pr None None None Deed Records October 22, 2020	ior	None None None Deed Recor October 22,	ds 2020	
PRIOR SALE/TRANSFER # Date of Sale or Transfer Price of Sale or Transfer Seller Buyer Data Source(s) Effective Date of Data Source(s) PRIOR SALE/TRANSFER # Date of Sale or Transfer Price of Sale or Transfer Seller Buyer	None None None Deed Rec October 2	cords 2, 2020	None within year pr None None None Deed Records October 22, 2020	ior	None None None Deed Recor October 22,	ds 2020	
Date of Sale or Transfer Price of Sale or Transfer Seller Buyer Data Source(s) Effective Date of Data Source(s) PRIOR SALE/TRANSFER # Date of Sale or Transfer Price of Sale or Transfer Seller Buyer Data Source(s)	None None None Deed Rec October 2	cords 2, 2020	None within year pr None None None Deed Records October 22, 2020	ior I	None None None Deed Recor October 22,	ds 2020	
PRIOR SALE/TRANSFER # Date of Sale or Transfer Price of Sale or Transfer Seller Buyer Data Source(s) Effective Date of Data Source(s) PRIOR SALE/TRANSFER # Date of Sale or Transfer Price of Sale or Transfer Seller Buyer	None None None Deed Rec October 2	cords 2, 2020	None within year pr None None None Deed Records October 22, 2020	ior I	None None None Deed Recor October 22,	ds 2020	
PRIOR SALE/TRANSFER # Date of Sale or Transfer Price of Sale or Transfer Seller Buyer Data Source(s) Effective Date of Data Source(s) PRIOR SALE/TRANSFER # Date of Sale or Transfer Price of Sale or Transfer Seller Buyer Data Source(s)	None None None Deed Rec October 2	cords 2, 2020 COMPARABLE #	None within year pr None None None Deed Records October 22, 2020	ior	None None None Deed Recor October 22,	ds 2020 OMPARABLE #	
PRIOR SALE/TRANSFER # Date of Sale or Transfer Price of Sale or Transfer Seller Buyer Data Source(s) Effective Date of Data Source(s) PRIOR SALE/TRANSFER # Date of Sale or Transfer Price of Sale or Transfer Seller Buyer Data Source(s) Effective Date of Data Source(s)	None None None Deed Rec October 2	cords 12, 2020 COMPARABLE #	None within year pr None None None Deed Records October 22, 2020 COMPARAB	ior	None None None Deed Recor October 22,	ds 2020 OMPARABLE #	
PRIOR SALE/TRANSFER # Date of Sale or Transfer Price of Sale or Transfer Seller Buyer Data Source(s) Effective Date of Data Source(s) PRIOR SALE/TRANSFER # Date of Sale or Transfer Price of Sale or Transfer Seller Buyer Data Source(s) Effective Date of Data Source(s) Comparables Sale/Transfer History A	None None None Deed Rec October 2	cords 12, 2020 COMPARABLE #	None within year pr None None None Deed Records October 22, 2020 COMPARAB	ior	None None None Deed Recor October 22,	ds 2020 OMPARABLE #	
PRIOR SALE/TRANSFER # Date of Sale or Transfer Price of Sale or Transfer Seller Buyer Data Source(s) Effective Date of Data Source(s) PRIOR SALE/TRANSFER # Date of Sale or Transfer Price of Sale or Transfer Seller Buyer Data Source(s) Effective Date of Data Source(s) Comparables Sale/Transfer History A	None None None Deed Rec October 2	cords 12, 2020 COMPARABLE #	None within year pr None None None Deed Records October 22, 2020 COMPARAB	ior	None None None Deed Recor October 22,	ds 2020 OMPARABLE #	
PRIOR SALE/TRANSFER # Date of Sale or Transfer Price of Sale or Transfer Seller Buyer Data Source(s) Effective Date of Data Source(s) PRIOR SALE/TRANSFER # Date of Sale or Transfer Price of Sale or Transfer Seller Buyer Data Source(s) Effective Date of Data Source(s) Comparables Sale/Transfer History A	None None None Deed Rec October 2	cords 12, 2020 COMPARABLE #	None within year pr None None None Deed Records October 22, 2020 COMPARAB	ior	None None None Deed Recor October 22,	ds 2020 OMPARABLE #	

_	
×	
	The Appraiser certifies and agrees that:  (1) The analyses, opinions and conclusions were developed, and this report was prepared, in conformity with the Uniform Standards of Professional Appraisal Practice ("USPAP").
	(2) Their compensation is not contingent upon the reporting of predetermined value or direction in value that favors the cause of the client, the amount of the value estimate, the attainment of a stipulated result, or the occurrence of a subsequent event.
	(3) This appraisal assignment was not based on a requested minimum valuation, a specific valuation, or the approval of a loan.
X	
	The appraiser's opinion of value is based on the assumption that the property is not negatively affected by the existence of hazardous substances or detrimental environmental conditions unless otherwise stated in this report. The appraiser is not an expert in the identification of hazardous substances or detrimental environmental conditions. The appraiser's routine inspection of and inquiries about the subject property did not develop any information that indicated any apparent significant hazardous substances or detrimental environmental conditions which would affect the property negatively unless otherwise stated in this report. It is possible that tests and inspections made by a qualified hazardous substance and environmental expert would reveal the existence of hazardous substances or detrimental environmental conditions on or around the property that would negatively affect its value.
X	HIGHEST & BEST USE ANALYSIS
	Analysis/Comments: The highest and best use of the subject property is to sell it to the adjoining land owner as it isn't big enough to improved and it situated within the 100 year flood plain which limits what can be constructed on the property due to FEMA guidelines for building within the flood plain.
	As Vacant: The highest and best use of the subject property is to sell it to the adjoining land owner as it isn't big enough to improved and it situated within the 100 year flood plain which limits what can be constructed on the property due to FEMA guidelines for building within the flood plain.
	As Improved: The highest and best use of the subject property is to sell it to the adjoining land owner as it isn't big enough to improved and it situated within the 100 year flood plain which limits what can be constructed on the property due to FEMA guidelines for building within the flood plain.
X	EFFECTIVE DATE OF APPRAISAL (if not current, see comments).
	This appraisal report reflects the following value:
X	ADDITIONAL COMMENTS
	The highest and best use of the subject property is to sell it to the adjoining land owner as it isn't big enough to improved and it situated within the 100 year flood plain which limits what can be constructed on the property due to FEMA guidelines for building within the flood plain.
_	APPRAISER'S SIGNATURE & LICENSE/CERTIFICATION
	Appraiser's Signature  Appraiser's Name  Leati Nenn-Land  State   TX   License   Licen
X	CO-SIGNING APPRAISER'S CERTIFICATION
	<ul> <li>The co-signing appraiser has personally inspected the subject property, both inside and out, and has made an exterior inspection of all comparable sales listed in the report. The report was prepared by the appraiser under direct supervision of the co-signing appraiser. The co-signing appraiser accepts responsibility for the contents of the report including the value conclusions and the limiting conditions, and confirms that the certifications apply fully to the co-signing appraiser.</li> <li>The co-signing appraiser has not personally inspected the interior of the subject property and:</li> </ul>
	<ul> <li>has not inspected the exterior of the subject property and all comparable sales listed in the report.</li> <li>has inspected the exterior of the subject property and all comparable sales listed in the report.</li> <li>The report was prepared by the appraiser under direct supervision of the co-signing appraiser. The co-signing appraiser accepts responsibility for the contents of the report, including the value conclusions and the limiting conditions, and confirms that the certifications apply fully to the co-signing appraiser with the exception of the certification regarding physical inspections. The above describes the level of inspection performed by the co-signing appraiser.</li> </ul>
	The co-signing appraiser's level of inspection, involvement in the appraisal process and certification are covered elsewhere in the addenda section of this appraisal.
X	CO-SIGNING APPRAISER'S SIGNATURE & LICENSE/CERTIFICATION
(	Co-Signing Appraiser's Signature  Co-Signing Appraiser's Name Albert O. Menn Phone # 830-379-8651  State TX License or Certification # TX1320731-G Exp. 05/31/21 Tax ID #  Co-Signing Appraiser is certified under the following CE program(s):

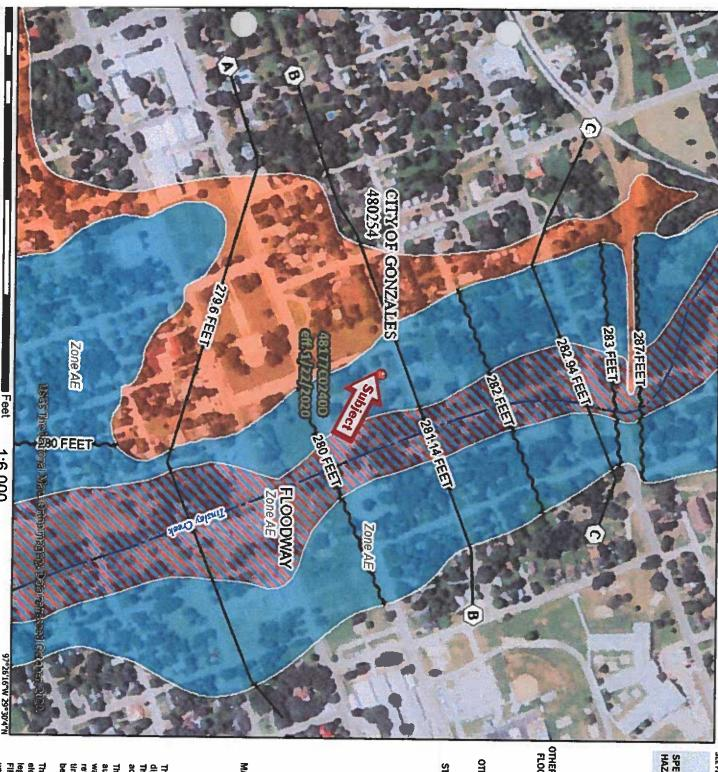
**Location Map** 

Borrower				 				
Property Address	Abandoned Center Street		<u> </u>					
City	Gonzales	County	Gonzales	 State	TX	Zip Code	78629	
Lender/Client	Marilyn Schmidt							



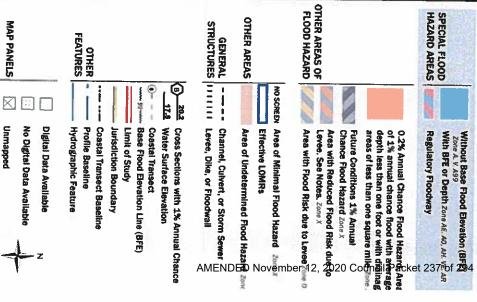
# National Flood Hazard Layer FIRMette





# Legend

SEE FIS REPORT FOR DETAILED LEGEND AND INDEX MAP FOR FIRM PANEL LAYOUT



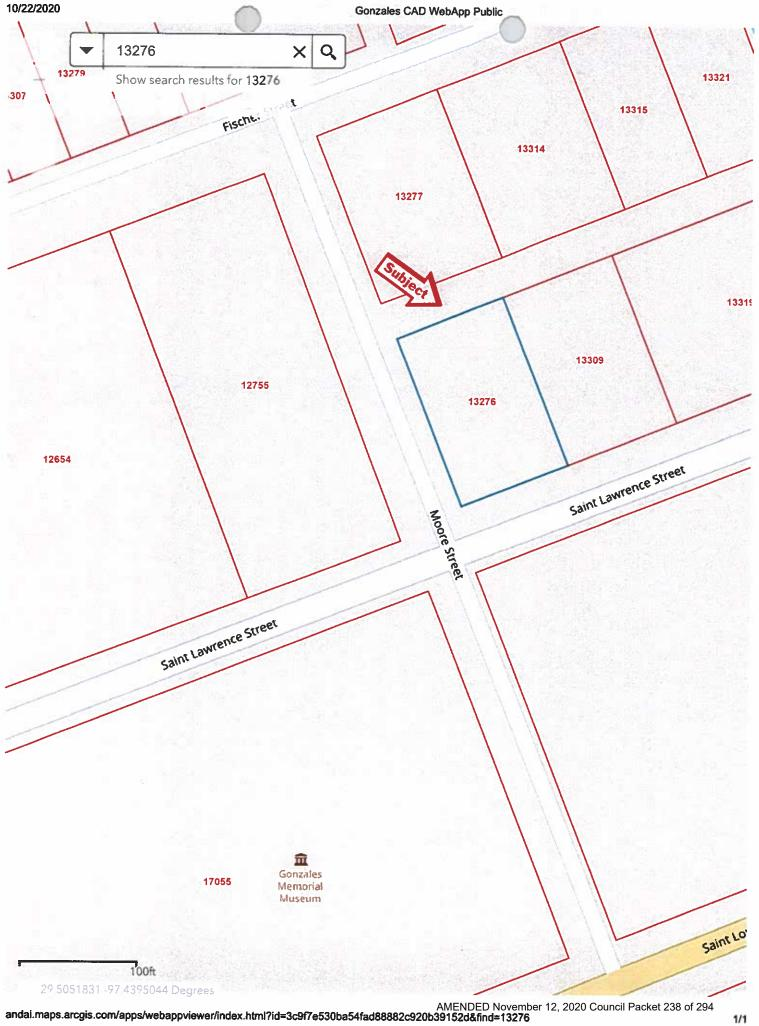
The pin displayed on the map is an approximate point selected by the user and does not represe. an authoritative property location.

This map compiles with FEMA's standards for the use of digital flood maps if it is not void as described below. The basemap shown compiles with FEMA's basemap accuracy standards

time. The NFHL and effective information may change or authoritative NFHL web services provided by FEMA. This map become superseded by new data over time. reflect changes or amendments subsequent to this date and was exported on 10/22/2020 at 11:19 AM and does not The flood hazard information is derived directly from the

FIRM panel number, and FIRM effective date. Map images for This map image is void if the one or more of the following map elements do not appear, basemap imagery, flood zone labels, egend, scale bar, map creation date, community identifiers,

1.8 000



#### \$20-254CenterStreetWescPortion

Being all that certain tract of 0.064 of an acre of land, more or less, lying and being situated in Gonzales County, Texas, being part of Center Street, lying within Block No. 1, King's Eighth Addition, an addition to the town of Gonzales, recorded in Volume 87, Page 247, of the Gonzales County Deed Records, intended to be described by metes and bounds as follows:

BEGINNING at a 5/8 inch iron rod set (all iron rods set with red plastic cap marked Gonzales First Shot Surv) at the west corner of said Center Street, the same being the south corner of a 0.030 acre tract of land surveyed but not yet of record, being the portion of a tract of land described in General Warranty Deed dated December 18, 2016, executed by Rose Springs to Marilyn Schmidt, recorded in Volume 1255, Page 111, of the Official Records of Gonzales County, lying on the north side of said Center Street, and at the southwest corner of Lot No. 6 in said King's Eighth, the same being in the west line of said Block No. 1, and the east line of Moore Street, for the west corner of this tract or parcel of land hereby intended to be described;

THENCE North 70° 00′ 00″ East along the northwest line of said Center Street and the southeast line of said 0.030 acre tract, and said Lot No. 6 at 71.83 feet, crossing the southeast corner of said Lot No. 6, and the southwest corner of Lot No. 7, in said King's Eighth, and continuing along the southeast line of said Lot No. 7, in all a distance of 100.00 feet to a 5/8 inch iron rod set at the east corner of said 0.030 acre tract, and at the southwest corner of a the residue of a tract of land described in instrument dated May 1, 1928, executed by Esther Konecny and L. A. Konecny to Boyce Penrod, recorded in Volume 139, Page 403, of the Gonzales County Deed Records, for the northeast corner of this tract or parcel of land hereby intended to be described;

THENCE entering said Center Street, South 20° 00′ 00″ East 27.77 feet to a 5/8 inch iron rod set in the south line of said Center Street, the same being the northeast corner of a 0.351 acre tract of land surveyed by not yet of record, and in the northwest line of Lot No. 2, in said King's Eighth, for the southeast corner of this tract or parcel of land hereby intended to be described;

THENCE South 70° 00′ 00″ West along the southeast line of said Center Street and the northwest line of said 0.351 acre tract, and said Lot No. 2, at 28.17 feet crossing the west corner of said Lot No. 2, and the north corner of Lot No. 1, in said King's Eighth, and continuing along the northwest line of said Lot No. 1, in all a distance of 100.00 feet to a railroad spike set at the southwest corner of said Center Street and the northwest corner of said 0.351 acre tract, and said Lot No. 1, and in the northeast line of said Moore Street, for the southwest corner of this tract or parcel of land hereby intended to be described;

**THENCE** North 20° 00′ 00″ West 27.77 feet along the southwest line of said Center Street and the northeast line of said Moore Street, to the PLACE OF BEGINNING, as is shown on Gonzales First Shot Surveying Plat No. S20-254, dated September 22, 2020.

These Field Notes were prepared from a survey done on the ground and are true and correct to the best of my knowledge.

SETH M. FULLILOVE

REGISTERED PROFESSIONAL

LAND SURVEYOR NO. 6397

Martin San Miguel, Jr. and Rita San \_\_\_\_\_\_uel, recorded in Volume 820, Page 258, c\_\_\_\_\_e Official Records of Gonzales County, and continuing along the northwest line of said San Miguel tract, at 215.49 feet, crossing the west corner of said Lot No. 3 and the north corner of said Lot No. 2 in said King's Eighth, and continuing along the northwest line of said Lot No. 2, at 259.19 feet, crossing a 5/8 inch iron rod set at the west corner of said San Miguel tract, and at the north corner of a 0.351 acre tract of land surveyed but not yet of record, being a portion of said Schmidt tract, and continuing along the northwest line of said 0.351 acre tract, at 332.02 feet, crossing the west corner of said Lot No. 2 and the north corner of Lot No. 1, in said King's Eighth, and continuing along the northwest line of said Lot No. 1, in all a distance of 359.19 feet to a railroad spike set at the southwest corner of said Center Street, and at the west corner of said 0.351 acre tract, and said Lot No. 1, and in the northeast line of said Moore Street, for the southwest corner of this tract or parcel of land hereby intended to be described;

THENCE North 20° 00′ 00″ West 27.77 feet along the southwest line of said Center Street and the northeast line of said Moore Street, to the PLACE OF BEGINNING, as is shown on Gonzales First Shot Surveying Plat No. S20-254, dated September 22, 2020.

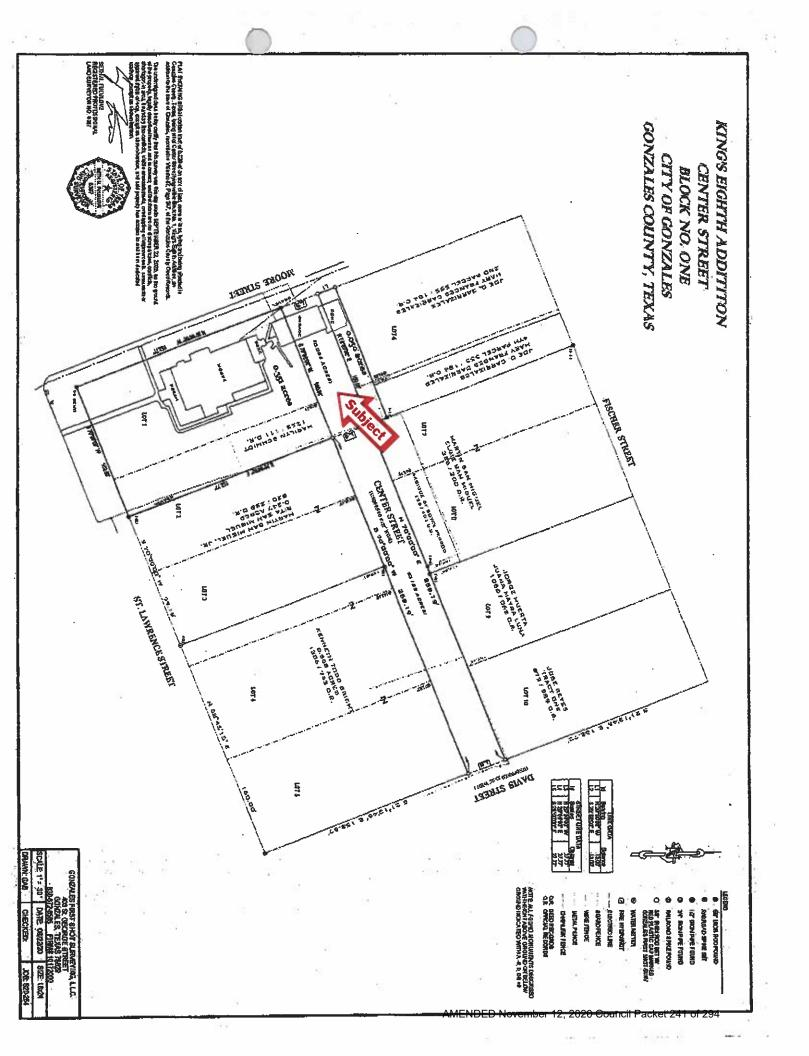
These Field Notes were prepared from a survey done on the ground and are true and correct to the best of my

knowledge.

SETH M. FULLILOVE

REGISTERED PROFESSIONAL

LAND SURVEYOR NO. 6397



Supplemental Addendum

File No. 20-1-9

		ppromotives statement	110 110 20 1 0
Borrower			
Property Address	Abandoned Center Street		
City	Gonzales	County Gonzales	State TX Zip Code 78629
Lender/Client	Marilyn Schmidt		

#### Comparable Sales

#### √Sale No. 1

Grantor: Gerald Garcia, Sr.

Grantee: Juan Martinez, et. ux.
Address: 100 Block of Peach Street, Gonzales, Texas

Sale Price: \$21,000

Legal Description: Part of Lots 25,26, King's 4th Addition, Gonzales County, Texas Page:696 Volume: 1352 D/R Gonzales County

Financing:Cash Date: 9/16/20

#### Sale No. 2

Grantor: Elizabeth Christian Grantee: Manuel Pena

Address: Corner of College and Oakland Street, Gonzales, Texas

Sale Price: \$30,000

Legal Description:0.257 acre, Northwood Village, Gonzales County, Texas Volume: 1316 Page:740 D/R Gonzales County

Financing: Cash Date: 7/16/19

#### √Sale No. 3

Grantor: Guadalupe Valley Properties, LLC

Grantee: Josue Almaguer, et. vir. Address: 930 Ainsworth, Gonzales, Texas

Sale Price: \$6,500

Legal Description:Part of Lots 3 and 4, Range 1 West, Gonzales County, Texas Page:848 Volume: 1309 D/R Gonzales County

Financing: Cash Date: 5-2-19



				The second secon				
Borrower								<u></u>
Property Address	Abandoned Center Street							
City	Gonzales	County	Gonzales	State	TX	Zip Code	78629	
1 ender/Client	Marilyn Schmidt							



#### PRIVACY NOTICE

Pursuant to the Gramm-Leach-Bliley Act of 1999, effective July 1, 2001, Appraisers, along with all providers of personal financial services are now required by federal law to inform their clients of the policies of the firm with regard to the privacy of client nonpublic personal information. As professionals, we understand that your privacy is very important to you and are pleased to provide you with this information.

#### Types of Nonpublic Personal Information We Collect

In the course of performing appraisals, we may collect what is known as "nonpublic personal information" about you. This information is used to facilitate the services that we provide to you and may include the information provided to us by you directly or received by us from others with your authorization.

#### Parties to Whom We Disclose Information

We do not disclose any nonpublic personal information obtained in the course of our engagement with our clients to nonaffiliated third parties, except as necessary or as required by law. By way of example, a necessary disclosure would be to our employees, and in certain situations, to unrelated third party consultants who need to know that information to assist us in providing appraisal services to you. All of our employees and any third party consultants we employ are informed that any information they see as part of an appraisal assignment is to be maintained in strict confidence within the firm. A disclosure required by law would be a disclosure by us that is ordered by a court of competent jurisdiction with regard to a legal action to which you are a party.

#### **Confidentiality and Security**

We will retain records relating to professional services that we have provided to you for a reasonable time so that we are better able to assist you with your needs. In order to protect your nonpublic personal information from unauthorized access by third parties, we maintain physical, electronic and procedural safeguards that comply with our professional standards to insure the security and integrity of your information. Please feel free to call us any time if you have any questions about the confidentiality of the information that you provide to us.

Form PRV LG - "TOTAL" appraisal software by a la mode, inc. - 1-800-ALAMODE

#### QUALIFICATIONS OF LEATI MENN- LANG

#### **EDUCATION**

Texas A&M University, B.S. Interdisciplinary Studies

May 1999

#### PROFESSIONAL EXPERIENCE

First United Bank Various Assignments

First National Bank of Beeville, Seguin & Beeville Various Assignments

Sage Capital Bank, Gonzales Various Assignments

Homeowners during 1998 Flood Various Assignments

City of Seguin Various Assignments

Guadalupe County, Texas Various Assignments

Gonzales County, Texas Various Assignments

First Victoria National Bank, Vicoria, Texas Various Assignments

In addition, have had appraisal assignment from various mortgage companies, legal and accounting firms throughout the state.

State Certified General Real Estate Appraiser (TX- 1334495-R)

#### **ORGANIZATIONS**

Past Member of the Rotary Club of Seguin, Texas Past Member if the Tejas Literary Club

You may wish to laminate the pocket identification card to preserve it.

The person named on the reverse is licensed by the Texas Appraiser Licensing and Certification Board.

Inquiry as to the status of this license may be made to:

Texas Appraiser Licensing and Certification Board P.O. Box 12188 Austin, Tx 78711-2188 www.talcb.texas.gov (512) 936-3001 Fax:(512) 936-3899

LEATI MARIE LANG PO BOX 467 SEGUIN, TX 78156

> Texas Appraiser Licensing and Certification Board P.O. Box 12188 Austin, Texas 78711-2188 Certified Residential Real Estate Appraiser

Number#: TX 1334495 R

Issued: 01/28/2019

Expires: 01/31/2021

Appraiser: LEATI MARIE LANG

Having provided satisfactory evidence of the qualifications required to the Texas Appraiser Licensing and Certification Act, Texas Occupations Code, Chapter 1103, is authorized to use this title, Certified Residential Real Estate Appraiser.

ouglas E. Oldmixon

Texas Appraiser Licensing and Certification Board
P.O. Box 12188 Austin, Texas 78711-2188
Certified Residential Real Estate Appraiser

Number:

TX 1334495 R

Issued:

01/28/2019

Expires:

01/31/2021

Appraiser:

**LEATI MARIE LANG** 

Having provided satisfactory evidence of the qualifications required by the Texas Appraiser Licensing and Certification Act, Texas Occupations Code, Chapter 1103, is authorized to use this title, Certified Residential Real Estate Appraiser.

Douglas E. Oldmixon Commissioner

#### QUALIFICATIONS OF ALBERT O. MENN

#### **EDUCATION**

Texas A&M University, B.S. Ag. Economics

January 1968

American Institute of Real Estate Appraisers Courses

IA-I	Real Estate Appraisal Principles
1/-2	Basic Valuation Procedures
1B-1,2,3	Capitalization Theory & Tech.
2-1	Case Studies in Real Estate Valuation
2-2	Valuation Analysis and Report Writing
2-3	Standard of Professional Procedures
4	Litigation Valuation
8	 Single Family Residential Appraisal
410	Standards of Professional Practice
420	USPAP (Part A & B)

International Right of Way Association
The Appraisal of Partial Interest

American Society of Farm Managers and Rural Appraiser Eminent Domain Seminar

#### PROFESSIONAL EXPERIENCE

First United Bank	Various Assignments
First Commercial Bank, Seguin	Various Assignments
Sage Capital Bank, Gonzales, Luling, Lockhart	Various Assignments
Broadway National Bank, Seguin, San Antonio	Various Assignments
Heritage Bank	Various Assignments
Prosperity Bank	Various Assignments
Schertz Bank & Trust	Various Assignments
Texas Department of Transportation	Appraisal Assignments
Cities of Seguin, Cibolo, Schertz, Marion, San Marcos,	
Lockhart, Gonzales, and Converse, Texas	Appraisal Assignments
Guadalupe Valley Electric Co-op	Appraisal Assignments
Counties of Guadalupe, Comal, Gonzales,	
Caldwell & Karnes Countics	Appraisal Assignments
Guadalupe Blanco River Authority, Seguin	Various Assignments
Lower Colorado River Authority, Austin	Appraisal Assignments
City Public Services, San Antonio	Appraisal Assignments
Canyon Regional Water Supply Corp.	Appraisal Assignments

In addition, I have had appraisal assignment from various mortgage companies, legal and accounting firms throughout the state.

State Certified General Real Estate Appraiser (NO. TX-1320731-G)
Texas Real Estate Commission (Real Estate Broker, No. 142803)
State Registered Senior Property Tax Consultant (No. 00002007)
ORGANIZATIONS

Appraisal Institute —Practicing Affiliate International Right of Way Association National Association of Realtors Texas Association of Realtors ALBERT OSCAR MENN PO BOX 467 SEGUIN, TX 78156



# **Certified General Real Estate Appraiser**

Appraiser: Albert Oscar Menn

License #: TX 1320731 G

License Expires: 05/31/2021

Having provided satisfactory evidence of the qualifications required by the Texas Appraiser Licensing and Certification Act, Occupations Code, Chapter 1103, authorization is granted to use this title: Certified General Real Estate Appraiser

For additional information or to file a complaint please contact TALCB at www.talcb.texas.gov.

Douglas E. Oldmixon Commissioner

## COUNCIL AGENDA ITEM BRIEFING DATA



Date: November 12, 2020

#### **AGENDA ITEM**

Discuss, Consider & Possible Action Approving **Resolution #2020-126** authorizing an expenditure of funds for the Gonzales Economic Development Corporation in an amount not to exceed \$75,000.00 for extensive cleaning and improvements to the Lynn Theatre.

#### **TYPE AGENDA ITEM:**

Resolution

#### **BACKGROUND:**

Recently, the GEDC took control of the Lynn Theatre due to non-payment from the tenants. After viewing the property is was determined that the theatre is in need of roof repairs and improvements. The work will be performed by All About Roofing.

#### **POLICY CONSIDERATIONS:**

City Council approval is required for the expenditure of Type B Corporation funds.

#### **FISCAL IMPACT:**

The GEDC has available funds within other line items of the current budget. Therefore, there would be no significant impact to our current budget or fund reserves.

#### **ATTACHMENTS:**

Estimate is attached, which has expired. Staff has requested an updated bid good through the end of the 2020 that will be forwarded under separate cover.

#### **STAFF RECOMMENDATION:**

The GEDC approved the expenditure of funds at the October 26, 2020. We respectfully request approval from city council for roof repairs and improvements to the Lynn Theatre in an amount not to exceed \$45,000.00.

#### **RESOLUTION NO. 2020-126**

A RESOLUTION OF THE CITY COUNCIL OF THE CITY OF GONZALES, TEXAS AUTHORIZING AN EXPENDITURE OF FUNDS FOR THE GONZALES ECONOMIC DEVELOPMENT CORPORATION IN AN AMOUNT NOT TO EXCEED \$75,000.00 FOR EXTENSIVE CLEANING AND IMPROVEMENTS TO THE LYNN THEATRE; AND ESTABLISHING AN EFFECTIVE DATE.

WHEREAS, the Gonzales Economic Development Corporation is a Type B economic development corporation, created pursuant to Chapter 505 of the Texas Local Government Code, as amended (hereinafter referred to as the "GEDC"); and

**WHEREAS**, an annual operating budget for the fiscal year October 1, 2020 through September 30, 2021, was approved and adopted by the City Council on September 10, 2020; and,

**WHEREAS,** the GEDC conducted a regular meeting on October 26, 2020, to authorize the expenditure an amount not to exceed \$45,000.00 for roof repairs and improvements to the Lynn Theatre; and,

**WHEREAS**, the GEDC desires to execute a contract with All About Roofing for said repairs and improvements; and,

**WHEREAS**, the City Council finds that authorizing the expenditure is in the best interest of the City and its citizens and will further promote the public health, safety, and general welfare of the City.

## NOW, THEREFORE, BE IT ORDAINED BY THE CITY COUNCIL OF THE CITY OF GONZALES, TEXAS:

- Section 1. The recitals contained in the preamble hereof are hereby found to be true, and such recitals are hereby made a part of this Resolution for all purposes and are adopted as a part of the judgment and findings of the City Council.
- Section 2. The City Council of the City of Gonzales hereby authorizes the expenditure in an amount not to exceed \$45,000.00 for roof repairs and improvements to the Lynn Theatre.
- Section 3. All resolutions or parts thereof, which are in conflict or inconsistent with any provision of this Resolution are hereby repealed to the extent of such conflict, and the provisions of this Resolution shall be and remain controlling as to the matters resolved herein.
- Section 4. This Resolution shall be construed and enforced in accordance with the laws of the State of Texas and the United States of America.
- Section 5. If any provision of this Resolution or the application thereof to any person or circumstance shall be held to be invalid, the remainder of this Resolution and the application of such provision to other persons and circumstances shall nevertheless be valid, and the City

Council hereby declares that this Resolution would have been enacted without such invalid provision.

Section 6. It is officially found, determined, and declared that the meeting at which this Resolution is adopted was open to the public and public notice of the time, place, and subject matter of the public business to be considered at such meeting, including this Resolution, was given, all as required by Chapter 551, Texas Government Code, as amended.

Section 7. This Resolution shall be in force and effect from and after its final passage, and it is so resolved.

PASSED AND APPROVED this 12 day of November 2020.

Kristi Gilbert, City Secretary

	Mayor, Connie L. Kacir	
ATTEST:		

CAUSIAM

All About Roofing	23991 Trumbo rd	San Antonio, TX 78264	
Andy Rodriquez, President Gonzal Lynn Theater Gonzales, TX	es Economic Development Corporati	on	

Job# 87

#### Roof

#### Specification:

- 1. Remove existing roof marital.
- 2. Clean and inspect roof for new roof material.
- 3. Supply and install new roofing underlayment.
- 4. Supply and install new 60 mill single ply TPO
- 5. Clean up and haul all roofing debris from the job site
- All undetected defects will be immediately brought to the attention of the owner.
- 7. Carefully sweep all applicable yard with magnets.
- 8. Workmanship warranty 2 years normal slope shingle areas.

Install Elastomeric sealer on walls, add new receiver at base sealing tpo to wall Add in ½ recovery board to deck. This will separate any tar from old roof to come in contact with the tpo.

**Total \$34,500** 

#### Lay over

Same as above but with out the tear off. Blisters or air pockets on roof to be cut and laid as flat as possible,

#### Total \$30,500

Disclaimer: All and any heavy equipment need to finish work will be add to this bid at coast

Deposit with acceptance: 40%	
Balance due upon completion: 60%	
Signature:	Date:
Accepted:	Date:

All material is guaranteed to be as specified. All work to be completed in a workmanlike manner according to standard practices. Any alteration or deviation from above specifications involving extra costs will be executed only upon written orders, and will become an extra charge. Owner to carry fire, tornado, water, wind, and other necessary insurance: We reserve the right to remove all material used on this job if not paid for in time specified above 30 days. Bid good for 30 days 10/10/2020

GUTTERS/ DOWN SPOUTS

#### COUNCIL AGENDA ITEM BRIEFING DATA



#### **AGENDA ITEM**

Discuss, Consider & Possible Action Approving **Resolution** #2020-127 Authorizing an Appointment to the Gonzales Housing Authority.

**DATE: NOVEMBER 12, 2020** 

#### **TYPE AGENDA ITEM:**

Resolution

#### **BACKGROUND:**

In 1950 the City Council identified that there were unsanitary, unsafe inhabited dwelling accommodations and that there was a shortage of safe and sanitary dwelling accommodations for families of low income. It was at that time Council established a Housing Authority for the City of Gonzales.

Local Government Code 392 outlines the guidelines that the municipal Housing Authority must abide by. The Housing Authority is considered to exist in its own right, a public body that is separate from the municipality. The Housing Authority governs its own affairs without interference or funding from the municipality. Furthermore, municipalities do not have any authority to oversee the actions of the board of commissioners or the operations of a housing authority, except as reflected in LGC §392.031 which states the presiding officer of the governing body shall appoint the commissioners. In addition, LGC §392.034 states that after the original creation and appointment of the commissioners to the Housing Authority of a municipality each subsequent appointment will be for two-year terms.

One of the board members, Dorothy Gossett, has submitted her letter of resignation. Additionally, it appears appointments were not made in 2020 due to transition and possibly 2019. Staff will schedule an item for consideration at the December 10, 2020 meeting to appoint or reappoint individuals outside of the seat vacated by Ms. Gossett.

#### **POLICY CONSIDERATIONS:**

Certificates of Appointment to the Housing Authority of a municipality are required by the Texas Local Government Code.

#### FISCAL IMPACT:

None

#### **STAFF RECOMMENDATION:**

Staff respectfully requests City Council action deemed appropriate

#### **RESOLUTION NO. 2020-124**

A RESOLUTION OF THE CITY COUNCIL OF THE CITY OF GONZALES, TEXAS REAPPOINTING THE COMMISSIONERS TO THE HOUSING AUTHORITY OF THE CITY OF GONZALES, TEXAS AND AUTHORIZING THE MAYOR TO SIGN CERTIFICATES OF APPOINTMENT; AND ESTABLISHING AN EFFECTIVE DATE.

WHEREAS, Local Government Code §392.034 states that after the original creation and appointment of the commissioners to the Housing Authority of a municipality each subsequent appointment will be for two-year terms.

**WHEREAS**, there was a vacancy created on the Housing Authority Board with the resignation of Dorothy Gossett; and

**WHEREAS**, the City Council hereby finds that filling the vacancy is in the best interest of the City and its citizens and serves a public purpose.

#### NOW, THEREFORE, BE IT RESOLVED BY THE CITY COUNCIL OF THE CITY OF GONZALES, TEXAS:

- Section 1. The recitals contained in the preamble hereof are hereby found to be true, and such recitals are hereby made a part of this Resolution for all purposes and are adopted as a part of the judgment and findings of the City Council.
- Section 2. The City Council of the City of Gonzales, Texas hereby appoints \_\_\_\_\_\_ to a term ending March 31,2021.
- Section 3. All resolutions or parts thereof, which are in conflict or inconsistent with any provision of this Resolution are hereby repealed to the extent of such conflict, and the provisions of this Resolution shall be and remain controlling as to the matters resolved herein.
- Section 4. This Resolution shall be construed and enforced in accordance with the laws of the State of Texas and the United States of America.
- Section 5. If any provision of this Resolution or the application thereof to any person or circumstance shall be held to be invalid, the remainder of this Resolution and the application of such provision to other persons and circumstances shall nevertheless be valid, and the City Council hereby declares that this Resolution would have been enacted without such invalid provision.
- Section 6. It is officially found, determined, and declared that the meeting at which this Resolution is adopted was open to the public and public notice of the time, place, and subject matter of the public business to be considered at such meeting, including this Resolution, was given, all as required by Chapter 551, Texas Government Code, as amended.
- Section 7. This Resolution shall be in force and effect from and after its final passage, and it is so resolved.

## Mayor, Connie L. Kacir ATTEST:

PASSED AND APPROVED this 12th day of November 2020.

Kristi Gilbert, City Secretary

#### CITY OF GONZALES FINANCIALS

#### November 12, 2020

FINANCIAL REPORTS FOR FUNDS AS OF 9/30/2020

CASH & INVESTMENT BY FUND AS OF 9/30/2020

**QUARTERLY INVESTMENT REPORT ENDING 9/30/2020** 

BAD DEBT REPORT AS OF 10/31/2020

REVENUE REPORT AS OF 9/30/2020

#### CITY OF GONZALES FINANCIAL STATEMENT AS OF: SEPTEMBER 30TH, 2020

100-GENERAL FUND

	ANNUAL BUDGET	CURRENT PERIOD	Y-T-D ACTUAL	% OF BUDGET	Y-T-D ENCUMB.	BUDGET BALANCE
REVENUE SUMMARY						
401-TAX REVENUE	2,731,386,00	136,416.82	2,725,163.23	99.77	0.00	6,222.77
402-FRANCHISE REVENUE	1,948,150.00	147,240.59	1,759,236.60	90.30	0.00	188,913.40
403-LICENSE/FEE/PERMITS	59,500.00	3,051.02	58,147.91	97.73	0.00	1,352.09
404-PARKS FEES REVENUE	193,850.00	19,888.27	201,611.22	104.00	0.00	( 7,761.22)
405-MUNICIPAL COURT REVEN	116,932.00	5,025.07	48,833.32	41.76	0.00	68,098.68
406-MISCELLANEOUS REVENUE	763,852.00	27,117.86	635,560.80	83.20	0.00	128,291.12
407-STREET ASSESSMENT INC	0.00	0.00	( 2,539.84)	0.00	0.00	2,539.84
408-INTEREST REVENUES	45,000.00	872.90	24,088.64	53.53	0.00	20,911.36
409-OTHER FINANCING REVEN	518,273.00	10,544.65	592,099.66	114.24	0.00	( 73,826.66)
410-TRANSFERS	2,436,066.00	185,479.33	2,451,292.66	100.63	0.00	( 15, 226.66)
*** TOTAL REVENUES ***	8,813,009.00	535,636.51	8,493,494.28	96.37	0.00	319,514.72
EXPENDITURE SUMMARY						
101-CITY COUNCIL DEPARTME	88,359.00	6,177.77	69,975.61	79.19	0.00	18,383.39
102-CITY MANAGER DEPART	242,406.24	16,851.63	222,430.12	91.76	0.00	19,976.12
103-COMMUNITY DEVELOPMENT	236,666.36	19,725.80	187,040.50	79.03	0.00	49,625.86
104-NON-DEPARTMENTAL	776,632.00	132,380.78	683,057.78	87.95	0.00	93,574,22
105-MAIN STREET DEPARTMEN	155,476,12	6,700.15	116,536,39	74.95	0,00	38,939.73
106-ECONOMIC DEVELOPMENT	0.00	0.00	9,90	0.00	0.00	( 9,90)
107-BUILDING MAINTENANCE	227,722,36	14,327.91	197,482.79	86.72	0.00	30,239.57
108-CITY SECRETARY DEP	194,304.12	16,351.15	154,107.90	79.31	0.00	40,196.22
109-FINANCE DEPARTMENT	259,025.36	16,309.63	258,931.42	99.96	0.00	93.94
110-HOTEL/MOTEL	0.00	0.00	116.12	0.00	0.00	( 116,12)
201-PARKS DEPARTMENT	718,492.08	50,404.12	607,397.88	84.54	0.01	111,094.19
202-SWIMMING POOL DEPARTM	37,249.00	20.00	661.40	1.78	0.00	36,587.60
204-RECREATION DEPARTMENT	12,194.00	0.00	163.66	1.34	0.00	12,030.34
206-INDEPENDENCE GOLF CO	271,250,24	15,521.02	238,972.92	88.10	0.00	32,277.32
301-FIRE DEPARTMENT	1,535,360.20	58,242.75	1,360,134.17	89.42	12,850.00	162,384.03
501-POLICE DEPARTMENT	2,498,981,24	165,108.87	2,290,092.63	91.64	0.00	208,888.61
504-ANIMAL CONTROL DEPART	157,030.12	14,089.18	138,645.12	88.29	0.00	18,385.00
550-MUNICIPAL COURT DEPT.	188,836,24	8,161.03	110,998.39	58.78	0.00	77,837.85
602-AIRPORT DEPARTMENT	92,100.00	9,150.42	84,231.76	91.46	0.00	7,868.24
603-STREETS DEPARTMENT	929,778.86	36,842.02	865,481.13	93.12	297.83	63,999.90
650-LIBRARY DEPARTMENT	276,791.48	15,933.93	235,392.16	85.04	0.00	41,399.32
660-MUSEUM DEPARTMENT	162,945+12	12,700.54	159,448.85	97.85	0.00	3,496.27
*** TOTAL EXPENDITURES ***	9,061,608.14	614,998.70	7,981,308.60	88.22	13,147.84	1,067,151.70
** REVENUES OVER (UNDER) EXPENDITURES	**( 248,599,14)	( 79,362.19)	512,185,68	200.74-	( 13,147.84)	( 747, 636.98)

#### C I T Y O F G O N Z A L E S FINANCIAL STATEMENT AS OF: SEPTEMBER 30TH, 2020

OF GONZALES PAGE: 1
INANCIAL STATEMENT

203-JB WELLS PARK FUND

	ANNUAL BUDGET	CURRENT PERIOD	Y-T-D ACTUAL	% OF BUDGET	Y-T-D ENCUMB.	BUDGET BALANCE
REVENUE SUMMARY						
404-PARKS FEES REVENUE 406-MISCELLANEOUS REVENUE	643,143.00 7,968.00	47,560,00	417,265.40	64.88	0.00	225,877.60 7,968.00
*** TOTAL REVENUES ***	651,111.00	47,560.00	417,265.40	64+09	0.00	233,845.60
EXPENDITURE SUMMARY						
203-JB WELLS PARK	705,673.72	48,137.74	506,037.11	71,71	0.00	199,636.61
*** TOTAL EXPENDITURES ***	705,673.72	48,137.74	506,037.11	71.71	0.00	199,636,61
** REVENUES OVER(UNDER) EXPENDITURES	54,562,72)	( 577.74)	( 88,771,71)	162.70	0.00	34,208.99

#### PAGE: 1

CITY OF GONZALES FINANCIAL STATEMENT

210-ELECTRIC FUND

	ANNUAL BUDGET	CURRENT PERIOD	Y-T-D ACTUAL	% OF BUDGET	Y-T-D ENCUMB.	BUDGET BALANCE
REVENUE SUMMARY		**				
400-DSF GOVERNMENT ACT. 710-ELECTRIC DEPARTMENT 750-REVENUE COLLECTION 809-HYDRO PLANT CONST.	0.00 10,939,850.00 221,727.00 100.00	0.00 910,008.55 7,122.97 0.00	0.00 9,699,815.12 248,508.87 85.84	0.00 88.66 112.08 85.84	0.00 0.00 0.00 0.00	0.00 1,240,034.88 ( 26,781.87) 14.16
*** TOTAL REVENUES ***	11,161,677,00	917, 131, 52	9,948,409.83	89.13	0.00	1,213,267,17
EXPENDITURE SUMMARY						
710-ELECTRIC DEPARTMENT 750-REVENUE COLLECTIONS 809-HYDRO PLANT CONST.	10,761,843.73 257,769.48 343,400.00	865,654.54 18,695.71 930.00	9,174,251.29 248,509.29 332,226.21	85.29 96.41 96.75	4,798.18 0.00 0.00	1,582,794.26 9,260.19 11,173.79
*** TOTAL EXPENDITURES ***	11,363,013.21	885,280,25	9,754,986.79	85.89	4,798.18	1,603,228.24
** REVENUES OVER (UNDER) EXPENDITURES	**( 201,336.21)	31,851,27	193,423.04	93.69-	( 4,798.18)	( 389,961.07)

AS OF: SEPTEMBER 30TH, 2020

#### CITY OF GONZALES

PAGE: 1

FINANCIAL STATEMENT
AS OF: SEPTEMBER 30TH, 2020

220-WATER FUND

	ANNUAL BUDGET	CURRENT PERIOD	Y-T-D ACTUAL	% OF BUDGET	Y-T-D ENCUMB.	BUDGET BALANCE
REVENUE SUMMARY						
300-CAPITAL PROJECTS-BUS 720-WATER PRODUCTION DEPT	0.00 2,166,600.00	0,00 213,216.88	0,00 2,079,462,06	0.00 95.98	0.00	0.00 87,137,94
*** TOTAL REVENUES ***	2,166,600.00	213,216.88	2,079,462.06	95,98	0.00	87,137.94
EXPENDITURE SUMMARY						
720-WATER PRODUCTION DEPT 722-SERIES 2011 DEBT SERV	2,151,712.60	166,391.59	1,723,796.13	81.76 0.00	35,338.43	392,578.04
*** TOTAL EXPENDITURES ***	2,151,712.60	166,391.59	1,723,796,13	81.76	35,338.43	392,578.04
** REVENUES OVER (UNDER) EXPENDITURES	** 14,887.40	46,825.29	355,665.93	151.67	( 35,338.43)	( 305,440.10)

#### CITY OF GONZALES FINANCIAL STATEMENT

FINANCIAL STATEMENT
AS OF: SEPTEMBER 30TH, 2020

PAGE: 1

230-WASTEWATER FUND

	Annual Budget	CURRENT PERIOD	Y-T-D ACTUAL	% OF BUDGET	Y-T-D ENCUMB.	BUDGET BALANCE
REVENUE SUMMARY						
730-WASTEWATER COLLECTION 731-W/W CDBG PROJECT	1,454,000.00 106,978.60	99,923.99	1,240,466.54	85.31 0.00	0.00	213,533.46 106,978.60
*** TOTAL REVENUES ***	1,560,978,60	99,923,99	1,240,466.54	79.47	0.00	320,512.06
EXPENDITURE SUMMARY						
730-WASTEWATER COLLECTION 731-W/W CDBG PROJECT	1,523,927,56 106,978.60	223,509.56	1,256,863.35 40,037.88	86.03 37.43	54,115.00	212,949,21 66,940.72
*** TOTAL EXPENDITURES ***	1,630,906.16	222,684.56	1,296,901.23	82,84	54,115.00	279,889.93
** REVENUES OVER (UNDER) EXPENDITURES	* ( 69, 927.56)	( 122,760.57)	( 56,434.69)	158.09	( 54,115.00)	40,622.13

AMENDED November 12, 2020 Council Packet 261 of 294

#### CITY OF GONZALES FINANCIAL STATEMENT AS OF: SEPTEMBER 30TH, 2020

240-SOLID WASTE FUND

	ANNUAL BUDGET	CURRENT PERIOD	Y-T-D ACTUAL	% OF BUDGET	Y-T-D ENCUMB.	BUDGET BALANCE
REVENUE SUMMARY						
740-SOLID WASTE DEPARTMEN	908,850.00	64,726.00	839, 475, 95	92.37	0.00	69,374.05
*** TOTAL REVENUES ***	908,850.00	64,726.00	839,475.95	92,37	0.00	69,374.05
EXPENDITURE SUMMARY						
740-SOLID WASTE DEPARTMEN	864,354.24	57, 158, 13	772,425.87	89.36	0.00	91,928.37
*** TOTAL EXPENDITURES ***	864,354.24	57, 158.13	772,425,87	89.36	0.00	91,928.37
** REVENUES OVER (UNDER) EXPENDITURES	** 44,495.76	7,567.87	67,050.08	150.69	0.00	( 22,554.32)

#### OF GONZALES

PAGE: 1

C I T Y O F G O N Z A L E S FINANCIAL STATEMENT AS OF: SEPTEMBER 30TH, 2020

300-CAPITAL PROJECTS-BUSINESS

	ANNUAL BUDGET	CURRENT PERIOD	Y-T-D ACTUAL	% OF BUDGET	Y-T-D ENCUMB.	BUDGET BALANCE
REVENUE SUMMARY						
300-CAPITAL PROJECTS-BUS	125,000.00	563.26	51,166,72	40.93	0.00	73,833.28
*** TOTAL REVENUES ***	125,000.00	563.26	51,166.72	40.93	0.00	73,833.28
EXPENDITURE SUMMARY						
301-STREETS 302-WASTEWATER 303-ELECTRIC 304-WATER	2,194,800.00 1,134,000.00 0.00 2,367,629.00	179,582.85 119,957.00 0.00 119,957.00	643,327.50 198,477.21 0.00 707,951.01	29.31 17.50 0.00 29.90	0.00 0.00 0.00 0.00	1,551,472.50 935,522.79 0.00 1,659,677.99
*** TOTAL EXPENDITURES ***	5,696,429.00	419,496.85	1,549,755.72	27.21	0.00	4,146,673.28
** REVENUES OVER(UNDER) EXPENDITURES	**( 5,571,429.00)	( 418, 933.59)	( 1,498,589.00)	26,90	0+00	( 4,072,840.00)

#### CITY OF GONZALES FINANCIAL STATEMENT AS OF: SEPTEMBER 30TH, 2020

400-DSF GOVERNMENT ACTIVITIES

	ANNUAL BUDGET	CURRENT PERIOD	Y-T-D ACTUAL	% OF BUDGET	Y-T-D ENCUMB.	BUDGET BALANCE
REVENUE SUMMARY						
400-DSF GOVERNMENT ACT.	1,047,510.00	3,949.74	1,096,238.62	104.65	0.00	( 48,728.62)
*** TOTAL REVENUES ***	1,047,510.00	3,949.74	1,096,238.62	104.65	0.00	( 48,728,62)
EXPENDITURE SUMMARY						
400-DSF GOVERNMENT ACT.	1,046,860.00	0.00	991,752.78	94.74	0.00	55,107.22
*** TOTAL EXPENDITURES ***	1,046,860.00	0.00	991,752.78	94.74	0.00	55,107,22
** REVENUES OVER (UNDER) EXPENDITURES	** 650.00	3,949.74	104,485.84	74.74	0.00	( 103,835.84)

CITY OF GONZALES PAGE: 1

FINANCIAL STATEMENT AS OF: SEPTEMBER 30TH, 2020

500-RESTRICTED USE FUNDS

	ANNUAL BUDGET	CURRENT PERIOD	Y-T-D ACTUAL	% OF BUDGET	Y-T-D ENCUMB.	BUDGET BALANCE
REVENUE SUMMARY						
410-TRANSFERS	0.00	0.00	0.00	0.00	0.00	0.00
810-JB WELLS EXPO CENTER	0.00	0.00	0.00	0.00	0,00	0.00
811-HOTEL/MOTEL	360,000.00	85,772.02	452,768.14	125.77	0.00	( 92,768.14)
812-MEMORIAL MUSEUM	12,440.00	341.06	26,068.80	209.56	0.00	( 13,628.80)
813-FORFEITURES	10,650.00	0.00	2,106.36	19.78	0.00	8,543.64
814-MUNICIPAL COURT	6,600.00	140,37	2,640.69	40.01	0.00	3,959.31
815-ROBERT L BROTHERS	93,745.00	48.99	9,855.46	10.51	0.00	83,889.54
*** TOTAL REVENUES ***	483,435.00	86,302.44	493,439.45	102.07	0.00	( 10,004.45)
	************				***************************************	
EXPENDITURE SUMMARY						
810-JB WELLS EXPO CENTER	0.00	0.00	0.00	0.00	0,00	0.00
811-HOTEL MOTEL	570,195.12	33,225.38	414,159.03	72,63	0.00	156,036.09
812-MEMORIAL MUSEUM	25,000.00	0.00	9,399.89	37.60	0.00	15,600.11
813-FORFEITURES	17,000.00	0.00	5,000.00	29.41	0.00	12,000.00
814-MUNICIPAL COURT	19,000.00	2,587.65	2,635.30	13.87	0.00	16,364.70
815-ROBERT L BROTHERS	43,700.00	931.21	22,837.11	52,26	0.00	20,862.89
ALL MOMENT EVERNINGER ***	674.895.12	36,744.24	454,031.33	67.27	0.00	220,863,79
*** TOTAL EXPENDITURES ***	0/4,093,12	20, /44.24	474,011,33	0/12/	0.00	220,000,19
				<b>_</b>		
** REVENUES OVER (UNDER) EXPENDITURES	**( 191,460,12)	49,558,20	39,408.12	20.58-	0.00	( 230,868.24)

700-GONZALES ECONOMIC DEV

#### CITY OF GONZALES FINANCIAL STATEMENT

AS OF: SEPTEMBER 30TH, 2020

	ANNUAL BUDGET	CURRENT PERIOD	Y-T-D ACTUAL	% OF BUDGET	Y-T-D ENCUMB.	BUDGET BALANCE
REVENUE SUMMARY						
700-ECONOMIC DEVELOPMENT	1,033,000.00	77,458.59	995,833.37	96.40	0.00	37,166.63
*** TOTAL REVENUES ***	1,033,000.00	77,458.59	995,833.37	96,40	0.00	37,166.63
EXPENDITURE SUMMARY						
700-ECONOMIC DEVELOPMENT	1,323,216,12	47,154.58	1,017,865.63	76,92	0.00	305,350.49
*** TOTAL EXPENDITURES ***	1,323,216.12	47,154.58	1,017,865.63	76.92	0.00	305,350.49

\*\* REVENUES OVER (UNDER) EXPENDITURES \*\*( 290,216,12) 30,304.01 ( 22,032.26) 7.59 0.00 ( 268,183.86)

AMENDED November 12, 2020 Council Packet 266 of 294

PAGE: 1

TOTAL CASH

CITY OF GONZALES CASH & INVESTMENTS BY FUND AS OF: SEPTEMBER 30TH, 2020

OF GONZALES PAGE: 1

1,157,842.03

FUND-ACCT. NO. ACCOUNT NAME	CASH	INVESTMENTS
100-GENERAL FUND		
CASH	022 101 07	
100 1-001.000 CASH - GENERAL FUND 100 1-101.505 CASH - AIRPORT IMPROVEMENT	933, 191.07 79, 781, 16	
100 1-101.702 CASH - IND PARK IMPT OIL	0.00	
TOTAL CASH	1,012,972,23	
INVESTMENTS 100 1-103,409 RBFCU-SAVINGS ACCOUNT		0.00
100 1-103.409 REFCO-SAVINGS ACCOONT 100 1-103.410 CERT OF DEPOSIT-RANDOLPH BROOK		280,171.58
100 1-103.413 MILLER EST. OIL & GAS ROYALTY		14,705.04
100 1-103.419 LIBRARY RESTRICTED USE-DONATIO		0.00
100 1-103,702 IND PARK IMPROVE OIL - INVEST.		0.00
TOTAL INVESTMENTS		294,876.62
POOLED INVESTMENTS		
100 1-104.002 TEXPOOL- GENERAL FUND		1,271,911.83
100 1-104.604 TEXPOOL - ARMORY LEASE		0.00
100 1-104.702 TEXPOOL - IND PARK IMPT OIL		0,00
100 1-104.703 TEXPOOL - LEWIS PROPERTY		0.00
TOTAL POOLED INVESTMENTS		1,271,911.83
		1 1500 1500 451
TOTAL 100-GENERAL FUND	1,012,972.23	1,566,788.45
203-JB WELLS FUND		
CASH		
203 1-001.000 CASH - JB WELLS	( 229,771.20)	
TOTAL CASH	( 229,771.20)	
TOTAL 203-JB WELLS PARK FUND	( 229,771,20)	0.00
TOTAL 203-00 WELES PARA FOND	( 223,771,20)	0.00
210-ELECTRIC FUND		
CASH		
210 1-001.000 CASH - ELECTRIC FUND	987,826.66	
210 1-001,499 CASH -HYDRO CO'S	0.00	
210 1-001.500 CASH - HYDRO BOND I & S	0.00	
210 1-001,600 CONFIDENTIALITY FEE	0.00	
210 1-001.606 CASH CUSTOMER METER DEPOSIT	170,015.37	

CITY OF GONZALES

CASH & INVESTMENTS BY FUND

AS OF: SEPTEMBER 30TH, 2020 SEPTEMBER 30TH, 2020

PAGE: 1

INVESTMENTS CASH FUND-ACCT. NO. ACCOUNT NAME INVESTMENTS 0.00 210 1-103.000 AGENCY SECURITIES - ELECTRIC 0.00 210 1-103.403 CERT OF DEPOSIT - I&S BOND RES 210 1-103.410 CERT OF DEP - SOUTH STAR BANK 274,860.05 210 1-103.411 CERT OF DEPOSIT - RBFCU 0.00 210 1-103.606 CUSTOMER METER DEPOSITS - INVT 0.00 210 1-103.706 ELEC CAPITAL IMPROVEMENT-INST. 0.00 274,860.05 TOTAL INVESTMENTS POOLED INVESTMENTS 210 1-104.000 TEXPOOL- UNDESIGNATED 0.00 0.00 210 1-104.001 TEXPOOL-HYDRO CO'S 1,781,403.09 210 1-104.002 TEXPOOL- ELECTRIC FUND 210 1-104.606 TEXPOOL - CUSTOMER METER DEP 0.00 210 1-104.706 TEXPOOL - JOHNSON ST PROP 0.00 1,781,403.09 TOTAL POOLED INVESTMENTS \_\_\_\_\_ \_\_\_\_\_ 1,157,842.03 2,056,263,14 TOTAL 210-ELECTRIC FUND 220-WATER FUND \_\_\_\_ CASH 785, 133, 21 220 1-001.000 CASH - WATER FUND 220 1-001,606 CASH CUSTOMER METER DEPOSITS 18,904.00 \_\_\_\_ 804.037.21 TOTAL CASH INVESTMENTS 0.00 220 1-103.403 CERT OF DEPOSIT - I&S BOND RES 220 1-103.411 CERTIFICATE OF DEPOSIT-SAGE 0.00 220 1-103.606 CUSTOMER METER DEPOSITS - INVT 0.00 0.00 TOTAL INVESTMENTS POOLED INVESTMENTS 220 1-104.000 TEXPOOL - WATER FUND 0.00 220 1-104.001 TEXPOOL CONSTRUCTION 0.00 220 1-104.002 TEXPOOL- WATER FUND 101,794,55 220 1-104.606 CUSTOMER METER DEPOSIT - TXPOL 0.00 TOTAL POOLED INVESTMENTS 101,794.55 -----TOTAL 220-WATER FUND 804,037.21 101,794.55

C I T Y O F G O N Z A L E S CASH & INVESTMENTS BY FUND

AS OF: SEPTEMBER 30TH, 2020 SEPTEMBER 30TH, 2020

PAGE: 1

CASH INVESTMENTS FUND-ACCT. NO. ACCOUNT NAME 230-WASTEWATER FUND \_\_\_\_ CASH 241,029.58 230 1-001.000 CASH - WASTEWATER FUND 230 1-001.606 CASH CUSTOMER METER DEPOSIT 0.00 241,029.58 TOTAL CASH INVESTMENTS 0.00 230 1-103.000 INVESTMENTS AGENCY SECURITIES 0.00 230 1-103,403 CERT OF DEPOSIT - I4S BOND RES 230 1-103.411 CERT, OF DEP - SOUTH STAR BANK 277,312.71 277,312.71 TOTAL INVESTMENTS POOLED INVESTMENTS 230 1-104.000 TEXPOOL - WASTEWATER 0.00 508,972,43 230 1-104.002 TEXPOOL- WASTEWATER FUND 508,972.43 TOTAL POOLED INVESTMENTS 786,285.14 241,029.58 TOTAL 230-WASTEWATER FUND 240-SOLID WASTE CASH 240 1-001.000 CASH - SOLID WASTE FUND 122,211.55 0.00 240 1-001.606 CASH CUSTOMER GARBAGE DEP \_\_\_\_\_ 122,211.55 TOTAL CASH INVESTMENTS 0.00 240 1-103.000 INVESTMENTS AGENCY SECURITIES 240 1-103.402 INVESTMENTS - I & S REVENUE BD 0.00 0.00 240 1-103,403 INVESTMENTS - I & S BOND RES 0.00 TOTAL INVESTMENTS POOLED INVESTMENTS 0.00 240 1-104.000 TEXPOOL - SOLID WASTE FUND 240 1-104.100 TEXASTERM 0.00 0.00 240 1-104.402 TEXPOOL - I & S REVENUE BOND 240 1-104.403 TEXPOOL - I & S BOND RESERVE 0.00 0.00 TOTAL POOLED INVESTMENTS 0.00 TOTAL 240-SOLID WASTE FUND 122,211.55

PAGE: 1

CITY OF GONZALES CASH & INVESTMENTS BY FUND

AS OF: SEPTEMBER 30TH, 2020 SEPTEMBER 30TH, 2020

INVESTMENTS CASH FUND-ACCT. NO. ACCOUNT NAME 250-DSF PROPRIETARY \_\_\_\_\_ CASH 0.00 250 1-001.000 CASH-DSF PROPRIETARY 0.00 TOTAL CASH 0.00 TOTAL 250-DSF PROPRIETARY 0.00 300-CAPITAL PROJECTS-BUS ------CASH ( 6,455.87) 300 1-001.000 CASH CONTROL - CAPITAL PROJ 0.00 300 1-101.301 BOND - CIP ( 6,455.87) TOTAL CASH POOLED INVESTMENTS 1,581,754.43 300 1-104.101 CASH-CO SERIES 2019 CIP STREET 300 1-104.102 CASH-CO SERIES 2019 CIP W/W 987,070.47 1,738,901.46 300 1-104.103 CASH-CO SERIES 2019 CIP WATER 300 1-104.104 CASH-CO SERIES 2019 CIP GEN. 84,537.59 4,392,263,95 TOTAL POOLED INVESTMENTS ( 6,455.87) TOTAL 300-CAPITAL PROJECTS-BUSINESS 4,392,263.95 400-DSF GOVERNMENTAL ACTI CASH 400 1-001,000 CASH - CONTROL ACCT 0.00 400 1-001.101 CASH-DSF GOV. ACTIVITIES 163,661.06 TOTAL CASH -----163,661.06 0.00 TOTAL 400-DSF GOVERNMENT ACTIVITIES 500-RESTRICTED USE FUNDS CASH 500 1-001.000 CASH - CONTROL ACCT ( 6,323,76) 0.00 500 1-001.501 CASH - TEXAS CAPITAL 500 1-001,502 CASH - HOTEL MOTEL TAX 834,832.72 34,638.75 500 1-001,503 CASH - MUSEUM FUNDS 23,955.94 500 1-001.504 CASH - FORFEITURES

11-09-2020 08:26 AM

CITY OF GONZALES CASH & INVESTMENTS BY FUND

AS OF: SEPTEMBER 30TH, 2020 SEPTEMBER 30TH, 2020

PAGE: 1

INVESTMENTS CASH FUND-ACCT. NO. ACCOUNT NAME 17,056.13 500 1-001.505 CASH - MUN CRT CHILD SAFETY 26,891.90 500 1-001.506 CASH - MUN CRT SECURITY 4,770.62 500 1-001.507 CASH - MUN CRT TECH 500 1-001.508 CASH - SPECIAL EXPENSE 6,660.22 500 1-001.509 CASH - AIRPORT IMPT 0.00 500 1-001.510 PEG FRANCHISE (RESTRICTED USE) 0.00 104,798.88 500 1-001.511 ROBERT LEE BROTHERS JR LIBRARY 1,047,281.40 TOTAL CASH 0.00 1,047,281.40 TOTAL 500-RESTRICTED USE FUNDS 700-COMPONENT UNIT -----CASH ( 1,50) 700 1-001.000 CASH -CONTROL ACCOUNT 2,823,388.81 700 1-001.101 CASH - ECONOMIC DEV CORP \_\_\_\_\_ 2,823,387.31 TOTAL CASH INVESTMENTS 0.00 700 1-103.412 CERT OF DEPOSIT-SAGE CAPITAL 700 1-103.419 RBFCU- BASIC BUSINESS CHECKING 0.00 0.00 700 1-103,420 RBFCU - MONEY MARKET ACCT 0.00 700 1-103,430 SAVINGS ACCT - RBFCU 0.00 TOTAL INVESTMENTS TOTAL 700-GONZALES ECONOMIC DEV 2,823,387.31 0.00 \_\_\_\_\_ 847,049.38 FUND TOTAL OTHER INVESTMENTS 8,056,345.85 FUND TOTAL POOLED INVESTMENTS 7, 136, 195, 30 8, 903, 395, 23 TOTAL CASH AND INVESTMENTS 

\*\*\* END OF REPORT \*\*\*

## CITY OF GONZALES PORTFOLIO QUARTERLY REPORT FOR THE PERIOD ENDING 9/30/2020

Weighted Average	0.91 16.86 13.51
Days to <u>Maturity</u>	535 535 437
Percentage of <u>Portfolio</u>	0.906359 0.031520 0.030922 0.031198
Book <u>Value</u>	8,056,345.85 280,171.58 274,860.05 277,312.71
Maturity <u>Date</u>	3/19/2022 12/11/2021 10/13/2020
Yield Rate	1.750% 1.820% 2.270%
Weighted Average Maturity	TexPools RBFCU - General Fund Lone Star Bank - Electric Lone Star Bank - Wastewater

TOTAL PORTFOLIO

# CITY OF GONZALES PORTFOLIO SUMMARY Activity for Quarter Ending September 30, 2020

1	Book Value	Market Value	Ratio
Total Investments at beginning of Quarter	9,510,724.98	9,510,724.98	100.00%
Investment Pool Interest Reinvested	3,813.32	3,813.32	
Investment Pool Increases	0.00	0.00	
Investment Pool Withdrawals	629,913.10	629,913.10	
Agency Security Purchases	0.00	0.00	
Agency Security Maturities/Called	0.00	0.00	
Certificate of Deposit Purchases	0.00	0.00	
Change in Market Value in CDs	4,064.99	4,064.99	
Investments at End of Quarter	8,888,690.19	8,888,690.19	100.00%

As of 9/30/2020 all investments are in compliance with the Investment Policy of the City of Gonzales.

Tirk Patek, City Manager

2020 Council Packet 273 of 294

## CITY OF GONZALES PORTFOLIO QUARTERLY REPORT FOR THE PERIOD ENDING 9/30/2020

	Yield	Purchase /	Maturity	Book Value	Market Value	Market Value Accrued Interest	Book Value	Market Value	Market Value Accrued Interest
Description	Rate	Renewal Date	Date	06/30/20	06/30/20	06/30/20	09/30/20	09/30/20	09/30/20
Investment Pools									
Texpoof - General Fund	K/Z	N/A	N/A	1,271,342.09	1,271,342.09	•	1,271,911.83	1,271,911.83	•
Texpool - Electric Fund	A/A	N/A	N/A	1,780,605.20	1,780,605.20	•	1,781,403.09	1,781,403.09	•
Texpool - Water Fund	A/N	N/A	N/A	101,748.88	101,748.88	•	101,794.55	101,794.55	•
Texpool - Wastewater Fund	A/A	N/A	N/A	508,744.40	508,744.40	•	508.972.43	508,972.43	•
Texpool - Cert. of Obligation 2019	A/A	N/A	N/A	5,020,005.06	5,020,005.06	•	4,392,263.95	4,392,263.95	•
Certificates of Deposit.									
General Fund - (RBFCU) 100-1-103.410	1.750%	3/20/2020	3/19/2022	278,939.38	278,939.38	1,213.49	280,171.58	280,171,58	1.232.20
Electric Fund - (SSB) 210-1-103.410	1.820%	12/11/2019	12/11/2021	273,604.92	273,604.92	1,249.40	274,860.05	274,860.05	1,255.13
Wastewater Fund - (SSB) 230-1-103.411	2.270%	9/13/2019	10/13/2020	275,735.05	275,735.05	1,568.68	277,312.71	277,312.71	1,577.66
TOTAL PORTFOLIO				9 510 724 98 9 510 724 98	9 510 724 98	4 031 57	4 031 57 8 888 690 19 8 888 690 19	8 888 690 19	4 064 99

#### AS OF 10/31/2020

Bad Debt Reinstated to Active Account, making payments	Written off to Bad Debt	Payments Received on Bad Debt
666.84	11,702.82	1,885.64

For the month of October 2020 we have written off \$11,708.82 to bad debt, we have received \$1,885.64 in payments and we have reinstated \$666.84 of bad debt to active accounts and they are making monthly payments on them. We are continuing to call these individuals to try to get them to make payment arrangements.

Accounts Receivable for Customer Set 12 Street Paving Interest

Started January 1, 2020 at	\$183,769.79
Ended October 31, 2020 at	\$162,356.76
Collected	\$21,413.03

Accounts Receivable for Customer Set 14 Street Paving

Started January 1, 2020 at	\$8,722.63
Ended October 31, 2020 at	\$8,712.63
Collected	\$10.00

Accounts Receivable for Customer Set 21 Cemetery Sales

Started January 1, 2020 at	\$46,797.33
Ended October 31, 2020 at	\$42,232.33
Collected	\$4,565.00

#### PAGE: 1

C I T Y O F G O N Z A L E S REVENUE REPORT AS OF: SEPTEMBER 30TH, 2020

100-GENERAL FUND

DEFARIMENT REVENUES	ANNUAL BUDGET	CURRENT PERIOD	Y-T-D ACTUAL	% OF BUDGET	Y-T-D ENCUMB.		BUDGET BALANCE
401-TAX REVENUE							
4-401.101 CURRENT PROPERTY TAX	818,886.00	2 700 24					
4-401.104 PRIOR DELINQUENT PROPERT		3,788.34	901,894.53	110.14	0.00	(	83,008.53)
4-401.105 TAX PENALTY AND INTEREST	25,000.00	0.00	0.00	0,00	0.00		15,000.00
4-401.108 MIXED DRINK TAX	22,500.00		0,00	0.00	0.00		25,000.00
4-401-120 SALES TAX	1,850,000.00	0.00	17,108.30	76.04	0.00		5,391.70
4-401.199 PROPERTY TAX-PENALTIES &		132,628.48	1,806,160,40	97.63	0.00		43,839.60
THE TENED TO A TENED TENED TO A		0.00	0.00	0.00	0.00		0.00
TOTAL 401-TAX REVENUE	2,731,386.00	136,416.82	2,725,163,23	99.77	0.00		6,222.77
	*======================================	755555555555555555555555555555555555555	=======================================		=======================================	≃=:	
402-FRANCHISE REVENUE							
4-402,201 FRANCHISE - ELECTRIC	1 260 000 00	100 007 5					
4-402.202 FRANCHISE - WATER	1,260,000.00	106,267.61	1,120,010.89	88.89	0.00		139,989,11
4-402,203 FRANCHISE - WASTEWATER	144,550.00	14,245.57	141,421.04	97.84	0.00		3,128.96
4-402.204 FRANCHISE - SOLID WASTE	96,600.00	6,315.62	81,973,14	84,86	0.00		14,626.86
4-402,205 FRANCHISE - CABLE TV	35, 200, 00	2,514.54	32,819.96	93.24	0.00		2,380.04
4-402.206 FRANCHISE - NATURAL GAS	75,000.00	0.00	90,187.38	120.25	0.00	- (	15,187.38)
4-402.207 FRANCHISE - TELEPHONE	31,000.00	0.00	29,922.63	96.52	0.00		1,077.37
4-402.208 PEG FRANCHISE FEE RESTRIC	104,000.00	4.01	47,537.21	45.71	0.00		56,462.79
4-402.209 FRANCHISE FEES ACCRUAL		0.00	12,564.74	106.48	0.00	(	764.74)
1 102.203 FRANCHISE FEES ACCRUAL	190,000.00	17,893.24	202,799.61	106.74	0.00	(	12,799.61)
						7	
TOTAL 402-FRANCHISE REVENUE	1,948,150.00	147,240.59	1,759,236.60	90.30	0.00		188.913.40
	=======================================	=======================================	=======================================	=====	=======================================	===	=========
403-LICENSE/FEE/PERMITS							
4-403.301 BUILDING PERMITS	35,000.00	1 103 50	20 100				
4-403.302 PLUMBING & GAS PERMITS	6,000.00	1,193.52	29,185.40	83.39	0.00		5,814.60
4-403.303 ELECTRICAL PERMITS	100	516.00	8,900.00	148,33	0.00	(	2,900.00)
4-403.304 MECHANICAL PERMITS	6,000.00 4,000.00	226.50	8,085.50	134.76	0.00	1	2,085.50)
4-403.305 DEMOLITION PERMITS	250.00	130.00	3,827.50	95.69	0.00		172.50
4-403,306 OCCUPATION PERMITS	800.00	0.00	125,00	50.00	0.00		125.00
4-403.307 ELECTRIC LICENSE	0.00	210.00	230.00	28.75	0.00		570.00
4-403,308 GAS PERMITS	3,200.00	0.00	0.00	0.00	0.00		0.00
4-403.309 STREET CUTTING PERMITS	0.00	75.00	1,175.00	36.72	0.00		2,025,00
4-403,310 HORSE PERMIT	0.00	0.00	0.00	0.00	0.00		0.00
TOTAL TO MONOD I ENGILI	0.00	0.00	0.00	0.00	0.00		0.00

09-2020 09:08 AM CITY OF GONZALES PAGE: 2
REVENUE REPORT

100-GENERAL FUND

TOTAL 404-PARKS FEES REVENUE

DEPARTMENT	r revenues							
		ANNUAL	CURRENT	Y-T-D	* OF	Y-T-D		BUDGET
		BUDGET	PERIOD	ACTUAL	BUDGET	ENCUMB.		BALANCE
4-403.311	ZONING PERMITS	1,200.00	300.00	2,284.51	190.38	0.00		1,084,51)
4-403,312	DEMOLITION BOND	0.00	0.00	0.00	0.00	0.00	,	0.00
4-403.313	HOUSE MOVING FEES	0.00	0.00	0.00	0.00	0.00		0.00
4-403.314	PEDDLER'S PERMITS	2,000.00	300.00	3,060.00	153.00	0.00		1,060.00)
4-403.315	SIGNS AND BILLBOARDS PERMITS	650.00	50.00	1,075.00	165.38	0.00	- 1	425.00)
4-403.316	DEVELOPMENT PERMIT FEE	0.00	0.00	0.00	0.00	0.00		0.00
	GARAGE SALE PERMITS	400.00	50.00	200.00	50.00	0.00		200.00
4-403.318	OIL & GAS DRILLING PERMIT	0.00	0.00	0.00	0.00	0.00		0.00
4-403.319	ENGINEERING FEE	0.00	0.00	0.00	0.00	0.00		0.00
		75						0.00
TOTAL 403	-LICENSE/FEE/PERMITS	EA EOB 00	2 081 00		10.271.00			
1011111 100		59,500.00	3,051,02	58,147.91	97.73	0.00		1,352.09
	•		=======================================	=========		=======================================		
404-PARKS	FEES REVENUE							
4-404,401	SWIMMING POOL RENTAL	1,700.00	0.00	0.00	0.00	0.00		1 700 00
4-404.402	RV CAMPER SITE RENTAL - GOLF		5,624.00	49,982.06	138.84	0.00	,	1,700.00
4-404,403	PARK FACILITY FEES	10,500.00	330.00	4,300.00	40.95	0.00	,	13,982.06)
4-404.404	PBR RODEO SPONORSHIP	0.00	0.00	0.00	0.00	0.00		6,200,00
4-404.407	CONCERT RECEIPTS	0.00	0.00	0.00	0.00	0.00		0.00
4-404.412	VOLLEYBALL/SOFTBALL	200,00	0.00	0.00	0.00	0.00		0.00
4-404.413	SWIMMING POOL ADMISSIONS	3,900.00	0.00	0.00	0.00	0.00		200.00
4-404,414	SWIMMING POOL CONCESSIONS	2,500.00	0.00	39.32	1.57	0.00		3,900.00
4-404.416	TABLE RENTALS	0.00	0.00	0.00	0.00	0.00		2,460.68
4-404.430	GOLF CART STORAGE	13,000.00	14.58	12,657,15	97.36	0.00		0.00
4-404,432	GOLF CONCESSION SALES	6,300.00	525.47	6,098.59	96.80	0.00		342.85
4-404.433	GOLF DAILY FEES	42,000.00	7,387.56	47,450.90	112.98	0.00	- (	201.41
4-404.434	GOLF MEMBERSHIP DUES	32,000.00	400.02	31.976.64	99.93	0.00	- (	5,450.90)
4-404.435	GOLF MERCHANDISE SALES	9,700.00	1,359.83	10.284.31	106.02	0.00	,	23.36
4-404.436	GOLF MISCELLANEOUS	1,000.00	93.05	722.93	72.29	0.00	(	584.31)
4-404,437	GOLF CART RENTAL	26,100.00	4,153.76	30,394.32	116.45	0.00	,	277.07
4-404.438	GOLF TOURNAMENT INCOME	4,000.00	0.00	4,405.00	110.13	0.00	1,	4,294,32)
4-404-440	SOFTBALL GATE FEE	0.00	0.00	0.00	0.00	0.00	(	405.00)
4-404.441	LOU'S CANOE RENTAL INCOME	3,600.00	0.00	3,300.00	91.67	0.00		0.00
4-404,442	SUMMER YOUTH FEES	1,350.00	0.00	0.00	0.00			300.00
4-404.450	INDEP, PARK-RESTRICTED USE TE	0.00	0.00	0.00	0.00	0.00		1,350.00
	-		·-	**			_	

193,850.00 19,888.27 201,611.22 104.00 0.00 ( 7,761.22)

PAGE: 3

100-GENERAL FUND

BUDGET PERIOD ACTUAL BUDGET ENCUMB.	BALANCE
405-MUNICIPAL COURT REVEN	
4-405.501 MUNICIPAL COURT FINES/OLD 90.000.00 2 888.15 27.735.64 41.00	
4-405.504 ANIMAL POUND FEES	2,274.36
4-405.505 ACCIDENT / POLICE REPORTS 990.00	0.00
4-405.543 CONSOLIDATED COURT FEES-LOCAL 0.00 173.00	926.00
4-405.544 CORRECTIONAL MANAGEMENT INCT	1,490.02)
4-405.545 CONSOLIDATED COURT FEES -STAT 10 000 00	0.97
4-405.546 FUGITIVE APPREHENSION	5,199.36
4-405.547 PREV JUV CRIME & DELINOUENCEY 5.00	0.37)
4-405.548 MUN CRT TIME PAYMENT FFFS 1 000 00	3.97
4-405.549 TEXAS SEAT BELT 1,000.00	803,17
4-405.550 MISDEMEANOR COURT COSTS	882.45
4-405.551 OMNI FEES	0.00
4-405.552 COMP TO VICTIMS OF CRIME FUND	0.00
4-405.553 STATE OMNI FFES 1 200.00	18.90
4-405.554 JUDICIAL & COURT TRAINING TO 10.00	964.09
4-405.555 NEW MUNICIPAL COURT FFFS 100.00	5.85
4-405.556 STATE TRAFFIC FFF 2 000 00 250 35	99.53
4-405.557 WARRANT FEFS COLLECTED 50.00	1,233.86
4-405-558 STATE JURY FEE 1 000 00	0.00
4-405.559 RESTITUTION FFF - STATE 0.00	786.39
4-405.560 JUDICIAL FFE - CITY 9 500.00 0.00 0.00 0.00	0.00
4-405.561 ATTORNEY COLLECTION FEES 0.00	5,559.95
4-405.562 INDIGENT DEFENSE FIND 600.00 3.00 0.00 0.00	0.00
4-405.563 CRIMINAL JUSTICE FFE - STATE 35.00 0.00	488.99
4-405-564 CHILD SAFFTY SEAT 0.00 0.00	24.07
4-405.599 STATE FEES AD MISTARNEY AND TO 0.00 0.00 0.00 0.00 0.00	0.00
4-405-600 HIMPHILE TRUNKY CHARGES 400 0.00 0.00 0.00	0.00
4-403-800 JUVENILE TRUANCY CHARGES 400.00 25.87 82.84 20.71 0.00	317.16
TOTAL 405-MUNICIPAL COURT REVEN 116,932.00 5,025.07 48,833.32 41.76 0.00 6	8,098.68
	=======

PAGE: 4

100-GENERAL FUND

		ANNUAL BUDGET	CURRENT PERIOD	Y-T-D ACTUAL	% OF BUDGET	Y-T-D ENCUMB.		BUDGET
*****				*				
406-MISCE	LLANEOUS REVENUE							
4-406,601	GENERAL MISCELLANEOUS	7,500.00	0.00	6,790.96	90.55	0.00		709.04
4-406.602	MATERIAL SALES	0.00	0.00	0.00	0.00	0.00		0.00
4-406,603	DONATIONS	0.00	0.00	800.00	0.00	0.00	4	800.00)
4-406.604	INSURANCE REIMBS	0.00	0.00	15,249.61	0.00	0.00	ì	15,249.61)
4-406,605	INTERFUND TRANSFERS	0.00	0.00	0.00	0.00	0.00	10	0.00
4-406,606	PUBLIC WORKS VENDING MACHINE	700.00	0.00	346.25	49.46	0.00		353.75
4-406,607	LIBRARY FINES AND OVERDUES	9,500.00	430.65	3,340.22	35.16	0.00		6,159.78
4-406.608	LIBRARY MEMORIALS	800.00	0.00	0.00	0.00	0.00		800.00
4-406,609	LIBRARY CASH OVER/SHORT	0.00	0.00	0.00	0.00	0.00		0.00
4-406.610	HAY SALES	0.00	0.00	0.00	0.00	0.00		0.00
4-406,611	HANGAR RENT	52,000.00	4,215.00	50,370.00	96.87	0.00		1,630.00
4-406.612	AVIATION FUEL SALES	50,000.00	3,712.55	48,165.91	96.33	0.00		1,834.09
4-406,613	AIRPORT MISC SALES	0.00	0.00	0.00	0.00	0.00		0.00
4-406.614	OFFICE AND LAND LEASES	12,000.00	0.00	11,868.52	98.90	0.00		
4-406.615	OIL AND GAS LEASE- AIRPORT	240.00	0.00	0.00	0.00	0.00		131.48
4-406.616	CADET REIMBURSEMENT	0.00	0.00	5,900.00	0.00	0.00	.,	240.00
4-406,617		0.00	0.00	256.68	0.00			5,900.00)
4-406.619	CEMETERY MONUMENT SETTING FEE	0.00	50.00	225.00	0.00	0.00	- 1	256.68)
4-406,620	CHURCH ST CEMETERY INC	0.00	0.00	0.00	0.00			225.00)
4-406.621	CEMETERY LOT SALES	35,000.00	3,100.00	10,382.50	29.66	0.00		0.00
4-406,622	RESTITUTION PAYMENT	0.00	0.00	0.00	0.00	0.00		24,617.50
4-406.623	J. B. WELLS PARK DONATIONS	0.00	0.00	0.00	0.00	0.00		0.00
4-406,625	CUSTOMER SERVICE REPORT	6,200.00	875.00	6,940.00	111.94	0.00		0.00
4-406.629	REIMBURSEMENT OF COSTS	0.00	0.00	177.44	0.00	0,00		740.00)
4-406,630	PAYROLL HANDLING FEES	0.00	0.00	0.00		0.00	(	177.44)
4-406.631		0.00	0.00		0.00	0.00	30	0.00
4-406.632	REPRODUCTIONS	0.00	66,50	210.00	0.00	0.00	6	210.00)
4-406.633		12,000.00	19,260.24	188.50	0.00	0,00	(	188.50)
4-406,640	OIL AND GAS LEASE & ROYALTIES	56,622.00	0.00	20,260.24	168.84	0.00	(	8,260,24)
4-406.641	MILLER EST. OIL & GAS ROYALTY	6,135.00		25.93	0.05	0,00		56,596.07
4-406,649	FIRE DEPT RESPONSE BILLING	0.00	0.00	2,940.15	47.92	0.00		3,194.85
4-406.650	FIRE DISTRICT TAX	404,805.00	0.00	0.00	0.00	0.00		0.00
4-406.652	GCN-WEB SITE INCOME	0.00	0.00	381,629.00	94.27	0.00		23,176.00
4-406,653	CREDIT CARD FEES		0.00	0.00	0.00	0.00		0.00
4-406,655	ATTORNEY GEN - SEXUAL ASSAULT	28,000.00	3,540.07	34,238.31	122.28	0.00	(	6,238.31)
4-406.656	GISD POLICE DOG REIMBURSEMENT	5,000.00	( 9,044.65)	0,00	0.00	0.00		5,000.00
4-406.657	ADOPTION FEES	0.00	0.00	0.00	0.00	0.00		0.00
4-406.658	DEA REIMBURSEMENT	0,00	0.00	0,00	0.00	0.00		0.00
4-406.659		18,000.00	0.00	17,527.05	97.37	0.00		472.95
4-406.659	MUSEUM DONATIONS & CONTRIBUTI	6,550.00	525,00	4,368.00	66.69	0.00		2,182.00
	MUSEUM MONTAGE SALES CANNON BOOKS	14,700.00	387.50	9,078.25	61.76	0.00		5,621.75
4-400-001	CANNON BOOKS	0.00	0.00	0.00	0.00	0.00		0.00

ITY OF GONZALES

PAGE: 5

100-GENERAL FUND

	ANNUAL BUDGET	CURRENT PERIOD	Y-T-D ACTUAL	% OF BUDGET	Y-T-D ENCUMB.	BUDGET BALANCE
4-406.662 DONATIONS - FIRE DEPARTMENT	0.00	0.00	0.00	0.00	0.00	0.00
4-406,664 DONATIONS - POLICE DEPT	0.00	0.00	0.00	0.00	0.00	0.00
4-406,666 REBATES	2,600.00	0.00	2,670.36	102.71	0.00	( 70+36)
4-406.667 LEGAL FEES	0.00	0.00	0.00	0.00	0.00	0.00
4-406.668 RESTRICTED USE DONATIONS	0.00	0.00	0.00	0.00	0.00	0.00
4-406.669 GONZALES PD EXPLORER PROGRA	0.00 M	0.00	0.00	0.00	0.00	0.00
4-406.670 HAZ-MAT REVENUES	5,500.00	0.00	1,612.00	29.31	0.00	3,888.00
4-406.671 LIBRARY DONATIONS	0.00	0.00	0.00	0.00	0.00	0.00
4-406.672 TEXAS HISTORICAL COMM. GRAN	30,000.00	0.00	0.00	0.00	0.00	30,000.00
TOTAL 406-MISCELLANEOUS REVENUE	763,852.00	27,117,86	635,560.88	83.20	0.00	128, 291, 12
407-STREET ASSESSMENT INC 4-407.701 CURB AND GUTTER ASSESSMENT	0.00	0.00	( 2,539.84)	0.00	0.00	2,539.84
TOTAL 407-STREET ASSESSMENT INC	0,00	0,00	( 2,539.84)	0.00	0.00	2,539.84
408-INTEREST REVENUES						
4-408,801 INTEREST INCOME	45,000.00	872.90	24,088.64	53.53	0.00	20 211 22
4-408.802 GAIN/LOSS ON INVESTMENTS	0.00	0.00	0.00	0.00	0.00	20,911.36
4-408.808 INTEREST INCOME-LIBRARY CD	0.00	0.00	0.00	0.00	0.00	0.00
4-408.809 MISCELLANEOUS INTEREST INCOM		0.00	0.00	0.00	0.00	0.00
						0.00
TOTAL 408-INTEREST REVENUES	45,000.00	872.90	24,088.64	53.53	0.00	
	=======================================	=======================================	24,000.04	23.33	0.00	20,911.36
						=======================================

PAGE: 6

C I T Y O F G O N Z A L E S REVENUE REPORT AS OF: SEPTEMBER 30TH, 2020

100-GENERAL FUND

DEPARTMENT		ANNUAL BUDGET	CURRENT PERIOD	Y-T-D ACTUAL	% OF BUDGET	Y-T-D ENCUMB.		BUDGET BALANCE
409-OTHER	FINANCING REVEN							
4-409.900	RENTAL LEASE INCOME	0.00	0.00	0.00	0.00			
4-409.901	CAPITAL LEASES	0.00	0.00	0.00	0.00	0.00		0,00
4-409.911	AWOS - AIRPORT	0.00	0.00	0.00	0.00	0.00		0.00
4-409.912	GRANTS	60,448.00	0.00		0.00	0.00		0.00
4-409.913	TXDOT GRANT - AIRPORT	6,000.00	10,544.65	354,861,80	587.05	0.00	(	294,413.80)
4-409.914	FEMA GRANT REVENUES	0.00	0.00	10,544.65	175.74	0.00	. (	4,544.65)
	LEOSE GRANT REVENUES	1,825.00	0.00	8,824.84	0.00	0.00	(	8,824.84)
4-409-916	TEXAS FOREST SERVICE GRANT	200,000.00	0.00	1,796.37	98,43	0.00		28,63
4-409.917	TX HISTORICAL COMMISSION GRAN			200,000.00	100.00	0.00		0.00
4-409-920	SALE OF ASSETS	135,000.00	0.00	0.00	0.00	0.00		0.00
	SALE OF LAND	115,000.00	0.00	16,072.00	11.91	0.00		118,928.00
1 1071723	ZABE OF LAND	113,000.00	0.00	0.00	0.00	0.00		115,000.00
TOTAL 409-	-OTHER FINANCING REVEN	518,273.00	10,544.65	592,099.66	114.24	0.00	(	73,826,66)
	•	==========			=====	=======================================	==:	=======================================
410-TRANSFE	ERS							
4-410,101	ELECTRIC TRANSFERS	1,572,066.00	129,272,14	1,572,066.00	100.00	0.00		0.00
4-410.102	WATER TRANSFERS	500,000.00	40,342.43	500,000.00	100.00	0.00		0.00
4-410.103	WASTEWATER TRANSFERS	30,000.00	2,500.00	30,000.00	100.00	0.00		0.00
4-410.104	SOLID WASTE TRANSFERS	0.00	0.00	0.00	0.00	0.00		0.00
4-410,105	SPECIAL REVENUE TRANSFERS	0.00	0.00	0.00	0.00	0.00		0.00
	GEDC ADMINISTRATIVE SVCS	0.00	( 18,260.24)	0.00	0.00	0.00		0.00
	TRANSFER FROM RESTRICTED FUND	0.00	0.00	0.00	0.00			0.00
	HOTEL/MOTEL ADMIN. TRANSFER	0.00	0.00	655.66	0.00	0.00	-	0.00
	ADMINISTRATIVE COST TRANSFER	334,000.00	31,625.00	348,571.00	104.36	0.00	1	655,66)
	_	331,000,00	31,023.00	340,371.00	104.36	0.00	- (	14,571.00)
TOTAL 410-	TRANSFERS	2,436,066.00	185,479.33	2,451,292.66	100.63	0.00	(	15,226.66)
	=:	=========	=======================================		=====	~~========	===	
*** TOTAL	REVENUES ***	0 012 000 00	5251 6261					
TOTAL	1.77	8,813,009.00	535,636.51	8,493,494.28	96.37	0.00		319,514.72
	==		2	=======================================	*****		222	=========

PAGE: 1

C I T Y O F G O N Z A L E S REVENUE REPORT AS OF: SEPTEMBER 30TH, 2020

203-JB WELLS PARK FUND

DEFARTINGA	1 REVERVES	ANNUAL BUDGET	CURRENT PERIOD	Y-T-Đ ACTUAL	% OF BUDGET	Y-T-D ENCUMB.		BUDGET BALANCE
404-PARKS	FEES REVENUE							
4-404.400	JBW ADVERTISEMENT	7,000.00	0.00	5 150 00				
4-404.406	JBW SHOWBARN RENTAL	8,000.00	1,300.00	5,150.00	73.57	0.00		1,850.00
4-404,408	JBW CONCESSION	9,600.00	1,600.00	4,100.00	51.25	0.00		3,900.00
4-404.409	JBW ARENA FEES	84,000.00	6,420.00	7,200.00	75.00	0.00		2,400.00
4-404.410	JBW HORSE STALL RENTAL	120,000.00	10,270.00	54,712.50	65.13	0.00		29,287.50
4-404.411	JBW RV SITE RENTAL	80,000.00	11.640.00	87,070.00	72.56	0.00		32,930.00
4-404.417	JBW PAVILION	0.00	0.00	102,515.00	128.14	0.00	(	22,515.00)
4-404.418	JBW EXPO RENTAL FEES/REVENUES	85,000.00	9,050.00	0.00	0.00	0.00		0.00
4-404.419	JBW TYRA REVENUE	9,320.00	0.00	44,700.00	52.59	0.00		40,300.00
4-404.420	JBW TYRA STALL & RV RENTAL	59.000.00	0.00	0.00	0.00	0.00		9,320.00
4-404.422	JBW TYRA CONCESSION	0.00	0.00	29,435.10	49.89	0.00		29,564.90
4-404.423	JBW WOODSHAVING	65,000.00	7,280.00	0.00	0.00	0.00		0.00
4-404.424	JBW HAY SALES	0.00	0.00	49,035.00	75.44	0.00		15,965.00
4-404.425	JBW YRA REVENUE	0.00		0.00	0.00	0.00		0.00
4-404.426	JBW YRA GATE PASS & OTHER REV	0.00	0.00	0.00	0.00	0.00		0.00
4-404.439	JBW TX JR HIGH RODEO REVENUE	115,223.00	0.00	0.00	0.00	0.00		0.00
4-404.440	JBW OTHER RODEO REVENUES	0.00	0.00	31,615.00	27.44	0.00		83,608.00
4-404.441	JBW MISCELLANOUS REVENUE	0.00	0,00	0.00	0.00	0.00		0.00
4-404.442	JBW SOUVENIR SALES		0.00	1,732.80	0.00	0.00	(	1,732.80)
4-404.654	JBW FEMA GRANT REVENUES	1,000.00	0.00	0.00	0.00	0.00		1,000.00
4-404.920	JBW SALE OF ASSETS	0.00	0.00	0.00	0.00	0.00		0.00
. 101.520	——————————————————————————————————————	0.00	0.00	0.00	0.00	0.00		0.00
TOTAL 404	-PARKS FEES REVENUE	643,143.00	47,560.00	417,265,40	64.88	0.00		225,877,60
	==	========	=======================================	=========	=====	=======================================	262	
406-MISCEL	LANEOUS REVENUE							
4-406.604	JBW INSURANCE REIMBURSEMENT	0.00	0.00	0.00	0.00	0.00		0.00
4-406,640	JBW OIL AND GAS LEASE REVENUE	7,968.00	0.00	0.00	0.00	0.00		0.00
	_	MENER.				0.00		7,968.00
TOTAL 406	-MISCELLANEOUS REVENUE	7,968.00	0.00	0.00	0.00	0.00		
			==========	0,00	0.00	0.00	===	7,968.00
*** TOTAL	REVENUES ***	651,111.00	47,560.00	417 765 40	64/00			
		051,111,00	47,360.00	417,265.40	64.09	0.00		233,845.60

OF-2020 09:08 AM CITY OF GON ZALES PAGE: 1

210-ELECTRIC FUND

DEPARTMEN	T REVENUES						
		ANNUAL BUDGET	CURRENT PERIOD	Y-T-D ACTUAL	% OF BUDGET	Y-T-D ENCUMB.	BUDGET BALANCE
400-DSF G	OVERNMENT ACT.						
4-400.960	TRANSFER IN FROM DEBT SERVI	CE 0.00	0.00	0.00	0.00	0.00	0.00
			-0.5	0.00	0.00	0.00	0.00
				**			
momer 40	)						
TOTAL 40	0-DSF GOVERNMENT ACT.	0.00	0.00	0.00	0.00	0.00	0.00
			=======================================	######################################	=====	=======================================	=======================================
310 07500							
4~710.151	RIC DEPARTMENT	. 40.4.20					
4-710.151		10,500,000.00	885,563,43	9,381,648.84	89.35	0.00	1,118,351.16
	MATERIAL SALES	102,000.00	9,644.97	71,111.59	69.72	0.00	30,888.41
4-710.153	SECURITY LIGHT RENTAL	25,000.00	998.40	26,510.98	106.04	0.00	( 1,510.98)
	UTILITY POLE RENTAL	68,000.00	5,546.67	66,791.58	98.22	0.00	1,208.42
4-710.157	CHARGED OFF ACCOUNTS (PAID)	95,000.00	0.00	69,843.18	73.52	0,00	25,156.82
	MISCELLANOUS SALES	0.00	0.00	0.00	0.00	0.00	0.00
4-710.160	THEFT OF SVCS REVENUE	0.00	0.00	0.00	0.00	0.00	0.00
	MISCELLANEOUS INCOME	0.00	0.00	0.00	0.00	0.00	0.00
4-710.170	SERVICE CALLS	5,100.00	0.00	64.17	1.26	0.00	5,035.83
4-710.171		0.00	0,00	0.00	0.00	0.00	0,00
4-710.172	SAME DAY CONNECTS	1,500.00	250.00	1,500.00	100.00	0.00	0.00
4-710.173		750,00	100,00	700.00	93.33	0.00	50,00
4-710.174		7,500.00	585.00	6,578.00	87.71	0.00	922.00
4-710.175	SAME DAY METER INSTALL	38,000,00	3,450,00	33,600.00	88.42	0.00	4,400.00
	ADDITIONAL METER REVIEW	0.00	0.00	0.00	0.00	0.00	0.00
4-710-250	INSURANCE REIMBURSEMENT	0.00	0.00	0.00	0.00	0.00	0.00
4-710.251	INTEREST INCOME	0.00	0.00	0.00	0.00	0.00	0.00
4-710.252	I&S BOND INTEREST	72,000.00	2,370.08	37,757.35	52.44	0.00	34,242.65
4-710.253	I&S RESERVE INTEREST	0.00	0.00	0.00	0.00	0.00	0.00
4-710-451	LCRA PROGRAM REFUNDS	0.00	0.00	0.00	0.00	0.00	0.00
4-710.562	MISCELLANEOUS TRANSFERS	0.00	0.00	0.00	0.00	0.00	0.00
4-710.602	SALE OF RIGHT AWAY	0,00	0.00	0.00	0.00	0.00	0.00
4-710.603	DONATION - AEP	0.00	0.00	0.00	0.00	0.00	0.00
4-710,630	PAYROLL HANDLING FEES	0.00	1,500.00	1,500.00	0.00	0.00	( 1,500.00)
4-710.631	REIMBURSEMENT OF COSTS	0.00	0.00	0.00	0.00	0.00	0.00
4-710,802	GAIN/LOSS ON INVESTMENTS	0.00	0.00	518.72	0.00	0.00	( 518,72)
4-710.912	FEMA GRANT REVENUE	0.00	0.00	0.00	0.00	0.00	0.00
4-710.920	SALE OF ASSETS	25,000.00	0.00	1,690.71	0.00	0.00	( 1,690,71)
			0.00	0.00	0.00	0.00	25,000.00
TOTAL 710	-ELECTRIC DEPARTMENT	10,939,850.00	910,008.55	9,699,815.12	88.66	0.00	1,240,034.88
		=======================================	=3========	*=====	=====	===========	==============

CITY OF GONZALES PAGE: 2

REVENUE REPORT
AS OF: SEPTEMBER 30TH, 2020

210-ELECTRIC FUND

	ANNUAL BUDGET	CURRENT PERIOD	Y-T-D ACTUAL	% OF BUDGET	Y-T-D ENCUMB.		BUDGET BALANCE
							**
750-REVENUE COLLECTION							
4-750,551 SALES TAX DISCOUNT	1,130.00	103.97	1,010.32	89.41	0.00		119.68
4-750.552 HOT CHECK FEES	1,500.00	75.00	1,225.00	81.67	0.00		275.00
4-750.553 TRANSFER FEES	60,00	0.00	90.00	150.00	0.00	1	30.00)
4~750.554 RECONNECT FEES	25,000.00	2,500.00	20,575.00	82.30	0.00	,	4,425.00
4-750,555 REPRODUCTION FEES	360,00	0.00	125.55		0.00		234.45
4-750.600 CONFIDENTIALITY FEES	0.00	0.00	0.00	0.00	0.00		0.00
4-750,911 REVENUE COLLECTIONS TRANSFE	R 193,677.00	4,444.00	225,483.00	116.42	0.00	-1	31,806,00)
4-750.950 TRANSFER FROM WATER FUND	0.00	0.00	0.00	0.00	0.00		0.00
		1-					
TOTAL 750-REVENUE COLLECTION	221,727.00	7,122.97	248,508.87	112.00	2.00		
The same of the sa	=======================================	7,122.97	240,300.07	1,515	0.00	-(	26,781.87)
				******	=======================================	===	
809-HYDRO PLANT CONST.							
4-809,100 HYDRO CERTIFICATION OF OBLI	GA 0.00	0,00	0.00	0.00	0.00		0.00
4-809.101 TRANSFERS FROM GENERAL FUND	0.00	0.00	0.00	0.00	0.00		0.00
4-809.102 INTEREST INCOME	100.00	0.00	85,84	85.84	0.00		14.16
4-809-950 TRANSFER FROM DSF PROPRIETA	RY 0.00	0.00	0.00	0.00	0.00		0.00
						-	
TOTAL COO MICE CALLED							
TOTAL 809-HYDRO PLANT CONST.	100.00	0.00	85.84	85,84	0.00		14.16
		**********	===========			===	
*** TOTAL REVENUES ***	11,161,677.00	917,131.52	9,948,409.83	89.13	0.00	1	,213,267.17
	=======================================	=======================================	===========	======	=========		,213,207,17

CITY OF GONZALES PAGE: 1

REVENUE REPORT
AS OF: SEPTEMBER 30TH, 2020

220-WATER FUND

DEPARTMENT	revenues	ANNUAL	CURRENT	Y-T-D	% OF	Y-T-D		BUDGET
		BUDGET	PERIOD	ACTUAL	BUDGET	ENCUMB.		BALANCE
300-CAPITA	AL PROJECTS-BUS							
4-300.800	TRANSFER FROM CAPITAL PROJ.	0.00	0.00	0.00	0.00	0.00		0.00
							_	<u>-</u>
TOTAL 300	-CAPITAL PROJECTS-BUS	0.00	0.00	0.00	0.00	2.00		
				0.00	=====	0.00	===	0.00
	PRODUCTION DEPT							
4-720,151	SALES	2,065,000.00	203,508,14	2,000,693.87	96.89	0,00		64,306.13
4-720.152		20,000.00	2,153.99	16,094.75	80.47	0.00		3,905.25
	MATERIAL SALES	0.00	72,00	584.00	0.00	0,00	1	584.00)
	WATER MISCELLANEOUS	100.00	0.00	24.00	24.00	0.00		76.00
	CHARGED OFF ACCOUNTS (PAID)	0.00	0,00	0.00	0.00	0.00		0.00
	BULK WATER SALES	26,500.00	4,059.60	27,558.48	103.99	0.00	(	1,058.48)
	GONZALES COUNTY WATER SALES	28,000.00	1,261,84	15,735.64	56.20	0.00		12,264.36
	MISCELLANEOUS INCOME	0.00	0.00	371.25	0.00	0.00	(	371.25)
	INSURANCE REIMBURSEMENT	0.00	0.00	0.00	0.00	0.00		0.00
	INTEREST INCOME	13,000.00	411.31	7,150.07	55.00	0.00		5,849.93
	14S BOND INTEREST	0.00	0.00	0.00	0.00	0.00		0.00
4-720.253	I&S RESERVE INTEREST	0.00	0.00	0.00	0.00	0.00		0.00
	TAP FEES MISCELLANEOUS TRANSFERS	14,000.00	1,750.00	11,250.00	80.36	0.00		2,750.00
	RESTITUTION PAYMENT	0.00	0.00	0.00	0.00	0.00		0.00
	PAYROLL HANDLING FEES	0.00	0,00	0,00	0.00	0.00		0.00
	G.E.D.C. PROJECT REIMBURSME	0.00	0.00	0.00	0.00	0.00		0.00
	GAIN/LOSS ON INVESTMENTS	727	0.00	0.00	0.00	0.00		0.00
	GRANT REVENUE	0,00	0.00	0.00	0.00	0.00		0.00
	SALE OF ASSETS	0.00	0.00	0.00	0.00	0.00		0.00
	TRANSFERS FROM GENERAL FUND	0.00	0.00	0.00	0.00	0.00		0.00
4 7201931	TRANSFERS FROM GENERAL FUND	0.00	0.00	0.00	0.00	0.00		0.00
							_	
TOTAL 720	-WATER PRODUCTION DEPT	2,166,600.00	213,216.88	2,079,462.06	95.98	0.00		87,137.94
		=========	==========		=====	===========	===	=========
*** ""	DEVENUES ***	0110010000						
TOTAL	REVENUES ***	2,166,600.00	213,216.88	2,079,462.06	95.98	0.00		87,137.94
		=======================================			=====		===	========

PAGE: 1

230-WASTEWATER FUND

		ANNUAL BUDGET	CURRENT PERIOD	Y-T-D ACTUAL	% OF BUDGET	Y-T-D ENCUMB.		BUDGET BALANCE
730-WASTEW	VATER COLLECTION							
4-730.151		1,380,000.00	94,233.11	1,167,286.83	84.59	0.00		210 212 17
4-730.152	PENALTIES	12,000.00	917.58	8,545.95	71.22	0.00		212,713.17
4-730.153	MATERIAL SALES	23,000.00	1,517.00	23,303.00	101.32	0.00	,	3,454.05
4-730.156	WASTEWATER MISCELLANEOUS	0.00	0.00	0.00	0.00	0.00		303.00)
4-730.157	CHARGED OFF ACCOUNTS (PAID		0.00	0.00	0.00	0.00		0.00
4-730.164	MISCELLANEOUS INCOME	0.00	0.00	215.53	0.00	0.00		0.00
4-730.250	INSURANCE REIMBURSEMENT	0.00	0.00	0.00	0.00	0.00	Ĺ	215.53)
4-730.251	INTEREST INCOME	24,000.00	1,756.30	14,115,23	58.81	0.00		0.00
4-730.252	I&S BOND INTEREST	0.00	0.00	0.00	0.00	0.00		9,884.77
4-730,253	I&S RESERVE INTEREST	0.00	0.00	0.00	0.00	0.00		0.00
4-730.351	TAP FEES	15,000.00	1,500.00	27,000.00	180,00	0.00	,	0,00
4-730,562	MISCELLANEOUS TRANSFERS	0.00	0.00	0.00	0.00	0.00	Į.	12,000.00)
4-730.630	PAYROLL HANDLING FEES	0.00	0.00	0.00	0.00	0.00		0.00
4-730.651	G.E.D.C. PROJECT REIMBURSM		0.00	0.00	0.00	0.00		0.00
4-730.802	GAIN/LOSS ON INVESTMENTS	0.00	0.00	0.00	0.00	0.00		0.00
4-730,912	GRANT REVENUE	0.00	0.00	0.00	0.00	0.00		0.00
4-730.914	WASTEWATER GRANT INCOME	0.00	0.00	0.00	0.00	0.00		0.00
4-730.920	SALE OF ASSETS	0.00	0.00	0.00	0.00	0.00		0.00
					0.00			0.00
TOTAL 730	-WASTEWATER COLLECTION	1,454,000.00	99, 923, 99	1,240,466.54	85.31	0.00	==:	213,533.46
731-W/W CD 4-731-110	BG PROJECT CDBG-GRANT REVENUE	106,978,60	0.00	0.00	0.00	0.00		106,978.60
TOTAL 731	-W/W CDBG PROJECT	106,978.60	0.00	0.00	0.00	0,00	E==	106,978.60
*** TOTAL	REVENUES ***	1,560,978.60	99,923.99	1,240,466.54	79.47	0,00		320,512.06

PAGE: 1

240-SOLID WASTE FUND

		ANNUAL BUDGET	CURRENT	Y-T-D ACTUAL	% OF BUDGET	Y-T-D ENCUMB.	BUDGET
740-SOLID	WASTE DEPARTMEN						
4-740.151	SALES	880,000.00	62,863,42	813 003 75			
4-740.152	PENALTIES	15,000.00	1,077.97	817,807.75	92.93	0.00	62,192.25
4-740.153	MATERIAL SALES	0.00	0.00	10,658.93	71.06	0.00	4,341.07
4-740.156	BFI (BILLING FEE)	0.00		0.00	0.00	0.00	0.00
4-740.157	CHARGED OFF ACCOUNTS (PAID)		0.00	0.00	0.00	0.00	0.00
4-740.158	BULK SOLID WASTE SALES	11,500.00	- 7.7	0.00	0.00	0.00	0.00
4-740.164		0.00	700.00	9,825.00	85.43	0.00	1,675.00
4-740.250	INSURANCE REIMBURSEMENT	0.00	0.00	0.00	0.00	0.00	0.00
4-740.251	INTEREST INCOME	2,000.00	0.00	0,00	0.00	0.00	0.00
4-740.551	SALES TAX DISCOUNT	1.5	59.37	853.92	42.70	0.00	1,146.08
4-740.562	MISCELLANEOUS TRANSFERS	350.00	25.24	330,35	94.39	0.00	19.65
4-740.630	PAYROLL HANDLING FEES	0.00	0.00	0.00	0.00	0.00	0.00
4-740.802	GAIN/LOSS ON INVESTMENTS	0.00	0.00	0.00	0.00	0.00	0.00
4-740.802	GRANT REVENUE	0.00	0.00	0.00	0.00	0.00	0.00
4-740.912		0.00	0,00	0.00	0.00	0.00	0.00
4-740.913	HHW SPONORSHIP FUNDS	0.00	0.00	0.00	0.00	0.00	0.00
4-740.914	HHW COLLECTION REVENUES	0.00	0.00	0.00	0.00	0.00	0,00
4-740.913	FEMA GRANT REVENUE	0.00	0.00	0.00	0.00	0.00	0.00
4-740.920	SALE OF ASSETS	0.00	0.00	0.00	0.00	0.00	0.00
ΤΩΤΑΙ. 740	-SOLID WASTE DEPARTMEN	000 850 00	54 705 00				
101112 140	JOBID WASTE DEFARINEN	908,850.00	64,726.00	839,475.95	92.37	0.00	69,374.05
					=====		=======================================
*** TOTAL	REVENUES ***	908,850.00	64.726.00	839.475.95	92.37	0.00	69,374.05
		=======================================		**********	======	=======================================	05,374.03

C I T Y O F G O N Z A L E S REVENUE REPORT AS OF: SEPTEMBER 30TH, 2020

PAGE: 1

250-DSF PROPRIETARY

DED 5 DES 4011	
DEPARTMENT	REVENUES

	ANNUAL BUDGET	CURRENT PERIOD	Y-T-D ACTUAL	% OF BUDGET	Y-T-D ENCUMB.	BUDGET BALANCE
808-DSF PROPRIETARY 4-808.251 INTEREST INCOME	0.00	0.00	0.00	0,00	0.00	0.00
4-808.950 TRANSFER FROM ELECTRIC FUND	0.00	0,00	0.00	0.00	0.00	0.00
TOTAL 808-DSF PROPRIETARY	0,00	0,00	0.00	0.00	0.00	0.00
*** TOTAL REVENUES ***	0,00	0.00	0.00	0.00	0.00	0.00

CITY OF GONZALES
REVENUE REPORT
AS OF: SEPTEMBER 30TH, 2020

OF GONZALES PAGE: 1

300-CAPITAL PROJECTS-BUSINESS

DEPARTMENT	REVENUES
------------	----------

BUDGET
0.00
73,833.28
0.00
0.00
0.00
73,833,28
75,035,28
73,833,28

CITY OF GONZALES

REVENUE REPORT

AS OF: SEPTEMBER 30TH, 2020

-09-2020 09:08 AM CITY OF GONZALES PAGE: 1

400-DSF GOVERNMENT ACTIVITIES
DEPARTMENT REVENUES

	ANNUAL BUDGET	CURRENT PERIOD	Y-T-D ACTUAL	% OF BUDGET	Y-T-Đ ENCUMB.	BUDGET BALANCE
400-DSF GOVERNMENT ACT. 4-400.101 I & S PROPERTY TAX REVENUE 4-400.251 INTEREST INCOME 4-400.947 TRANSFER FROM WASTEWATER FUND 4-400.948 TRANSFER FROM WATER FUND 4-400.949 TRANSFER FROM ELECTRIC FUND 4-400.950 TRANSFER FROM HOTEL/MOTEL 4-400.951 TRANSFER FROM GEDC 4-400.960 TRANSFER OUT TO ELECTRIC FUND	34,567.00 173,575.00 114,675.00 114,675.00	3,873,63 76,11 0.00 0.00 0.00 0.00 0.00 0.00	620,310,17 3,868.45 34,568.00 34,567.00 173,575.00 114,675.00 0.00	107.92 595.15 100.00 100.00 100.00 100.00 100.00	0.00 0.00 0.00 0.00 0.00 0.00 0.00	( 45,510.17) ( 3,218.45) 0.00 0.00 0.00 0.00 0.00
TOTAL 400-DSF GOVERNMENT ACT.  TOTAL REVENUES ***	1,047,510.00	3,949.74	1,096,238.62	104.65	0.00	( 48,728,62)

-U9-2020 U9:08 AM CITY OF GONZALES PAGE: 1

DEPARTMENT REVENUES

500-RESTRICTED USE FUNDS

DEPARTMENT REVENUES	ANNUAL BUDGET	CURRENT PERIOD	Y-T-D ACTUAL	% OF BUDGET	Y-T-D ENCUMB.		BUDGET BALANCE
410-TRANSFERS							
4-410.107 TRANSFER FROM GEDC-EXPO	0.00	0.00	0.00	0.00	0.00		0,,00
TOTAL 410-TRANSFERS	0.00	0.00	0.00	0.00	0.00		0.00
810-JB WELLS EXPO CENTER							
4-810.100 TRANSFERS FROM GENERAL FUND	0.00	0.00	0.00	0.00	0.00		0.00
4-810.101 INTEREST INCOME	0.00	0.00	0.00	0.00	0.00		0.00
4-810.110 TEXAS CAPITAL GRANT FUNDS	0.00	0.00	0.00	0,00	0.00		0.00
TOTAL 810-JB WELLS EXPO CENTER	0.00	0.00	0.00	0.00	0.00		0.00
	===##=======	======================================	=======================================	*=====			========
811-HOTEL/MOTEL	242						
4-811.109 HOTEL OCCUPANCY TAX 4-811.110 REIMBURSEMENT OF LEGAL FEES	342,000.00	79,383,14	406,579.54	118.88	0.00	(	64,579.54)
4-811.658 MERCHANDISE SALES	0.00	6,000.00	36,898.07	0.00	0.00	(	36,898.07)
4-811,801 INTEREST INCOME	18,000.00	388.88	0.00 9.290.53	0.00	0,00		0.00
			9,290.33	51.61	0.00		8,709.47
TOTAL 811-HOTEL/MOTEL	360,000.00	85,772.02	452,768.14	125.77	0.00	(	92,768.14)
	**=========	=======================================	*=#8#======			==-	
812-MEMORIAL MUSEUM							
4-812.100 TRANSFERS FROM GENERAL FUND 4-812.658 FUNDRAISING RECEIPTS	0.00	0.00	0.00	0.00	0.00		0,00
4-812.658 FUNDRAISING RECEIPTS 4-812.801 INTEREST INCOME	7,000.00	325.00	5,800.00	82.86	0.00		1,200.00
4-812.901 GRANTS	440.00 5,000.00	16.06	268.80	61.09	0.00		171,20
4 512.501 GRANIS	5,000.00	0.00	20,000.00	400.00	0.00		15,000.00)
TOTAL 812-MEMORIAL MUSEUM	12,440.00	341,06	26,068.80	209.56	0.00	(	13,628.80)
	=======================================	=========	=======================================			===:	==========

PAGE: 2

CITY OF GONZALES REVENUE REPORT

AS OF: SEPTEMBER 30TH, 2020

	ANNUAL BUDGET	CURRENT PERIOD	Y-T-D ACTUAL	% OF BUDGET	Y-T-D ENCUMB.	BUDGET BALANCE
813-FORFEITURES						
4-813,100 TRANSFERS FROM GENERAL FUND	0.00	0.00	0.00	0.00	0.00	
4-813.101 INTEREST INCOME	650,00	0.00	296.88	0.00 45.67	0.00	0.00
4-813.508 FORFEITURE INCOME-STATE	2,000.00	0.00	0.00	0.00	0.00	353.12
4-813.509 FORFEITURE INCOME-FEDERAL	8,000.00	0.00	1,807.36	22.59	0.00	2,000.00 6,192,64
4-813.510 MONEY FROM PETTY CASH BOX	0.00	0.00	2.12	0.00	0.00	( 2.12)
						2112/
TOTAL 813-FORFEITURES	10,650.00	0.00	2,106.36	19.78	0.00	8,543.64
			*======================================		=======================================	==========
0.14						
814-MUNICIPAL COURT						
4-814.100 TRANSFERS FROM GENERAL FUND 4-814.501 MUNICIPAL COURT INTEREST	5,000.00	114.59	2,026.24	40.52	0.00	2,973.76
4-814.501 MUNICIPAL COURT INTEREST	1,600.00	25.78	614.45	38.40	0.00	985.55
TOTAL 814-MUNICIPAL COURT	6,600.00	140.37	2,640.69	40.05		
		=======================================	2,040.69	40.01	0.00	3,959.31
815-ROBERT L BROTHERS						
4-815.100 TRANSFERS FROM GENERAL FUND	0.00	0.00	0.00	0.00	0.00	0.00
4-815,101 INTEREST INCOME	2,800.00	48.99	1,276,71	45.60	0.00	1,523.29
4-815,102 RLB DONATIONS	0.00	0.00	0.00	0.00	0.00	0.00
4-815,103 RENTAL INCOME	90,945.00	0.00	7,578.75	8.33	0.00	83,366,25
4-815.104 SHELVING DONATIONS	0.00	0.00	0.00	0.00	0.00	0.00
4-815.105 TINSLEY DONATIONS	0.00	0.00	1,000.00	0.00	0.00	( 1,000.00)
TOTAL 815-ROBERT L BROTHERS	93,745.00	48.99	9,855.46	10.51	0.00	83.889.54
			==4========		4======	03,009.34
*** TOTAL REVENUES ***	483,435.00	86,302.44	493,439.45	102.07	0.00	( 10,004,45)
	==========	=======================================	=======================================	******	##======	==========

DEPARTMENT REVENUES

C I T Y O F G O N Z A L E S REVENUE REPORT AS OF: SEPTEMBER 30TH, 2020

CITY OF GONZALES PAGE: 1

575-CAPITAL PROJECTS-GOV.

	ANNUAL BUDGET	CURRENT PERIOD	Y-T-Ð ACTUAL	% OF BUDGET	Y-T-D ENCUMB.	BUDGET BALANCE
575-CAPITAL PROJECTS-GOV 4-575.198 BOND PREMIUM -2019 COO						
2013 000	0.00	0.00	0.00	0.00	0.00	0.00
2017 000	0.00	0.00	0.00	0.00	0.00	0,00
	0.00	0.00	0.00	0.00	0.00	0.00
	0.00	0.00	0.00	0.00	0 - 00	0.00
4-575.900 TRANSFER OUT TO W/W FUND	0.00	0.00	0.00	0.00	0.00	0.00
TOTAL 575-CAPITAL PROJECTS-GOV	0.00	0.00	0.00	0.00	0.00	2.22
	==========	=======================================		0.00	0.00	0.00
PSS-1 207-48						
*** TOTAL REVENUES ***	0,00	0.00	0.00	0.00	0.00	0.00
	=======================================	=======================================	=======================================		=======================================	==========

-U9-2020 U9:08 AM CITY OF GONZALES PAGE: 1

700-GONZALES ECONOMIC DEV

	·	ANNUAL BUDGET	CURRENT PERIOD	Y-T-D ACTUAL	% OF BUDGET	Y-T-D ENCUMB.		BUDGET BALANCE
700-ECONOM 4-700.120 4-700.130 4-700.141 4-700.150 4-700.160 4-700.601 4-700.604 4-700.605 4-700.800 4-700.801 4-700.930	REIMBURSABLE REVENUE-EXPO HALF CENT SALES TAX - 4B RENTAL LEASE INCOME 380 AMOUNT TO ACTION PROPERT HAY LEASE INCOME DONATIONS GENERAL MISCELLANOUS INSURANCE REIMBURSEMENT GRANT REIMBURSEMENT REAL PROPERTY SALES INTEREST INCOME	0.00 0.00 0.00 0.00 0.00 0.00 0.00	0.00 66,314.24 2,500.00 0.00 0.00 0.00 0.00 0.00 5,903.00 0.00 2,741.35	0.00 903,080.19 12,512,46 0.00 0.00 0.00 0.00 0.00 26,983.00 0.00 53,257.72	0.00 97.63 69.51 0.00 0.00 0.00 0.00 0.00 0.00 0.00	0.00 0.00 0.00 0.00 0.00 0.00 0.00 0.0	(	0.00 21,919.81 5,487.54 0.00 0.00 0.00 0.00 0.00 26,983.00) 0.00 36,742.28
TOTAL 700	REVENUES ***	1,033,000.00	77,458.59	995,833,37	96.40	0.00	===	37,166.63